Solano County

675 Texas Street Fairfield, California 94533 www.solanocounty.com



Agenda - Final

Thursday, January 21, 2016 7:00 PM

Board of Supervisors Chambers

Planning Commission

Any person wishing to address any item listed on the Agenda may do so by submitting a Speaker Card to the Clerk before the Commission considers the specific item. Cards are available at the entrance to the meeting chambers. Please limit your comments to five (5) minutes. For items not listed on the Agenda, please see "Items From the Public".

All actions of the Solano County Planning Commission can be appealed to the Board of Supervisors in writing within 10 days of the decision to be appealed. The fee for appeal is \$150.

Any person wishing to review the application(s) and accompanying information may do so at the Solano County Department of Resource Management, Planning Division, 675 Texas Street, Suite 5500, Fairfield, CA. Non-confidential materials related to an item on this Agenda submitted to the Commission after distribution of the agenda packet are available for public inspection during normal business hours and on our website at www.solanocounty.com under Departments, Resource Management, Boards and Commissions.

The County of Solano does not discriminate against persons with disabilities and is an accessible facility. If you wish to attend this meeting and you will require assistance in order to participate, please contact Kristine Letterman, Department of Resource Management at (707) 784-6765 at least 24 hours in advance of the event to make reasonable arrangements to ensure accessibility to this meeting.

AGENDA

CALL TO ORDER

SALUTE TO THE FLAG

ROLL CALL

APPROVAL OF AGENDA

APPROVAL OF THE MINUTES

PC 16-002 Minutes of December 3, 2015

Attachments: minutes

ITEMS FROM THE PUBLIC:

This is your opportunity to address the Commission on a matter not heard on the Agenda, but it must be within the subject matter jurisdiction of the Commission. Please submit a Speaker Card before the first speaker is called and limit your comments to five

minutes. Items from the public will be taken under consideration without discussion by the Commission and may be referred to staff.

REGULAR CALENDAR

1 <u>PC 16-001</u>

Public hearing and adopt a resolution approving Minor Revision No. 2 to Use Permit and Marsh Development Permit (U-90-29/MD-90-05 MR 2) allowing Solano Land Trust to conduct habitat restoration and special events at Rush Ranch; and adopt a Mitigated Negative Declaration and Mitigation Monitoring Plan for the project. The property is located at 3521 Grizzly Island Road, Suisun City, CA 94585 (Project Planner: Nedzlene Ferrario)

Attachments: Exhibit A - Draft ISMND Part 1

Exhibit A - Draft ISMND Part 2
Exhibit A - Draft ISMND Part 3
Exhibit A - Draft ISMND Part 4

Appendix D to Exhibit A Wildlife Hazard Assessment FINAL

Exhibit B - Mitigation Monitoring Reporting Plan

Exhibit C - Comment Letters and Responses Part 1

Exhibit C - Comment Letters and Responses Part 2

Exhibit C - Comment Letters and Responses Part 3

Exhibit D - Resolution

Exhibit E - Location Map

ANNOUNCEMENTS AND REPORTS

ADJOURN

To the Planning Commission meeting of February 4, 2016 at 7:00 P.M., Board Chambers, 675 Texas Street, Fairfield, CA



Solano County

675 Texas Street Fairfield, California 94533 www.solanocounty.com

Agenda Submittal

Agenda #: Status: PC Minutes

Type: PC-Document Department: Planning Commission

File #: PC 16-002 Contact:
Agenda date: 1/21/2016 Final action:

Title: Minutes of December 3, 2015

Governing body:

District:

Attachments: minutes

Date Ver. Action By Action Result

MINUTES OF THE SOLANO COUNTY PLANNING COMMISSION

Meeting of December 3, 2015

The regular meeting of the Solano County Planning Commission was held in the Solano County Administration Center, Board of Supervisors' Chambers (1st floor), 675 Texas Street, Fairfield, California.

<u>PRESENT</u>: Commissioners Cayler, Walker, Hollingsworth,

Castellblanch, and Chairperson Rhoads-Poston

EXCUSED: None

STAFF PRESENT: Mike Yankovich, Planning Program Manager; Jim

Laughlin, Deputy County Counsel; and Kristine

Letterman, Planning Commission Clerk

Chairperson Rhoads-Poston called the meeting to order at 7:00 p.m. with a salute to the flag. Roll call was taken and a quorum was present.

Approval of the Agenda

The Agenda was approved with no additions or deletions.

Item Nos. 1, 2 & 3

The minutes of the regular meetings of September 17, November 5, and November 19, 2015 were approved as prepared.

Items from the Public:

There was no one from the public wishing to speak.

Regular Calendar

Item 4.

PUBLIC HEARING to consider Minor Revision No. 2 to Use Permit No. U-90-29 and Marsh Development Permit No. MD-90-05 of **Solano Land Trust** to allow habitat restoration, facility improvements and site utilization for Rush Ranch located at 3521 Grizzly Island Road, Suisun City, in an "A-SM-160" Suisun Marsh Agricultural and "MP" Marsh Protection Zoning District, APN's: 0046-140-040, 050, 060, 070; 0046-150-010, 030; 0046-160-080. The Planning Commission will also be considering adoption of a Mitigated Negative Declaration of Environmental Impact as recommended by the Solano County Department of Resource Management. (Project Planner: Nedzlene Ferrario)

This item was continued to the regular meeting of January 21, 2016. Mr. Yankovich noted that the Negative Declaration of Environmental Impact prepared for this project was being recirculated for public review. The document includes additional biological content.

Item 5.

PUBLIC HEARING to consider Use Permit Application No. U-15-04 of **SolAgra Corporation** to operate an agricultural research facility regarding the feasibility of growing crops beneath solar arrays in the "A-80" Exclusive Agricultural Zoning District. The project is located on Ryer Island at 4338 State Highway 84, APN: 0042-240-120 The Planning Commission will also be considering adoption of a Negative Declaration of Environmental Impact as recommended by the Solano County Department of Resource Management. (Project Planner: Nedzlene Ferrario)

Nedzlene Ferrario gave the commission a brief overview of the staff report. The property is located at the south side of Highway 220, approximately 350 feet east of Highway 84, on Ryer Island. On the west end of the property is a pear orchard. The project site is flat, without trees and bare. Elkhorn Slough is located 1.27 miles east of the subject parcel. Marshes, wetlands, vernal pools or riparian vegetation do not exist on the project site. SolAgra proposes to conduct agricultural research regarding the feasibility and economic viability of growing crops under solar arrays on Ryer Island. The electrical power production will be utilized on adjacent property by Reclamation District 501. A Negative Declaration was prepared for the project and circulated. Public comment period closed November 24, 2015. No potentially significant adverse environmental impacts were identified. Staff recommended approval of the project.

The applicant, Barry Sgarella, provided a detailed presentation explaining the method that would be used for farming and which crops would be grown such as hops and alfalfa. He described the dimensions and specifications of the panels and equipment as well as the daily process. He spoke to the test project that was grown at U.C. Davis and its success.

Chairperson Rhoads-Poston opened the public hearing.

Russ Lester, spoke on behalf of the Ag Advisory Committee. He commented that the committee has worked with SolAgra for a number of years on the solar ordinance that was recently adopted by the county, and he voiced his appreciation for the support SolAgra provided in that process. He noted that the Board of Supervisors gave direction that they did not want ag land converted into solar or ag production lost, and so that was a goal to achieve in the ordinance, as well as including the possibility of research. Mr. Lester stated that the committee supports staff's recommendation for approval of the project. He said that while they support this they know it will take time to determine whether it will meet the goals set. He said they strongly support the condition with regard to the requirement of a bond in the event the project does not perform so that the land is returned back to ag production and to its original condition. Mr. Lester said the committee would be interested in being involved with this project as it moves forward to monitor the viability of the program.

Since there were no further speakers, Chairperson Rhoads-Poston closed the public hearing.

Commissioner Hollingsworth commented that recently the county went through the process of updating the Travis Airport Land Use Compatibility Plan. He noted that Colonel Gary Gottschall from Travis AFB was in the audience this evening. Mr. Hollingsworth

asked if Colonel Gottschall could provide Travis' view on the project.

Colonel Gottschall, Deputy Director of Operations at the 60th Operations Group, stated that his group is involved in running the flying operations at Travis to assess these types of matters. Col. Gottschall stated that Mr. Sgarella engaged with the Base when this project was still in the concept stage to try to design in mitigation to flying operations. Col. Gottschall commented that the concern with solar is with glint and glare and he noted that there is a universal standard tool the Federal Aviation Administration uses for assessing these types of projects. He said that they introduced that tool to Mr. Sgarella as a part of the process to make sure that this was not going to be a blinding mirror flashing into the traffic control tower and aircraft maneuvering to land. He noted that they performed this test for both Travis AFB and the Rio Vista Airport. Col. Gottschall announced that they ran the tool with Mr. Sgarella early on and found no problems and also independently ran it again with the latest data provided by SolAgra and at this point they have no concerns about the project in terms of adverse impact on their flying operations.

Commissioner Walker stated that he attended the ag committee meetings and found them fascinating and he learned a lot. He said he is excited to see where we are especially given the ordinance the Board recently adopted and with Travis AFB being on board and knowing that ag land is being protected. He stated that he supported staff's recommendation for approval.

Commissioner Cayler stated that she appreciated Mr. Lester's involvement and hard work with the committee on this issue.

A motion was made by Commissioner Cayler and seconded by Commissioner Hollingsworth to determine that the Negative Declaration pursuant to the California Environmental Quality Act is adequate and complete and approve an agricultural research facility to conduct research regarding the feasibility of growing crops beneath solar arrays in the A-80 zoning district. The motion passed unanimously. (Resolution No. 4633)

ANNOUNCEMENTS and REPORTS

There were no announcements or reports.

Since there was no further business, the meeting was **adjourned**.



Solano County

675 Texas Street Fairfield, California 94533 www.solanocounty.com

Agenda Submittal

Agenda #: 1 Status: PC-Regular

Type: PC-Document Department: Planning Commission

File #: PC 16-001 Contact: Nedzlene Ferrario

Agenda date: 1/21/2016 Final action:

Title: Public hearing and adopt a resolution approving Minor Revision No. 2 to Use Permit and Marsh

Development Permit (U-90-29/MD-90-05 MR 2) allowing Solano Land Trust to conduct habitat restoration and special events at Rush Ranch; and adopt a Mitigated Negative Declaration and Mitigation Monitoring Plan for the project. The property is located at 3521 Grizzly Island Road,

Suisun City, CA 94585 (Project Planner: Nedzlene Ferrario)

Governing body: Planning Commission

District:

Attachments: Exhibit A - Draft ISMND Part 1

Exhibit A - Draft ISMND Part 2
Exhibit A - Draft ISMND Part 3
Exhibit A - Draft ISMND Part 4

Appendix D to Exhibit A Wildlife Hazard Assessment FINAL

Exhibit B - Mitigation Monitoring Reporting Plan
Exhibit C - Comment Letters and Responses Part 1
Exhibit C - Comment Letters and Responses Part 2
Exhibit C - Comment Letters and Responses Part 3

Exhibit D - Resolution
Exhibit E - Location Map

Date Ver. Action By Action Result

Published Notice Required?	Yes _	Χ	_ No _	
Public Hearing Required?	Yes	_X	No	

RECOMMENDATION:

- 1. ADOPT the Mitigated Negative Declaration and Mitigation Monitoring Plan, pursuant to the California Environmental Act.
- 2. ADOPT a resolution approving Minor Revision No.2 to the Use Permit and Marsh Development Permit (U-90-29/MD-90-05) allowing Solano Land Trust to conduct habitat restoration and special events at Rush Ranch; subject to the findings and conditions of approval contained in the attached resolution.

EXECUTIVE SUMMARY:

Solano Land Trust proposes to construct four (4) habitat restoration projects at Rush Ranch; Goat Island Marsh, Suisun Hollow Enhancement, Upper Spring Branch Creek and Lower Spring Branch Creek. In addition, Solano Land Trust proposes to amend the current use permit to operate special events at Rush

File #: PC 16-001, Version: 1

Ranch. Facility improvements related to the habitat restoration and the headquarters are proposed such as trails, boardwalk, signage, parking and drainage improvements. The project is consistent with the Suisun Marsh Local Protection Program and the Solano County General Plan.

ENVIRONMENTAL ANALYSIS:

A Public Draft Mitigated Negative Declaration was prepared and circulated which identified mitigation measures relative to Agricultural Resources, Air Quality, Biological Resources, Cultural Resources, Geology & Soil, Hazards & Hazardous Materials, Hydrology & Water Quality, Recreation, Noise and Public Service. Public comment period closed September 30, 2015. Comment letters from the State Lands Commission, Delta Stewardship Council and Yocha Dehe Tribe were received and incorporated in the environmental document long with mitigation measures. Comment letters and the applicant's responses are attached.

The Delta Stewardship Council was concerned about compliance with the Delta Plan. The draft was revised to incorporate the new sections labeled Project Compliance regarding policies relative to Best Available Science and Adaptive Management Plan, Habitat Restoration, reducing land use conflicts, and invasive species. New mitigation measure BIO-11 was added to address invasive plant species management.

State Lands Commission was concerned that project activities could extend into their jurisdiction and the Yocha Dehe Tribe requested their presence during construction. Mitigation measures have been revised to address the concerns.

The Draft was revised and recirculated for comment. Public comment period closed January 12, 2016. No additional comments were received.

BACKGROUND:

- A. Prior approvals: The original Use Permit and Marsh Development permit were granted in 1991 which allowed the establishment of the marsh oriented recreational land use. In April 2006, the Use Permit & Marsh Development Permit was amended to allow a caretaker's residence and research facility on-site. The property is currently under active Williamson Act contract no. 1221.
- B. Applicant/Owner: Solano Land Trust
- C. General Plan Land Use Designation/Zoning: Agriculture/Marsh with Resource Conservation Overlay/ Suisun Marsh Agriculture District (A-SM-160) & Marsh Preservation (MP)
- D. Existing Use: Rush Ranch Open Space Marsh Recreational Facility
- E. Adjacent Zoning and Uses:

North: State Owned Wildlife Area **South:** State Owned Wildlife Area

East: Private ranch

West: Privately owned waterfowl hunting club

ANALYSIS:

A. Project Description:

Rush Ranch is a 2,070 acre site on the northern margin of Suisun Marsh. It consists of 1,050 acres of brackish tidal wetlands, 940 acres of grassland, seasonal systems, springs, ponds and 80 acres of managed wetland. Rush Ranch is used for habitat conservation, livestock grazing, environmental

education, outdoor recreation, and scientific research.

Currently, Rush Ranch proposes four habitat restoration & enhancement projects, and improvements to the headquarters facilities. The habitat projects are as summarized below:

<u>Habitat Restoration and Enhancement Projects</u>. The proposed project includes four habitat enhancement/ wetland restoration projects intended to restore natural fluvial and tidal processes within the two primary watersheds at Rush Ranch:

- Goat Island Marsh Tidal Restoration Project. The 81 acre project would restore unrestricted tidal
 flows to Goat Island Marsh, currently a diked, muted marsh with broken tide gates. Proposed
 actions include excavating a breach in the levee and constructing a tidal channel, lowering the
 remainder of the perimeter levee, closing the levee portion of the Marsh Trail, expanding marsh
 ponds, and revegetating the levee excavation site and marsh-terrestrial ecotone. A boardwalk
 would be constructed concurrently with the project to provide alternate public access.
- Suisun Hill Hollow Enhancement Project. The 15.3 acre project would restore hydrologic connectivity between upland, fluvial, and estuarine habitats in Suisun Hill Hollow and Goat Island Marsh, enhance seasonal wetland habitats and reconnect ecological processes between the tidal and fluvial system. Proposed actions include installing off-channel stock water facilities and gates for livestock, installing exclusion fences to protect seasonal wetlands, lowering artificial berms and re-grading impoundments sites to restore seasonal wetland complexes, vegetation management actions to encourage native wetland plants and discourage weeds, boardwalks to maintain public access across the site, and working with Solano County to enlarge the culverts under Grizzly Island Road.
- Lower Spring Branch Creek Tidal Marsh and Seasonal Wetland Enhancement Project. The 55.7 acre project would improve hydrologic connectivity between upland, fluvial, and estuarine habitats along the seasonal creek system and facilitate landward tidal marsh migration as sea level rises. Proposed actions include removing the berm and culverts at the distal end of Spring Branch Creek, regrading channels, berms, and ditches within the project site, grading weed patches to create seasonal wetland depressions, restoring native vegetation, realigning trails and installing a boardwalk to maintain public access, installing a livestock crossing area, and designating service roads to provide vehicle access to the South Pasture from Grizzly Island Road.
- Upper Spring Branch Creek Seasonal Wetland Enhancement Project. The 19.9 acre project would include the erection of additional livestock fences to control livestock access, additional water source development for cattle outside the wetlands area, and the maintenance/repair of the existing spillway and pond to provide sufficient water for wetlands, maintain open water and the existing emergent vegetation suitable to support the existing breeding colony of tri-colored blackbirds and future colonization by California Tiger Salamander breeding populations. The Upper Spring Branch project would include only repairs and maintenance activities to existing features without any grading for wetland creation anywhere in the Secondary Marsh Zone.

<u>Special events:</u> In addition to the environmental and educational programs, Rush Ranch facility is available for events. A majority of the events are hosted by the Solano Land Trust or partners; however, the facility is available to the general public for special events such as weddings and picnics. The table below specifies the type, frequency and estimated amount of persons attending annually.

Special Events

Event Types/Persons	Small < 100	Medium 100-300	Large 300-1500	Total

SLT/Partners	138	1	1	140
Private	50	11	0	62
Total	188	12	1	202

Additionally, Solano Land Trusts requests allowances for camping at the picnic areas and overnight accommodations for event participants at the caretaker's residence.

- **B. General Plan & Zoning Consistency:** According to the General Plan, the property is designated Agriculture and Marsh with a Resource Conservation Overlay. The property is zoned Agricultural Suisun Marsh -160 acre minimum and Marsh Preservation. The proposed habitat restoration and special events relative to the marsh oriented recreational use is consistent with the General Plan and Zoning.
 - C. Suisun Marsh Local Protection Program: The site is located within the Suisun Marsh Local Protection Program and the projects encompass both the Primary and Secondary Management Areas. Suisun Hollow and Upper Spring Branch Creek Restoration Projects are located within the Secondary Management Area; however, Goat Island Marsh and Lower Spring Branch Creek Restoration projects are located within the Primary Management Area. The location of the projects are shown on Figure IS-1 of the Initial Study. Marsh Development permit approval from the San Francisco Bay Conservation Development Commission is required for projects in the Primary Management Area.
 - **D.** The projects would restore wetland and riparian areas to natural functions and habitats. This would be consistent with the Wildlife Habitat Management and Preservation Policies promoting preservation and enhancement of the marsh and surrounding upland areas. A detailed discussion relative to Local Protection Program compliance is contained in the Land Use Planning Section of the attached Initial Study.
 - **E. Special Events:** Special events can cause parking, noise and traffic nuisances. In order to minimize noise impacts, public address systems or amplified music shall cease by 10 pm. Traffic and parking can create nuisances during the events at the facility. Events at the facility should be limited to 12 medium size events and 1 large event annually. A minimum of 2 parking attendants shall be provided for the medium and large size events. The small size events are frequent; however, do not pose significant impacts relative to parking or traffic management.

Parking for each event shall be provided in accordance with County requirements. The minimum number of parking spaces shall be based on the Public Assembly parking requirements of 1 space per 4 persons. Rush Ranch submitted a parking plan (Figure IS-7 of the Initial Study) which demonstrates that up to 373 parking spaces could be accommodated. The 1500 person event would require 375 spaces. Conditions of approval include compliance with parking standards for each event including adherence to ADA requirements.

- **F. Camping:** Camping by participants related to a Rush Ranch event, shall be limited to the picnic areas located in the Rush Ranch Headquarters area. A minimum of 2 ADA compliant campsite shall be provided per 100 campers. Conditions of approval include compliance with ADA requirements.
- **G. Overnight accommodations at the caretaker's facility**: Solano Land Trust requests the flexibility to allow overnight accommodations to the general public such as members of a wedding party, at the existing 2 bedroom caretakers' residence and research facility. Currently,

the use permit allows overnights stays by person's associated with research. Overnight stays by persons related to the events or activity at Rush Ranch is reasonable.

- H. Travis Air Force Base Land Use Compatibility Plan: The recently updated plan identified the site as being located within the Bird Strike Hazard Zone. A Wildlife Hazard Analysis is required to demonstrate that wildlife movement will not pose hazards to aircraft in flight or mitigation measures required to minimize the impact. The applicant submitted a Wildlife Hazards Assessment which concluded that the habitat restoration projects is expected to reduce bird hazards by reducing the amount of attractants such as large open water seasonal ponds or water ponding, therefore, lessening the attractiveness for waterfowls. No mitigation measures are required. The assessment has been incorporated in to the attached Draft Initial Study/Mitigated Negative Declaration.
- I. Development Review Committee: The project was reviewed by the Development Review Committee on January 9, 2013. Conditions of approval relative to compliance with Building Code, Grading, Sewage Disposal and Food permits have been incorporated.

FINDINGS & RECOMMENDED CONDITIONS OF APPROVAL: Staff recommends the APPROVAL of Minor Revision No. 2 to Use Permit and Marsh Development Permit U-90-29 & MD-90-20 subject to the findings and conditions listed in the attached resolution.

ATTACHMENTS:

Exhibit A - Recirculated Initial Study./Mitigated Negative Declaration

Exhibit B - Mitigation Monitoring Reporting Plan

Exhibit C - Comment Letters and Responses

Exhibit D - Resolution

Exhibit E - Location Map

Rush Ranch Habitat Restoration, Facility Improvements, and Site Utilization Project

Minor Revision No. 2 to Conditional Use Permit & Marsh Development Permit U-90-29 & MD-90-05 MR -2

Recirculated Draft Initial Study and Mitigated Negative Declaration



JANUARY 2016

Department of Resource Management County of Solano

1 TABLE OF CONTENTS

2	EXE	CUT	TVE SUMMARY	1
3	INT	ROD	DUCTION	5
3	.1	Ger	neral Information	5
3	.2	Nex	ct Steps	6
3	.3	Env	· rironmental Determination	6
3	.4	Env	rironmental Setting and Project Description	7
	3.4.	1	Existing Infrastructure	8
	3.4.2	2	Proposed Changes to the Site	17
	3.4.3	3	Consistency With Existing General Plan, Zoning, and Other Applicable Land Use Controls	35
4			ED ENVIRONMENT, ENVIRONMENTAL CONSEQUENCES AND AVOIDANCE,	
MII	NIMI		ON AND/OR PROTECTION MEASURES	
4	.1	Aes	thetics	
	4.1.	1	Setting	40
	4.1.		Discussion	
4	.2	Agr	icultural and Forest Resources	43
	4.2.	1	Setting	44
	4.2.2	2	Discussion	44
4	.3	Air	Quality	46
	4.3.	1	Setting	46
	4.3.2	2	Discussion	51
4	.4	Bio	logical Resources	56
	4.4.	1	Setting	57
	4.4.2	2	Discussion	63
4	.5	Cul	tural Resources	75
	4.5.	1	Setting	75
	4.5.2	2	Discussion	76
4	.6	Ged	ology and Soils	79
	4.6.	1	Setting	80
	4.6.2	2	Discussion	81
4	.7	Gre	enhouse Gas Emissions	83
	4.7.	1	Setting	83
	4.7.2	2	Discussion	
4	.8	Haz	zards and Hazardous Materials	90
	4.8.	1	Setting	91
	4.8.2	2	Discussion	
4	.9	Нус	drology and Water Quality	96
	4.9.	1	Setting	97
	4.9.2	2	Discussion	100
4	.10	Lan	d Use and Planning	105
	4.10		Setting	
	4.10).2	Discussion	
4	.11		neral Resources	
_	4.11		Setting	
	4.11	.2	Discussion	
4			se	

Initial Study/Mitigated Negative Declaration Rush Ranch Project

	4.12.1	Setting	123
	4.12.2	Discussion	125
4	.13 Pop	ulation and Housing	127
	4.13.1	Setting	127
	4.13.2	Discussion	127
4	.14 Pub	lic Services	129
	4.14.1	Setting	129
	4.14.2	Discussion	130
4	.15 Reci	reation	131
	4.15.1	Setting	131
	4.15.2	Discussion	131
4	.16 Trar	nsportation and Traffic	
	4.16.1	Setting	134
	4.16.2	Discussion	
4	.17 Utili	ities and Service Systems	
	4.17.1	Setting	139
	4.17.2	Discussion	139
4	.18 Mar	ndatory Findings of Significance	
	4.18.1	Discussion	
5	Agoney	Coordination and Public Involvement	1/15
3		sultation and Coordination with Public Agencies	
		lic Participation Methods	
	5.2 Pub	nc Participation Methods	145
6	List of P	reparers	146
	6.1 Oth	er Preparers	146
7	Distribu	tion List	147
8	Referen	ces	148
9	Append	ix A: Special Status Species Tables	152
10.	Appendi	x B: SMP Environmental Commitments	158
		x C: Draft Mitigation Monitoring and Reporting Program	
11.	Appendi	A C. Diait whigation wontoning and Reporting Frogram	179
12.	Appendix	D: Wildlife Hazard Assessment	197

DEPARTMENT OF RESOURCE MANAGEMENT

PART II OF INITIAL STUDY OF ENVIRONMENTAL IMPACTS

2 EXECUTIVE SUMMARY

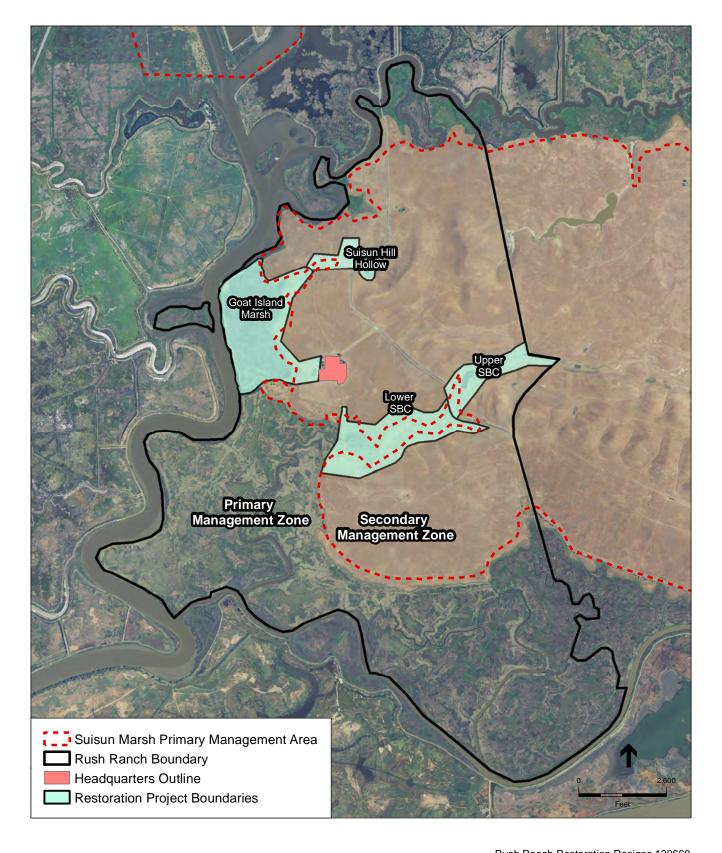
Proposed Project

The Rush Ranch Habitat Restoration, Facility Improvements and Site Utilization project (herein referred to as the "Project" or "Proposed Projects") would restore native habitats, improve public access facilities and enhance the visitor experience at Rush Ranch. *Environmental Setting*. Rush Ranch Open Space Preserve is a 2,070-acre property in the Suisun Marsh, in Solano County, in northern California. The property is surrounded by sloughs to the north, west, and south, with private hunting clubs and state run wildlife reserves across the channel. The property is bounded by private rangeland to the east.

Project Description. The Project proposes the continuation of existing uses and land management procedures on the property and also a number of new or expanded facilities/projects, and uses. The site is located within the Suisun Marsh Protection Program and the projects encompass both the Primary and Secondary Management Zone. The Facility and Site Utilization Improvements projects, Suisun Hollow and Upper Spring Branch Creek Restoration Projects are located within the Secondary Management Zone; however, Goat Island Marsh and Lower Spring Branch Creek Restoration projects are located within the Primary Management Zone. The projects are as summarized below:

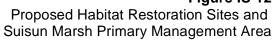
New Infrastructure and Facility Improvements. The Project includes a number of facility improvement projects to be implemented concurrent with these habitat restoration projects. These projects aim to provide high-quality public access with opportunities for environmental education within a limited footprint of the preserve, while improving access for people with disabilities, ensuring public health and safety, supporting scientific research, and facilitating removal of berms and trails that currently constrain habitat restoration and adaptation to sea level rise. These projects include:

- New Storm Water Management System for the Rush Ranch Headquarters
- Public Access and Safety Improvements at the Rush Ranch Headquarters, including:
 - Visitor kiosk, arena seating area, walkways and platforms, work safety areas, upgraded utilities, kitchen upgrades, and permitted overnight quarters
 - Accessory structures in the Ranch Headquarters
- New roads, trails, and circulation infrastructure, including:
 - Parking area expansion and improvements
 - Interpretive Nature Trail and Public Access Improvements at the Headquarters and along Goat Island Marsh
 - Staging Area and Footpath Expansion in the East Hills
- Scientific Equipment Installation to Support Estuarine Research



SOURCE: SLT, Solano County- Suisun Management Area, 2009 NAIP imagery

Rush Ranch Restoration Designs.120660 Figure IS-12





Proposed Changes to Site Uses. The Project includes the following changes in site use to facilitate existing and anticipated changes in use:

- Establishes visitor use targets
- Establishes new management procedures for routine, medium, and infrequent large events, including:
 - Public safety measures
 - Traffic control and parking measures
 - Sanitation and public health facilities and procedures

Habitat Restoration and Enhancement Projects. The Proposed Project includes four habitat enhancement/ wetland restoration projects (Associated Projects) intended to restore natural fluvial and tidal processes within the two primary watersheds at Rush Ranch:

- Goat Island Marsh Tidal Restoration Project. This project would restore unrestricted tidal flows to Goat Island Marsh, currently a diked, muted marsh with broken tide gates. Proposed actions include excavating a breach in the levee and constructing a tidal channel, lowering the remainder of the perimeter levee, closing the levee portion of the Marsh Trail, expanding marsh ponds, and revegetating the levee excavation site and marsh-terrestrial ecotone. A boardwalk would be constructed concurrently with the project to provide alternate public access.
- Suisun Hill Hollow Enhancement Project. This project would restore hydrologic connectivity between upland, fluvial, and estuarine habitats in Suisun Hill Hollow and Goat Island Marsh, enhance seasonal wetland habitats and reconnect ecological processes between the tidal and fluvial system. Proposed actions include installing off-channel stock water facilities and gates for livestock, installing exclusion fences to protect seasonal wetlands, lowering artificial berms and re-grading impoundments sites to restore seasonal wetland complexes, vegetation management actions to encourage native wetland plants and discourage weeds, boardwalks to maintain public access across the site, and working with Solano County to enlarge the culverts under Grizzly Island Road.
- Lower Spring Branch Creek Tidal Marsh and Seasonal Wetland Enhancement Project. This project would improve hydrologic connectivity between upland, fluvial, and estuarine habitats along the seasonal creek system and facilitate landward tidal marsh migration as sea level rises. Proposed actions include removing the berm and culverts at the distal end of Spring Branch Creek, regrading channels, berms, and ditches within the project site, grading weed patches to create seasonal wetland depressions, restoring native vegetation, realigning trails and installing a boardwalk to maintain public access, installing a livestock crossing area, and designating service roads to provide vehicle access to the South Pasture from Grizzly Island Road.
- Upper Spring Branch Creek Seasonal Wetland Enhancement Project. This project would include the erection of additional livestock fences to control livestock access, additional water source development for cattle outside the wetlands area, and the

maintenance/repair of the existing spillway and pond to provide sufficient water for wetlands, maintain open water and the existing emergent vegetation suitable to support the existing breeding colony of tri-colored blackbirds and future colonization by California Tiger Salamander breeding populations. The Upper Spring Branch project would include only repairs and maintenance activities to existing features without any grading for wetland creation anywhere in the Secondary Marsh Zone.

Permits and Approvals Required

The Proposed Project is subject to a Use Permit and Marsh Development Permit amendment, as well as possible permits or approvals from the following agencies:

The agencies listed below may have jurisdiction over portions of the Project:

Federal Agencies

- US Army Corps of Engineers (Corps)
- US Fish And Wildlife Service (USFWS)
- National Oceanic and Atmospheric Administration (NOAA)
- US Coast Guard (USCG)
- US Bureau of Reclamation (USBR)
- National Marine Fisheries Service (NMFS)
- California State Lands Commission

State Agencies

- California Department of Fish and Wildlife (CDFW)
- California Department of Public Health (CDPH)
- California State Lands Commission (CSLC)
- State Historical Preservation Office (SHPO)
- State Water Resources Control Board (SWRCB)

Regional Agencies

- San Francisco Bay Conservation and Development Commission (BCDC)
- Regional Water Quality Control Board -- San Francisco Bay Region (SFBRWQCB)
- Bay Area Air Quality Management District (BAAQMD)
- Delta Stewardship Council

Environmental Impacts

This Initial Study identified a number of potentially significant impacts, all of which can be reduced to less-than-significant levels by incorporation of mitigation measures identified in this Initial Study. These include:

Changes to agricultural uses

Initial Study/Mitigated Negative Declaration Rush Ranch Project

- Impacts to wetlands habitats
- Potential effects to archaeological and historic resources
- Possible soil erosion
- Possible soil contamination in the Ranch Headquarters area
- Potential reduction in water quality during and after construction
- Changes to site drainage patterns
- Potential conflict with land use plans
- Impacts associated with temporary construction noise
- Impacts to recreational facilities
- Impacts to special status species
- Impacts to movement of species

Upon approval of the Project, a Mitigation Monitoring and Reporting Program (see Appendix C: Draft Mitigation Monitoring and Reporting Program) would be adopted by the County to assure implementation of mitigation measures identified in this Initial Study.

3 INTRODUCTION

The following analysis is provided by the Solano County Department of Resource Management as a review of and supplement to the applicant's completed "Part I of Initial Study". These two documents, Part I and II, comprise the Initial Study prepared in accordance with the State CEQA Guidelines, Section 15063.

Project Title:	Rush Ranch Habitat Restoration, Facility Improvements, and Site Utilization Project
Application Number:	U-90-29 & MD -90-05 Minor Revision No. 2
Project Location:	3521 Grizzly Island Road, Suisun City, CA 94585
Assessor Parcel No.(s):	0046-140-040, 0046-140-050, 0046-140-060, 0046-140-070, 0046-150-010, 0046-150-030, 0046-160-080
Project Sponsor's Name and Address:	Solano Land Trust 1001 Texas St., Suite C Fairfield, CA 94533

3.1 General Information

This document discusses the proposed Project and Associated Projects, the environmental setting for the proposed Project and Associated Projects, and the impacts on the environment from the Proposed Project and Associated Projects and any measures incorporated which will minimize, avoid and/or provide mitigation measures for the impacts of the projects on the environment.

Please review this Initial Study. You may order additional copies of this document
from the Planning Services Division, Resource Management Department, County of
Solano County at 675 Texas Street, Fairfield, CA, 94533.
We welcome your comments. If you have any comments regarding the Proposed
Project please send your written comments to this Department by the deadline listed
below.
Submit comments via postal mail to
Planning Services Division
· ·
Resource Management Department
Attn: Nedzlene Ferrario, Senior Planner
675 Texas Street, Suite 5500
Fairfield, CA 94533
Submit comments via fax to: (707) 784-4805
Submit comments via email to: nnferrario@solanocounty.com
Submit comments by the deadline of: January 12, 2016

Initial Study/Mitigated Negative Declaration Rush Ranch Project

3.2 Next Steps

After comments are received from the public and any reviewing agencies, the Department may recommend that the environmental review is adequate and that a Negative Declaration be adopted or that the environmental review is not adequate and that further environmental review is required.

3.3 Environmental Determination

On the	basis of this initial study:				
	I find the Proposed Project could not have a significant effect on the environment, and a NEGATIVE DECLARATION will be prepared.				
	I find that although the Proposed Project could have a significant effect on the environment, there will not be a significant effect in this case because the project proponent has agreed to revise the project to avoid any significant effect. A MITIGATED NEGATIVE DECLARATION will be prepared.				
	I find the Proposed Project could have a signific ENVIRONMENTAL IMPACT REPORT (EIR) is requ	ant effect on the environment, and an ired.			
	I find the Proposed Project could have a significant effect on the environment, but at least one effect has been (1) adequately analyzed in a previous document pursuant to applicable legal standards, and (2) addressed by mitigation measures based on the previous analysis as described in the attached initial study. An EIR is required that analyzes only the effects that were not adequately addressed in a previous document.				
□	I find that although the Proposed Project could have a significant effect on the environment, no further environmental analysis is required because all potentially significant effects have been (1) adequately analyzed in an earlier EIR or NEGATIVE DECLARATION pursuant to applicable standards, and (2) avoided or mitigated pursuant to that earlier EIR or NEGATIVE DECLARATION, including revisions or mitigation measures that are included in the project, and further analysis is not required.				
1	Ju 13,2016	Adome Per			
Date		Nedzlene Ferrario, Senior Planner			
INCORPORATION OF MITIGATION MEASURES INTO THE PROPOSED PROJECT					
the mi	nature of this document, the project proponent itigation measures as set forth in Section 2.	Nicole Byrd, Solano(Land Trust			

Proposed Site Utilization

New Event Management Procedures

3.4.1 Existing Infrastructure

Existing Structures and Facilities.

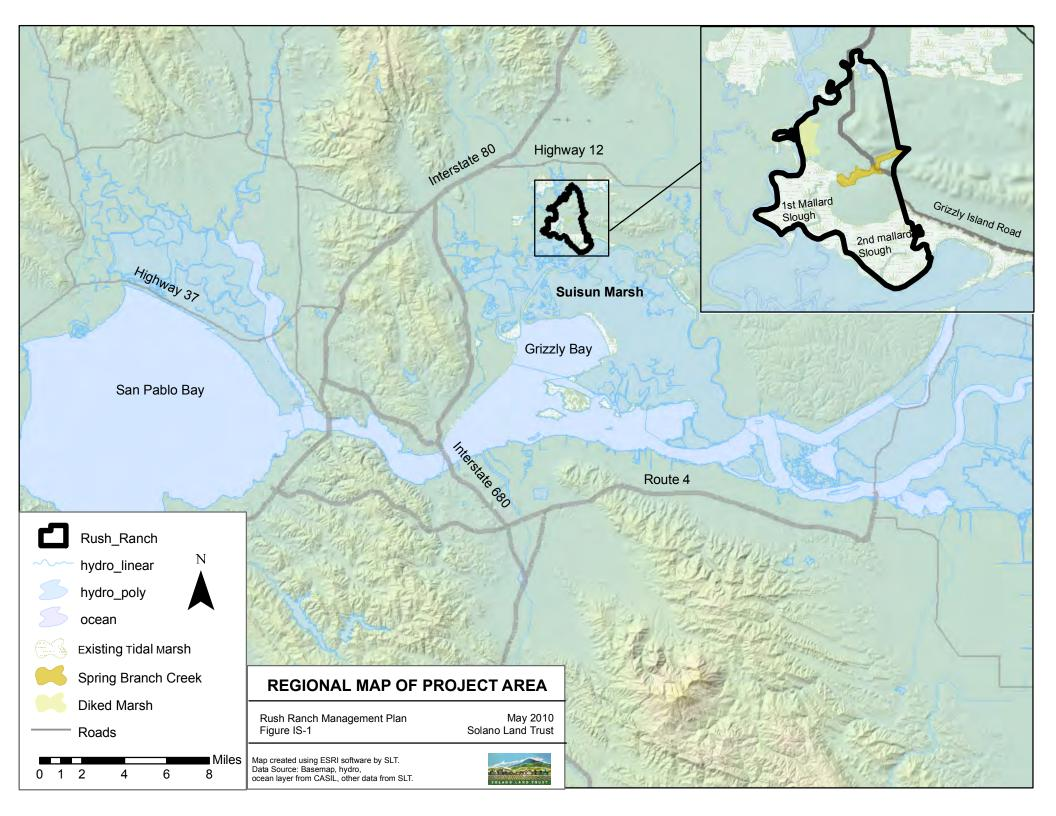
The 12-acre preserve headquarters at Rush Ranch is centered on the Rush Ranch Nature Center, a multi-use building available for public use, with an attached caretaker residence, overnight quarters, scientific laboratory, office, exterior breezeway and courtyard, and landscaped garden. Older structures include a former hay barn, blacksmith shop, and kit house. Livestock facilities include corrals, a stallion barn and carriage shed, hitch and rail, equestrian arena, and a manure bin. Other buildings include a tractor shed for storage of SLT materials and equipment. Utilities include a drinking water well and wooden windmill, livestock water well and wooden windmill, drinking water tanks, an alternative septic system, and an off-grid energy system, including a wind turbine, solar array, and propane generator. The grounds include a picnic area shaded by eucalyptus trees, a small corporation (equipment) yard, and a small native plant garden. The headquarters also contains a small all-weather gravel parking lot, gravel multi-use area, and a supplemental parking area on native soil adjacent to the picnic area (see Figure IS-4 and Table 1-1).

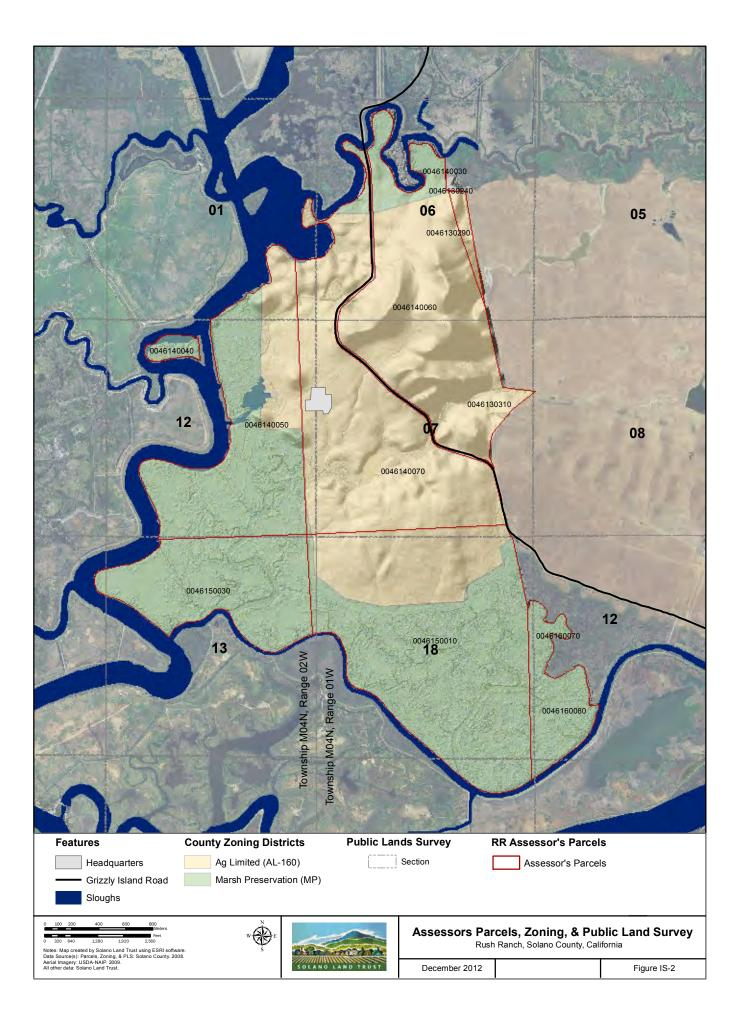
Existing Streets, Circulation, and Parking

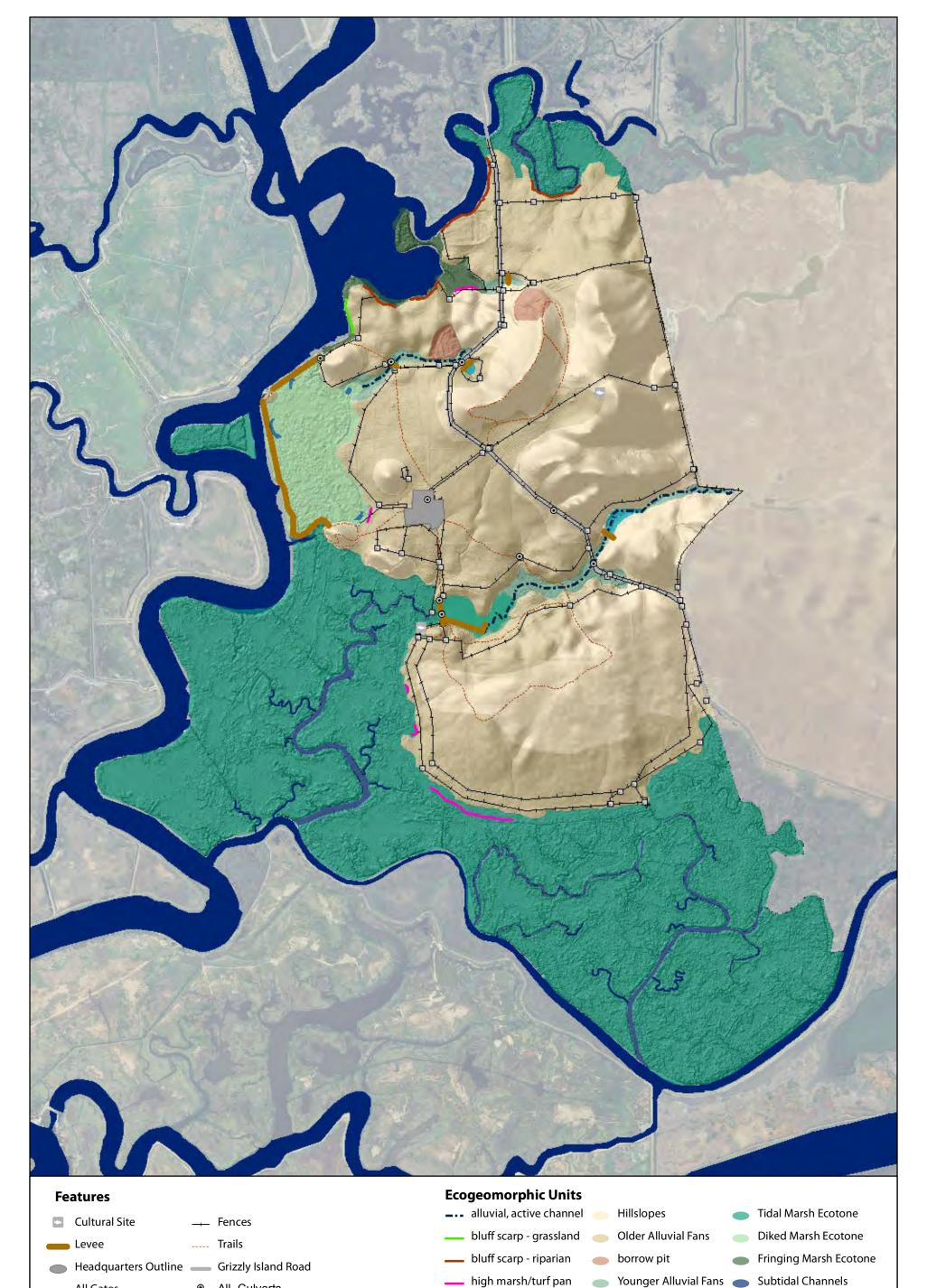
Existing Public Roadways. Grizzly Island Road runs through the center of Rush Ranch. Solano County holds a right-of-way for the road and road edge, and is responsible for road maintenance. Small gravel turnouts are located at various locations within the County right-of-way.

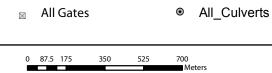
Existing Driveway and Parking. Rush Ranch has a single public entrance point located on the west side of Grizzly Island Road. The driveway includes a 1200-foot long concrete apron connecting to the public roadway. The remainder of the driveway and all weather parking areas are gravel. Current parking facilities are summarized below and shown on **Figure IS-4**:

- All-Weather Parking. A gravel parking lot of approximately 17,000 SF accommodates approximately 20 standard sized vehicles, and is available for public use year-round. An ADA-approved parking pad is available next to the Hitch and Rail in the all-weather parking area.
- Reserved Parking. A gravel lot west of the white barn provides four parking spaces
 reserved for SLT work vehicles and the Rush Ranch caretaker and two ADA approved
 parking pads to access the Nature Center.
- Supplemental Parking. A 2-acre supplemental parking area accommodating approximately 175 standard-sized vehicles is available in the grasslands adjacent to the entrance road. The supplemental parking area is only available during dry conditions.










1,540

2,310

385 770



Ecogeomorphic Units

Ponds

Figure IS-3

Impoundments

Rush Ranch, Solano County, California

July 2012

subtidal channel

Overflow Parking. The adjoining pasture south of the Supplemental Parking area has the
potential to accommodate between 300-500 additional vehicles for temporary use during
large events. The overflow parking is only available during dry conditions. Overflow
parking is infrequently used, and rarely used to full capacity, if ever.

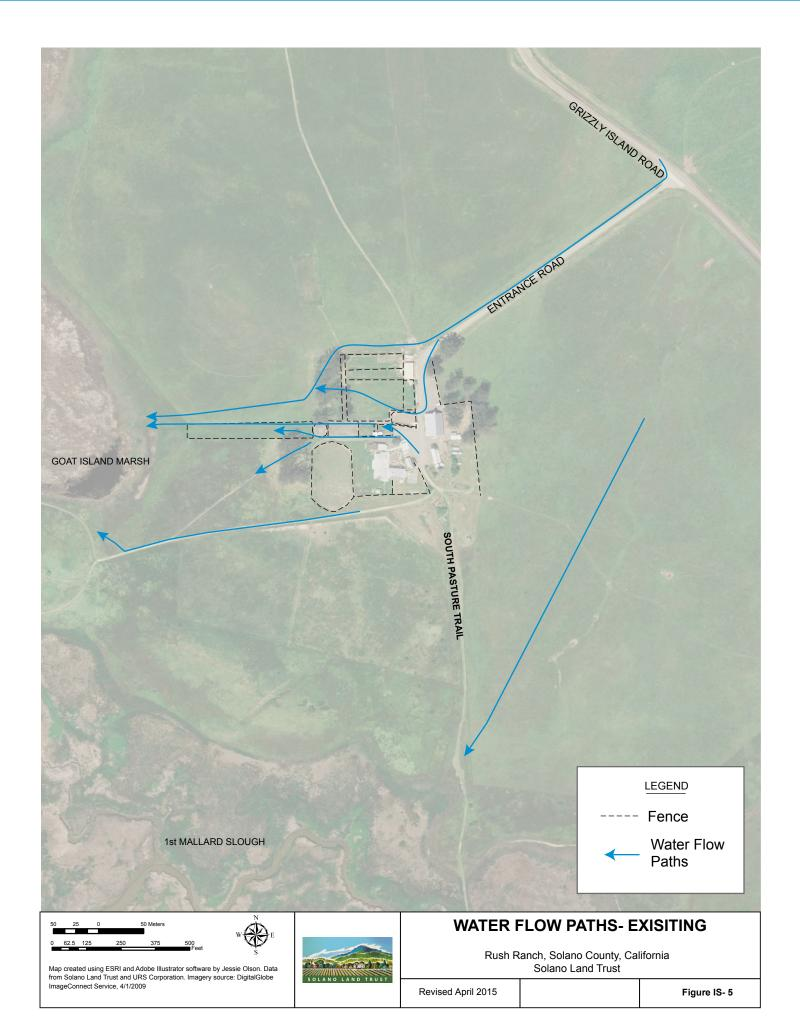
Estimated parking lot size and number of parking spaces are based on GIS area calculations prepared by SLT and on-site experience managing parking and Rush Ranch.

Table 1-1. Existing Footprint of Facilities in the Rush Ranch Preserve Headquarters

FEATURES	Surface	Area (SF)*	Area (acres)*
Visitor Services Area	Variable	522,720	12.00
Buildings	Hardscape	20,050	0.46
White Barn		6,400	0.15
Stallion Barn		2,500	0.06
Manure Bin		144	0.00
Livestock Loading Chute		36	0.00
Tractor Shed		1,500	0.03
Blacksmith Shop		600	0.01
Nature Center & Covered Breezeway		5,500	0.13
Kit House		850	0.02
Power Shed		320	0.01
Quarters		2,200	0.05
Grounds	Variable	112,000	2.57
Patio and ADA Pad	Concrete & Brick	4,000	0.09
Entrance Road	Gravel	27,000	0.62
All Weather Parking	Gravel	37,000	0.85
Reserved Parking & Multi-Use Area	Gravel	22,000	0.51
Picnic Area	Soil (Compacted)	22,000	0.51
Corporation (Equipment) Yard	Soil (Compacted)	4,000	0.09
Headquarters Livestock Facilities		119,790	2.75
Corrals	Soil (Compacted)	87,120	2.00
Arena	Soil (Compacted)	32,670	0.75
Supplemental Parking	Soil (Compacted)	87,120	2.00

Source: GIS estimates by SLT based on 2009 USDA-NAIP imagery.

^{*}Figures show estimated total coverage; figures do not represent interior dimensions.



Initial Study/Mitigated Negative Declaration Rush Ranch Project

Existing Water, Sewer and Power

Existing Drinking Water. Drinking water at Rush Ranch is pumped from an on-site well into two 8000-gallon tanks, with 5000 gallons held in reserve for fire and emergencies. SLT's Land Steward estimates that the average groundwater level in the well is approximately 15 feet below the surface based on on-site experience placing and managing groundwater pumps. Drinking water is purified with a multi-tiered purification process with an ozone generator, reverse osmosis through a filtration system, and ultraviolet irradiation. SLT operates the system under Domestic Water Supply Permit # 02-04-12P-4810035 from the California Department of Public Health, obtained on July 25, 2012. Current drinking water use at Rush Ranch includes a year-round residential caretaker facility (1-3 people), year-round day use by a small staff and volunteers (3-10 people), and short-term daily drop-in use by visitors. Current annual visitation is estimated at approximately 15,000 people.

Existing Irrigation Water. Irrigation water at Rush Ranch is primarily used in the preserve headquarters for landscaping and occasionally for re-vegetation at habitat restoration project sites. Irrigation water is sourced from existing groundwater wells at the preserve headquarters.

Existing Stock Water. Stock water at Rush Ranch is currently sourced from existing stock ponds and groundwater wells in the preserve headquarters and South Pasture. Groundwater wells providing stock water are segregated from the drinking water well.

Existing Alternative Septic System. Rush Ranch has an alternative septic system installed in 2007 concurrent with the construction of the Rush Ranch Nature Center. The design flow is 1,200 gal/day. The system includes a 3,000-gallon concrete, watertight septic tank, and pretreatment accessories.

Off-Grid Energy System. The Nature Center and headquarters area are powered by a 10 kW solar array, 2.5 kW wind turbine, with a 48 kW propane powered backup generator. The facility is not connected to the PG&E power grid.

Existing Drainage System

Surface run-off at Rush Ranch includes drainage features and overland flow across grazed and ungrazed pastures as shown on Figure IS-5 showing Existing flow paths. Specific features include:

- Roadside Ditches. Roadside ditches and berms consisting of native soils occur within the County right-of-way on both sides of Grizzly Island Road, which crosses the preserve for about 1.9 miles, and approximately 1400' on the sides of the Rush Ranch entrance road.
- Culverts. Culverts below Grizzly Island Road occur within the County right-of-way at Spring Branch Creek, Suisun Hill Hollow, and other unnamed swales. Culverts are also located under berms at the distal end of Spring Branch Creek and Suisun Hill Hollow and at various locations within the grasslands.

Within the Headquarters area surface runoff takes multiple flow paths through the areas before draining westward through a vegetated pasture and eucalyptus grove at least 500 feet and into Goat Island Marsh.

- Entrance Road. Partial flow from Grizzly Island Road along the entrance road ditch flow along the north side of horse paddocks and into and through the gravel parking area.
- Parking Area. Flow from the gravel parking area by the barn and adjacent picnic area flows through paddocks and westward through the vegetated pasture and eucalyptus grove at least 500 feet and into Goat Island Marsh, as shown on Figure IS-5 showing Existing flow paths.
- South Headquarters. Flow from the southern portion of headquarters is minimal into and through vegetated pasture and unimproved natural surface ranch roads.
- Pasture runoff. Pasture runoff is minimal into the headquarters and generally flows overland through the grassland and westward.

Table 1-2. Surface Permeability in the Rush Ranch Preserve Headquarters

Surface	Surface	Foot ²	Acreage
Impervious Surfaces	Hardscape	24,050	0.55
Semi-permeable Surfaces	Gravel	86,000	1.97
	Soil, Compacted	232,910	5.35
Normal Permeability	Soil, Uncompacted	179,760	4.13

Source: GIS estimates by SLT based on 2009 USDA-NAIP imagery.

Existing Site Use

Rush Ranch is currently used for habitat conservation, livestock grazing, environmental education, outdoor recreation, and scientific research. Rush Ranch is open seven days a week from sunrise to sunset.

Grazing. The grasslands at Rush Ranch are licensed to a private rancher for commercial livestock production and for habitat maintenance. Grazing utilization between 1990 and present has fluctuated between approximately 650 acres and 950 acres under commercial license, depending on site conservation objectives. Livestock grazing is expected to continue within this range.

Land Management. SLT conducts routine and ongoing land management actions including weed control in tidal marsh, seasonal creek, and terrestrial grassland areas, implementation of small restoration projects (e.g. marsh fencing and revegetation), feral pig depredation and other pest management activities.

Recreation. SLT opened Rush Ranch for public access in the early 1990s after completion of a management plan and construction of trails. The site is used for numerous outdoor recreation activities including hiking, picnicking, on leash dog walking on limited areas, and other activities. Rush Ranch hosts numerous organized activities and events, including activities organized by SLT and its partners, and private event rentals.

Environmental Education. Rush Ranch hosts numerous environmental education programs run by nonprofit and agency partners including the Rush Ranch Educational Council (RREC), San Francisco Bay National Estuarine Research Reserve System (SF Bay NERR), Access Adventure, Solano Resource Conservation District (Solano RCD), and Suisun Resource Conservation District (Suisun RCD). SLT provides periodic training programs for docents and other volunteer opportunities.

Scientific Research. Scientific research on the ranch is conducted under the auspices of the SF Bay NERR, a partnership between the National Oceanographic and Atmospheric Administration and coastal states to study and protect vital coastal and estuarine resources, as well as other researchers.

3.4.2 Proposed Changes to the Site

The following changes are proposed for the infrastructure, circulation, utilities, drainage, and environmental resources of the site in the coming years. As indicated above, implementation of proposed site changes and are contingent on resource availability.

Table 1-3. Events at Rush Ranch, July 2011 - June 2012

Event Types	SLT/Partners	Private
Events Routine <100	138	50
Events Medium 100-300	1	11
Events Large 300-1500	1	0
All Events	140	61

New Infrastructure and Facility Improvements

Access Facilities and Safety Improvements at the Rush Ranch Headquarters SLT proposes the following improvements at the preserve headquarters (see **Figure IS-6, Proposed HQ Improvements**):

- *Visitor Kiosk*. Construct a small kiosk along the entrance road for greeting and orientation of visitors.
- Arena Seating Area and Landscaping. Install a walkway, grass seating area, and landscaping between the Nature Center and arena to improve viewing of events in the arena.
- Walkways and Platforms. Install walkways and picnicking/camping platform consisting of
 native hard-packed clay, decomposed granite, or another surface determined to provide
 suitable access for people with disabilities to the picnic area and arena viewing area. A
 camping platform accessible to people with disabilities will be added to the picnic area for
 multiple use as a dance floor during cultural events, and to provide disability access for
 overnight group camping. Accessible walkways will connect with an interpretive nature
 trail described below.
- Work Safety Areas. Expand the toolshed and fence the of corporation (equipment) yard to support ranch maintenance and to segregate hazardous work areas from public use areas.

Within the work safety area, establish a mixing area for safe use of agricultural and land management materials, and a designated area for storage of hazardous material.

- *Utility Upgrades*. Maintenance and upgrades to off-grid drinking water, septic, wind power, and solar-power utilities, as needed.
- Commercial Kitchen. Upgrade the existing kitchen in the Rush Ranch Nature Center to a licensed commercial kitchen.
- Overnight Quarters. Work with the County to obtain approval for general-purpose usage of the overnight quarters in the preserve headquarters to allow rental of the facility to the general public for overnight stays.

Accessory Structures in the Ranch Headquarters

SLT and its partners may install accessory structures for visitor services, facility operations, and equipment storage in the preserve headquarters of Rush Ranch. Permanent and temporary structures may include upgrades to existing off-grid drinking water, stock water, septic, and power generation facilities, and installation of sheds, portable corrals, and other small buildings not requiring a foundation. SLT would obtain the appropriate permits as required under Solano County Code at the time of construction or installation.

Accessory structures would not exceed the height of existing structures and will be located within the fenced area of the existing headquarters area depicted in Figure IS-4. Under existing conditions, total surface area of hardscape, i.e. buildings and other impervious surfaces, within the headquarters area is approximately 24,050 ft.² (Table 1-2). The total surface area of hardscape within the headquarters area are not anticipated to exceed 30,000 ft.²—an increase of approximately 25%—for the cumulative actions proposed in this Use Permit application.

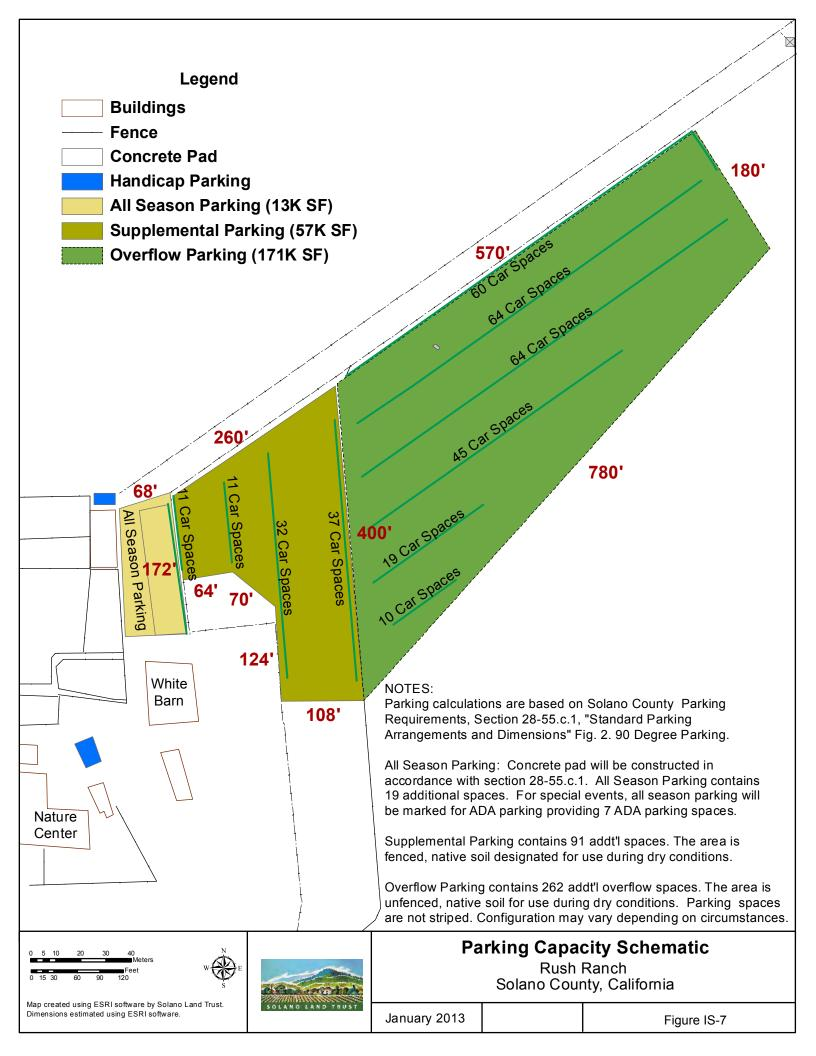
Scientific Equipment to Support Estuarine Research

SLT and San Francisco Bay National Estuarine Research Reserve (SF Bay NERR), or scientific researchers with permission to use Rush Ranch as a research site, may periodically want to install equipment within the tidal marsh, tidal sloughs or other sensitive areas at Rush Ranch. SLT would work with SF Bay NERR to ensure that equipment installation sites minimize impacts on sensitive habitat. SLT and SF Bay NERR may seek a programmatic permit or Memorandum of Understanding with the US Fish and Wildlife Service (USFWS) and/or California Department of Fish and Wildlife (CDFW) to facilitate temporary equipment installation for research at Rush Ranch.

New Roads, Trails and Circulation Patterns

Access Facilities and Safety Improvements at the Rush Ranch Headquarters - Circulation SLT proposes to install the following improvements to vehicle and pedestrian access and circulation patterns:

All Weather Parking and Bus Roundabout. Expand the gravel parking area, and construct a
bus roundabout to increase all weather vehicle capacity to a total of 30-40 vehicles, and
improve vehicle and pedestrian circulation at the ranch headquarters (Figure IS-7. Parking
Capacity Schematic). The increase in all-weather parking spaces would be accomplished
by converting some of the existing supplemental parking spaces to all weather spaces.
Existing trees would be maintained where possible, except individual eucalyptus trees



Initial Study/Mitigated Negative Declaration Rush Ranch Project

that are determined to pose a potential safety hazard may be replaced with more suitable species or at a more suitable location.

Interpretive Nature Trail and Boardwalk

SLT proposes to construct an interpretive nature trail and public access facilities. The improvements will be implemented in conjunction with tidal marsh restoration projects proposed below. The purpose of these improvements is to provide a safe and attractive visitor experience for users in close proximity to the preserve headquarters, create gathering areas to facilitate instructional and recreational use, concentrate visitor use for the purpose of resource protection, and offset the loss of public access resulting from closure of the levee-portion of the Marsh Trail around Goat Island Marsh and closure of the berm crossing over Spring Branch Creek. The project would be installed in phases in accordance with the implementation of the habitat restoration projects described below.

Phase I. Interpretive Nature Trail and Boardwalk at Goat Island Marsh. The proposed interpretive nature trail and facilities at Goat Island Marsh would provide concentrated public access to the lower portion of Goat Island Marsh to reduce dispersed recreation impacts elsewhere at the restoration site (see Figure IS-8. Goat Island Marsh Restoration Design). The trail would require realignment of existing fence lines and footpaths in upland habitats between the headquarters and Goat Island Marsh and would include construction of the following facilities:

Interpretive Nature Trail. Upgrade approximately 2600 feet of existing upland trail (approximately 36 inch width) to improve accessibility to public access features at Goat Island Marsh.

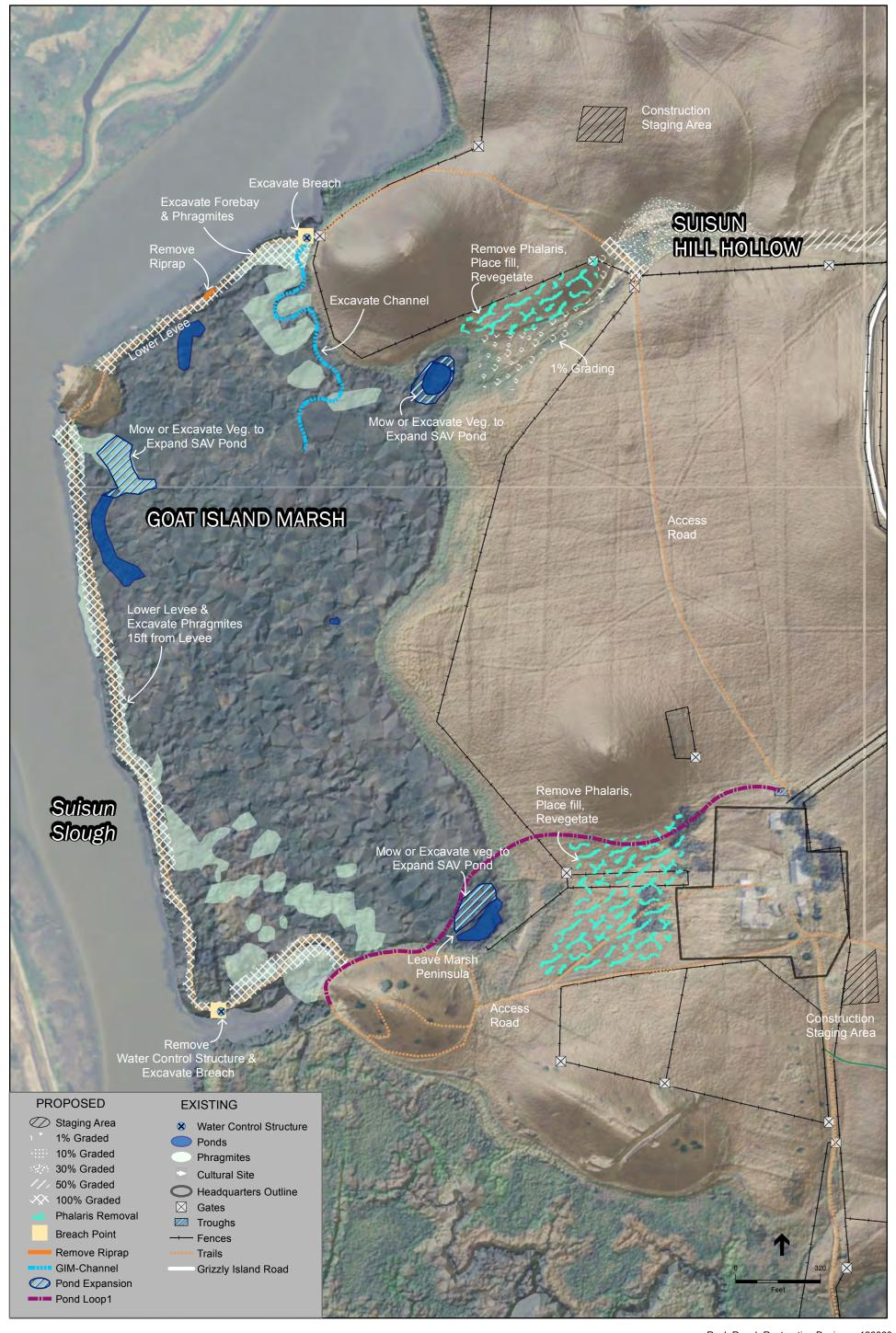
Boardwalk and Viewing Platform. Construct a boardwalk (approximate width of 6 feet, length of 600 feet) in the southeast corner of Goat Island Marsh with a viewing platform and wildlife blind (approximate area of 144 square feet). The boardwalk would be primarily routed through emergent marsh vegetation with a small segment crossing shallow open water habitat.

Spur Trail and Platform. Construct a spur trail approximately 150 feet to an interpretive sign and 12 x 8 foot platform (96 SF) in grasslands above a patch of newly restored soft bird's beak at Goat Island Marsh for public educational access. Existing, established populations of soft bird's beak would be avoided.

Interpretive Signs. Install interpretive signs along the trail and boardwalk.

Closure of Marsh Trail on Outer Levee. Permanently close a one-mile levee-portion of Marsh Trail beginning at the levee breach and channel excavation on the south end of Goat Island Marsh to Rush Landing Hill at the northeast corner.

Alternative Configurations for Trail and Boardwalk at Goat Island Marsh. SLT would consult with stakeholders prior to design and construction of these features to obtain feedback on alternate configurations for the boardwalk and trail. Additional alternatives under consideration include i) an interpretive trail route east of Goat Island Marsh leading to spur trails and viewing platforms at the north and east edge of the project site, or ii) a



Rush Ranch Restoration Designs . 120660 Figure IS-8

boardwalk above the marsh-terrestrial ecotone. The footprint of public access features within wetlands or sensitive species habitats at Goat Island Marsh will not exceed those reported in **Table 1-4a**.

During the final design and construction permitting phase, if SLT determines that public safety concerns, constructability issues, mitigation measures, maintenance costs, sea level rise, or other constraints would make it infeasible to construct a boardwalk that provides a high quality experience for the visiting public, SLT may:

- eliminate the levee lowering design feature from the project description (Exhibit A-1),
- o remove the proposed boardwalk and viewing platform at Goat Island Marsh from the project description, and
- revise the project description to include footbridges spanning the levee breaches in the Goat Island Marsh Habitat Restoration Project, with pilings and reinforced footings within the excavation site where the levees are to be breached.

Installation of footbridges at the levee breach site may require a reduction in the width of the proposed by the breaches, which, combined with the elimination of levee lowering, would reduce cut and fill amounts described in Table 1-7.

The purpose of these changes would be to keep the existing Marsh Trail open and available for public access with improved public safety.

Phase II. Interpretive Nature Trail, Boardwalk, and Platform at Spring Branch Creek. Additional public access features will be constructed concurrently with habitat restoration on Lower Spring Branch Creek. Features will include:

- Interpretive Nature Trail. Construct approximately 2000 feet of interpretive trail (approximately 36-inch width) consisting of hard packed native soil in the grassland between the preserve headquarters and Spring Branch Creek (Figure IS-9. Lower Spring Branch Creek Restoration Design).
- Boardwalk. Construct a boardwalk (approximate width 6 feet, length 350 feet) or low
 water crossing across lower Spring Branch Creek to replace the trail segment eliminated
 by the berm removal at the distal end of Spring Branch Creek. The structure will be sited
 to avoid existing populations of soft bird's beak and to minimize its footprint within
 potential soft bird's beak colonization zones.
- Interpretive Signs. Install interpretive signs along the interpretive trail in the grasslands portion of the South Pasture Trail north and south of Spring Branch Creek.

Table 1-4a. Proposed Public Access at Goat Island Marsh

	Distance	Pilings	Area	Shade	Pilings	Area	Shade
	Linear FT	#	SQ FT	SQ FT	#	SQ FT	SQ FT
		Boardwa	lk		Marsh Vie	wing Pla	tform
Open Water	60	25	360	600	4	72	72
Diked Marsh	540	125	3,240	3000	5	72	72
Grassland (Ecotone)	32	8	192	0	0	0	0
TOTAL	6,166	150	36,056	3792	9	144	144
		Footpath	า		SBB Viewii	ng Platfo	rm
Grassland (Ecotone)	1,000	0	4,308	0	0	0	0
Grassland (Upland)	4,000	0	24,000	0	6	80	80
TOTAL	5,000	0	28,308	3792	6	80	80

[•] Source: Area calculations based on GIS estimates by SLT using 2009 USDA-NAIP imagery. Pilings assumed to be 10" diameter, placed at approximately 8' intervals.

Table 1-4b. Proposed Public Access at Lower Spring Branch Creek

	Distance	Pilings	Area	Shade		
	L. FT	#	SQ FT	SQ FT		
	Boardwalk					
Muted Marsh/Ecotone	350	2,100	80	80		
		Footpath				
Grassland (Upland & Existing)	2,150	13,128	0	0		
TOTAL	2,500	15,128	80	80		

[•] Source: Area calculations based on GIS estimates by SLT using 2009 USDA-NAIP imagery. Pilings assumed to be 10" diameter, placed at approximately 8' intervals.

Staging Area and Footpath Expansion in the East Hills

SLT proposes to construct a staging area and footpath to expand opportunities for hiking in the East Hills, provide safe access for visitor use, and facilitate loading and unloading of livestock and agricultural equipment (Figure IS-10. East Hills Trail Expansion and Staging Area).

The primary facility improvements within this project element include:

- East Hills Staging Area. Construct a staging area approximately 100 x 40 feet (4,000 SF) on the east side of Grizzly Island Road across from the main gate of Rush Ranch or in an alternative location providing safe access to the East Hills.
- Trail Expansion. Expand the footpath up to two miles in the East Hills to provide longer hiking opportunities. Footpaths may include small boardwalks at seasonal wetland crossings within upper Spring Branch Creek and gated access to crosswalks on Grizzly Island Road to connect with trails in the Terrace Pastures.

- *Public Safety.* Install signage and other traffic safety features as directed by Solano County to protect the safety of pedestrians and vehicle occupants.
- *Scenic Overlooks.* Install benches and interpretive signage at scenic overlooks and other areas of interest.

Table 1-5, below, summarizes changes to trails, staging, and parking areas.

Table 1-5. Summary of Changes to Trails, Staging, and Parking Areas

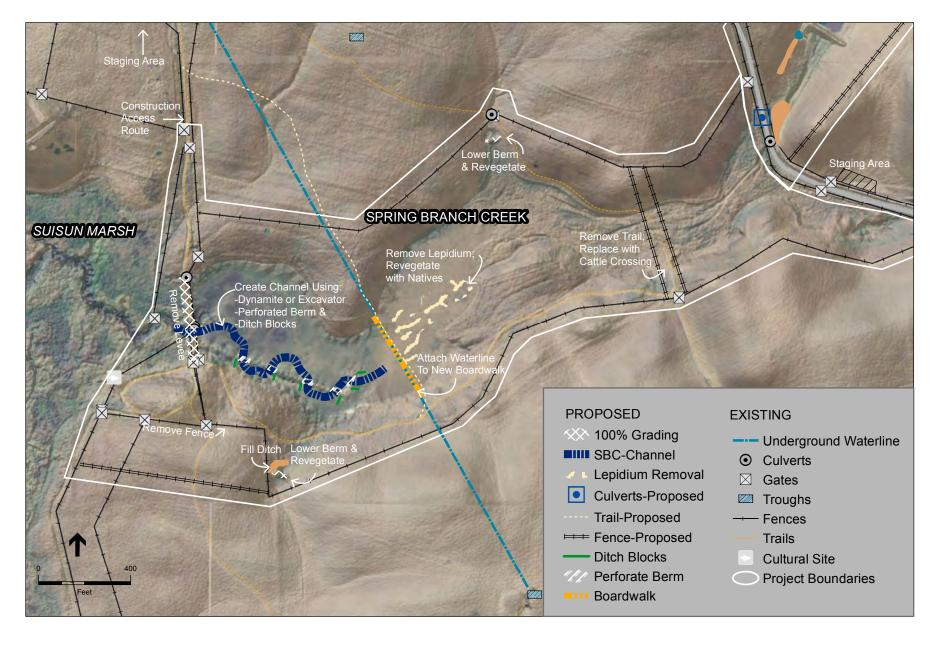
Feature	Existing	6-yr Post-	12-yr Post-
	Conditions	Implementation	Implementation
Total Trail Length (miles)	6.0	5.0	6.0
Disability Access Trails (miles)	0.0	0.5-1.5	0.5-1.5
Disability Access to Picnic Area	No	Yes	Yes
Disability Access Group Campsite (#)	0	1	1
Parking Spaces (#) – All Weather	20	20	30
ADA Accessible Parking Spaces (#)	3	3-5	3-5
Public Access Staging Areas (#)	1	2	2
Parking Spaces at New Staging Area	0	8-10	8-10
Temporary Construction Staging Areas	0	Up to 4	0
Boardwalks (linear feet)	0	700-1000	700-1500
Interpretive Nature Trail (miles)	0.0	Approx 0.5	Approx 0.7

Source: GIS estimates by SLT based on 2009 USDA-NAIP imagery.

New Water Supply Facilities

New Irrigation Water: The project proposes temporary seasonal pumping of brackish water from Suisun Slough and First Mallard Slough to irrigate revegetation sites at the Goat Island Marsh and Lower Spring Branch Creek habitat restoration project sites.

New Stock Water: The project proposes to install new upland stock water facilities to reduce livestock use of seasonal wetlands and ponds. Stock water locations will be determined in consultation with the livestock operator. Stock water will be obtained from i) existing riparian water rights vested in State Water Resources Control Board, License Application 24496, Permit 16955, and License 11397, ii) existing groundwater wells, and iii) installation of new groundwater wells, as needed.



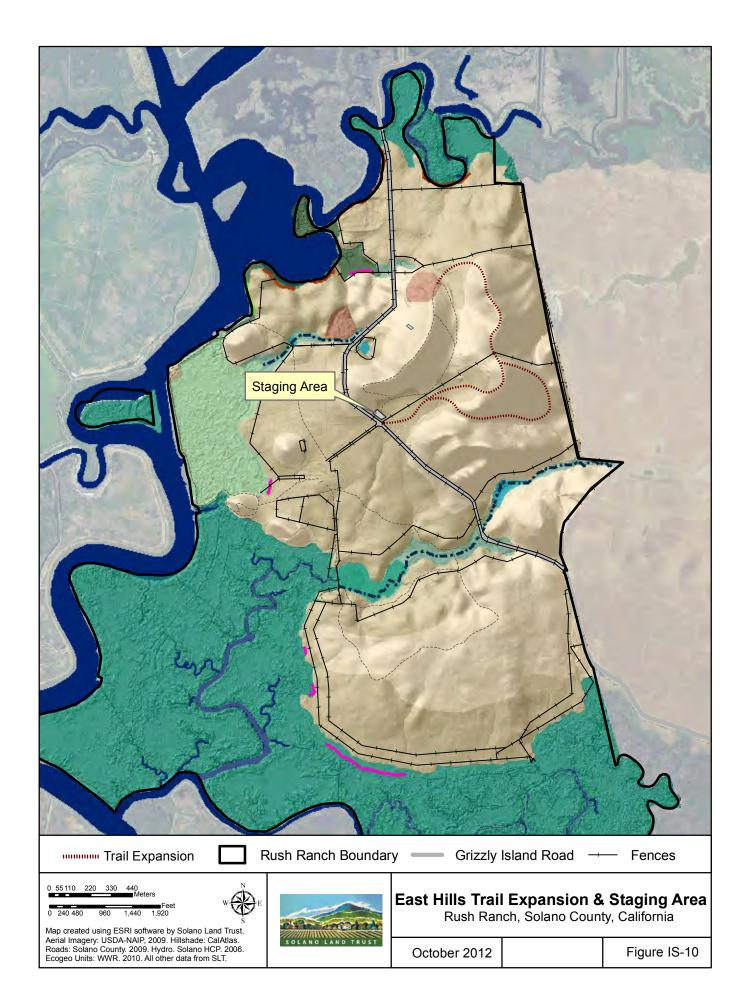
Rush Ranch Restoration Designs . 120660

Figure IS-9

Lower Spring Branch Creek Restoration Design







New Storm-Water Management Improvements.

SLT proposes to install storm water management improvements in and around the headquarters to reduce water accumulation and soil saturation in areas of moderate to heavy public use and to minimize the potential for pollutant discharge into sensitive marsh habitats (Figure IS-11. Proposed Storm Water Management and Figure IS-12. Proposed Water Flow Paths). Improvements would be implemented in three phases, with subsequent phases implemented as needed, depending on the results of the previous phase:

- Redirect Source Flows (Phase I). Reduce the volume of storm water flows that enter the Rush Ranch headquarters by (i) installing notches in the roadside berm north of the entrance gate on the west edge of Grizzly Island Road to re-direct flow into the adjoining pasture, and/or (ii) installing a small, grated box culvert across the entrance road or comparable measures to re-direct flows into the Middle Pasture (as needed).
- Realign Drainage Ditches (Phase II). Construct rock or grass swale along the entrance road
 and west of the corrals to direct flow away from heavy use area, reduce storm water
 accumulation within public access areas, travel corridors and work areas, and minimize
 potential for discharge of pollutants.
- Buffer Strip/Infiltration Area and Pretreatment Constructed Wetland (Phase III). Develop a
 vegetated buffer strip/infiltration basin to capture and filter surface water flows from the
 corrals. Downslope from the buffer strip construct a small pre-treatment wetland to filter
 flows from the drainage ditches described in phase II. The design aims to separate surface
 runoff from the entrance road and gravel areas from nutrient enriched runoff from the
 corrals.

Earth movement for storm drain projects is shown on Table 1-6.

Table 1-6. Estimated Area and Volume for Storm Water Management Projects

FEATURE	Phase	Excavation Area, SF ¹	Excavation Volume, CY [!]	Fill Placement Volume, CY ¹
EXISTING FEATURES				
Unimproved Ditches (approx. 2500 LF)	1	n/a	n/a	n/a
Manure Bin, 12x12 (144 SF)	-	n/a	n/a	n/a
PROPOSED FEATURES				
1. Notch Berms on Road Edge	1	1,307	97	97
2. Rainwater Storage Cistern(s)	1	144	40	40
3. Rock or Grass Swale, Entry Road ²	П	10,000	222	222

 $^{^{1}}$ No grading permit required with < 5000 SF area of impact or < 50 CY excavation or fill.

² Swale volumes based on preliminary design specifications from URS Corps, May 2010.

4. Grade Gravel Lot to Redirect Flow ³	II	0	0	0
5. Subsurface Drain	П	900	100	100
6. Rock or Grass Swale, W of Corral ²	II	2,500	56	56
7. Buffer Strip/Infiltration Area ⁴	III	0	0	0
8. Constructed Pretreatment Wetland ⁵	III	TBD*	TBD*	TBD*
Subtotal Proposed (Features# 1-7)		14,851	515	515
Contingency (10%) ⁶		1,485	52	52
TOTAL PROPOSED (1-7)		16,336	567	567

Source: Area calculations based on GIS estimates by SLT using 2009 USDA-NAIP imagery. Volume based on non-engineered excavation estimates by SLT, unless otherwise noted. NOTES. SF: square feet, LF: Linear feet, CY: cubic yards.

Habitat Restoration and Enhancement Projects

SLT proposes to implement a suite of habitat restoration projects at Rush Ranch to improve connectivity between tidal marsh, active alluvial fan, and terrestrial habitats, and facilitate landward transgression of marsh habitat in response to sea level rise. Cut and fill volumes are summarized in **Table 1-7** below. Complete conceptual restoration designs are presented in **Figure IS-8** and **IS-9**.

Table 1-7. Estimated Cut and Fill Volumes for Habitat Restoration Projects

LOCATION	Excavation -	Fill Placement -	Fill Placement -
	Volume (CY)	On-Site (CY) ⁷	Off-Site (CY)
Goat Island Marsh	17,200	10,100	3,400
Suisun Hill Hollow	4,200	7,900	0
Lower Spring Branch Creek	7,300	1,800	5,500
Upper Spring Branch Creek	0	6	0
TOTAL	28,700	19,800	8,900

Source: ESA-PWA, September 2012, SLT.

Insert Figure IS-11. Proposed Storm Water Management

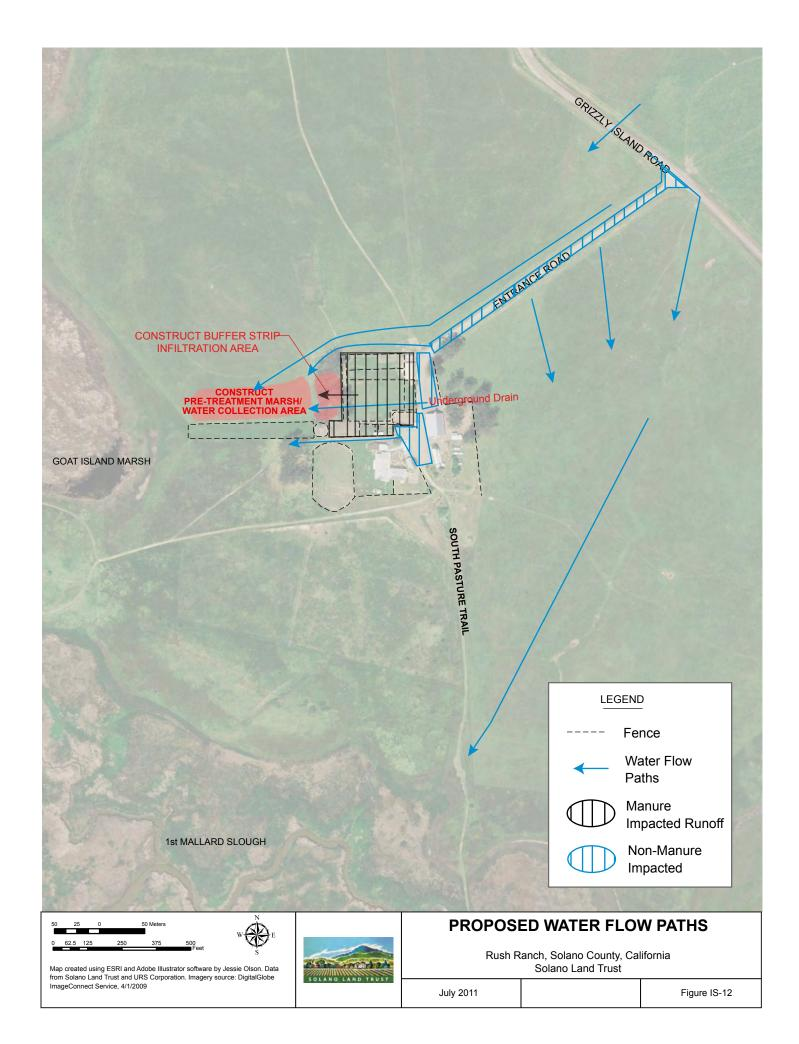
³ Surface grading of All Weather Parking and Multi-Use Area (approximately 59,000 SF/1.35 acres).

⁴ Soil preparation, re-vegetation, & management on approximately 15,000 SF/0.34 acres.

⁵ To be designed according to flow volume after phases I & II, as needed.

⁶ Contingency factor to account for adjustments in final design of various components.

⁷ 3,700 yd.³ from Goat Island Marsh will be disposed on-site at Suisun Hill Hollow



Goat Island Marsh Tidal Restoration Project. The Proposed Project will restore unrestricted tidal flows to Goat Island Marsh, currently a diked, muted marsh with broken tide gates. Proposed actions include excavating a breach in the levee and constructing a tidal channel, lowering the remainder of the perimeter levee, closing the levee portion of the Marsh Trail, expanding marsh ponds, and revegetating the levee excavation site and marsh-terrestrial ecotone (Figure IS-8). A boardwalk would be constructed concurrently with the project to provide alternate public access, as specified above.

Suisun Hill Hollow Enhancement Project. This project would restore hydrologic and hydraulic connectivity between upland, fluvial, and estuarine habitats in Suisun Hill Hollow and Goat Island Marsh, enhance seasonal wetland habitats and reconnect ecological processes between the tidal and fluvial system. Proposed actions include installing off-channel stock water facilities and gates for livestock, installing exclusion fences to protect seasonal wetlands, lowering artificial berms and re-grading impoundments sites to create seasonal wetland complexes, vegetation management actions to encourage native wetland plants and discourage weeds, boardwalks to maintain public access across the site, and working with Solano County to enlarge the culverts under Grizzly Island Road.

Lower Spring Branch Creek Tidal Marsh and Seasonal Wetland Enhancement Project. This project would improve hydrologic and hydraulic connectivity between upland, fluvial, and estuarine habitats along the seasonal creek system and facilitate landward tidal marsh migration as sea level rises. Proposed actions include removing the berm and culverts at the distal end of Spring Branch Creek, regrading channels, berms, and ditches within the project site, grading weed patches to create seasonal wetland depressions, restoring native vegetation, realigning trails and installing a boardwalk to maintain public access, installing a livestock crossing area, and designating service roads to provide vehicle access to the South Pasture from Grizzly Island Road (Figure IS-9).

Upper Spring Branch Creek Seasonal Wetland Enhancement Project. This project will include the erection of additional livestock fences to control livestock access, additional water source development for cattle outside the wetlands area, and the maintenance/repair of the existing spillway and pond to provide sufficient water for wetlands, maintain open water and the existing emergent vegetation suitable to support the currently existing breeding colony of tri-colored blackbirds and future colonization by California Tiger Salamander breeding populations. The Upper Spring Branch project will include only repairs and maintenance activities to existing impoundment features without any grading for wetland creation anywhere in the Secondary Marsh Zone.

SLT will adapt Environmental Commitments and Best Management Practices from the Suisun Marsh Plan Environmental Impact Report, December 2011 during project implementation where appropriate.

New Land Stewardship Actions

Prescribed Fire

Implement prescribed burning in grassland pastures to reduce yellow star thistle, medusahead, and other weeds, decrease RDM and thatch, and reduce competition by non-native species with

native forbs and grasses, and reduce wildfire risk. Prescribed burns will be timed to occur after seed set of native forbs and purple needlegrass and prior to seed set of yellow star thistle and medusahead (generally May).

Proposed Site Uses

The following changes are proposed for site utilization in the coming years. As indicated above, implementation of proposed changes and are contingent on resource availability.

Public Access. Rush Ranch was first opened to the public in 1991. Visitation during the last 20 years has increased steadily from approximately 2,000 annual visitors in 1991 to more than 15,000 in 2010. SLT aims to maintain the volume of visitor use within manageable levels and to minimize visitor use impacts on the sensitive resources at Rush Ranch.

Use Targets. This plan establishes the following target use levels to provide guidelines for SLT to manage the volumes of use, maintain safe and attractive facilities, and adapt to future changes in demand. SLT aims to maintain use levels at events and other visitor activities within the levels indicated on **Table 1-8** below. These levels assume a continuation or small increase over current use levels.

Table 1-8. Anticipated Public Use

Public Use	Facility	Max. #	Frequency	Days	Season
Tours, Classes, & Workshops	Outdoor	< 50	50 d/yr	Any	Year-round
Events, Routine	Multiple	<100	24 d/yr	Any	Year-round
Events, Medium	Multiple	100-300	10 d/yr	W/E	Sp, Su, Fa
Events, Large	Multiple	300-1500	1 d/yr	W/E	Sp, Su, Fa
Multipurpose Room Rental	Nature Ctr.	83	100 d/yr	Any	Year-round
Overnight Quarters Rental	Quarters	4	48 d/yr	Any	Year-round
Picnic Rental	Picnic Area	300	48 d/yr	W/E	Year-round
Overnight Camping (tent)	Picnic Area	40	12 d/yr	W/E	Sp, Su, Fa
Overnight Camping (RV, no hook-up)	Picnic Area	10 RVs	12 d/yr	W/E	Sp, Su, Fa
Staff Use	Facility	Max. #	Frequency	Days	Season
Office Use (staff & volunteers)	Nature Ctr.	3	300 d/yr	Any	Year-round
Laboratory Use (SF Bay NERR)	Nature Ctr.	4	100 d/yr	Any	Year-round
Long-Term Rental/Lease	Facility	Max. #	Frequency	Days	Season
Caretaker Lease	Quarters	3	365 d/yr	Any	Year-round
Commercial Grazing License	Grasslands	~150 AU	Ongoing	Any	Year-round
Corrals, Stallion Barn, & Arena Lease	Corrals etc	10 AUs	Ongoing	Any	Year-round

The largest public event held at the site is the annual Rush Ranch Open House, sponsored by the Rush Ranch Educational Council with the support of SLT, SF Bay NERR, Access Adventure, and numerous other community organizations. SLT works with its partners to ensure all event management practices are implemented during the Rush Ranch Open House. As a community event open to the public, the event is subject to the year-to-year fluctuations in size (Figure IS-13). Maximum attendance peaked at 1400 people in 2010, and has since subsided back to historic levels of between 500-1000 people. SLT anticipates that attendance at the Rush Ranch Open

House will remain within a similar range going forward, and will not exceed 1500 people on a given day. During larger events, participants generally come and go throughout the day, consequently, peak utilization of the ranch during larger events is not likely to exceed 800 people at any one time.

Vehicle traffic for this one-day, day-long event exceeds all other days at Rush Ranch by a wide margin. A well-known family event, many vehicles arrive with multiple occupants. Assuming peak utilization of 800 people at any given time, and using County standards of 4 occupants per vehicle, the estimated maximum vehicle traffic for this event would be 200 vehicles at any given time.

However, as shown below, attendance has stabilized and returned to historic levels in recent years, therefore, vehicle traffic is not likely to attain this level in the foreseeable future, and would rarely if ever be expected to exceed it.

Figure IS-13. Estimated Attendance at Annual Rush Ranch Open House, 1992-2012

New Event Management Procedures

SLT aims to maintain a safe condition for the public at all activities and events. Events at Rush Ranch may require supplemental measures to ensure public health and safety, depending on the duration and size of the event. The present management plan establishes three categories of events at Rush Ranch, based on the anticipated attendance at the event and the existing capacity of the visitor use facilities:

- Events, Routine. Estimated attendance 100 people or less. Routine public safety measures
 and the existing supplemental parking lot and sanitary facilities at Rush Ranch will
 generally be adequate for events of this size.
- Events, Medium. Estimated attendance between 100-300 people. Medium events will generally not require overflow parking in the adjoining pasture nor supplemental sanitary facilities. Supplementary sanitary facilities and public safety measures may be required depending on the event's duration and intensity.

Goat Island Marsh Tidal Restoration Project. The Proposed Project will restore unrestricted tidal flows to Goat Island Marsh, currently a diked, muted marsh with broken tide gates. Proposed actions include excavating a breach in the levee and constructing a tidal channel, lowering the remainder of the perimeter levee, closing the levee portion of the Marsh Trail, expanding marsh ponds, and revegetating the levee excavation site and marsh-terrestrial ecotone (Figure IS-8). A boardwalk would be constructed concurrently with the project to provide alternate public access, as specified above.

Suisun Hill Hollow Enhancement Project. This project would restore hydrologic and hydraulic connectivity between upland, fluvial, and estuarine habitats in Suisun Hill Hollow and Goat Island Marsh, enhance seasonal wetland habitats and reconnect ecological processes between the tidal and fluvial system. Proposed actions include installing off-channel stock water facilities and gates for livestock, installing exclusion fences to protect seasonal wetlands, lowering artificial berms and re-grading impoundments sites to create seasonal wetland complexes, vegetation management actions to encourage native wetland plants and discourage weeds, boardwalks to maintain public access across the site, and working with Solano County to enlarge the culverts under Grizzly Island Road.

Lower Spring Branch Creek Tidal Marsh and Seasonal Wetland Enhancement Project. This project would improve hydrologic and hydraulic connectivity between upland, fluvial, and estuarine habitats along the seasonal creek system and facilitate landward tidal marsh migration as sea level rises. Proposed actions include removing the berm and culverts at the distal end of Spring Branch Creek, regrading channels, berms, and ditches within the project site, grading weed patches to create seasonal wetland depressions, restoring native vegetation, realigning trails and installing a boardwalk to maintain public access, installing a livestock crossing area, and designating service roads to provide vehicle access to the South Pasture from Grizzly Island Road (Figure IS-9).

Upper Spring Branch Creek Seasonal Wetland Enhancement Project. This project will include the erection of additional livestock fences to control livestock access, additional water source development for cattle outside the wetlands area, and the maintenance/repair of the existing spillway and pond to provide sufficient water for wetlands, maintain open water and the existing emergent vegetation suitable to support the currently existing breeding colony of tri-colored blackbirds and future colonization by California Tiger Salamander breeding populations. The Upper Spring Branch project will include only repairs and maintenance activities to existing impoundment features without any grading for wetland creation anywhere in the Secondary Marsh Zone.

SLT will adapt Environmental Commitments and Best Management Practices from the Suisun Marsh Plan Environmental Impact Report, December 2011 during project implementation where appropriate.

New Land Stewardship Actions

Prescribed Fire

Implement prescribed burning in grassland pastures to reduce yellow star thistle, medusahead, and other weeds, decrease RDM and thatch, and reduce competition by non-native species with

native forbs and grasses, and reduce wildfire risk. Prescribed burns will be timed to occur after seed set of native forbs and purple needlegrass and prior to seed set of yellow star thistle and medusahead (generally May).

Proposed Site Uses

The following changes are proposed for site utilization in the coming years. As indicated above, implementation of proposed changes and are contingent on resource availability.

Public Access. Rush Ranch was first opened to the public in 1991. Visitation during the last 20 years has increased steadily from approximately 2,000 annual visitors in 1991 to more than 15,000 in 2010. SLT aims to maintain the volume of visitor use within manageable levels and to minimize visitor use impacts on the sensitive resources at Rush Ranch.

Use Targets. This plan establishes the following target use levels to provide guidelines for SLT to manage the volumes of use, maintain safe and attractive facilities, and adapt to future changes in demand. SLT aims to maintain use levels at events and other visitor activities within the levels indicated on **Table 1-8** below. These levels assume a continuation or small increase over current use levels.

Table 1-8. Anticipated Public Use

Public Use	Facility	Max. #	Frequency	Days	Season
Tours, Classes, & Workshops	Outdoor	< 50	50 d/yr	Any	Year-round
Events, Routine	Multiple	<100	24 d/yr	Any	Year-round
Events, Medium	Multiple	100-300	10 d/yr	W/E	Sp, Su, Fa
Events, Large	Multiple	300-1500	1 d/yr	W/E	Sp, Su, Fa
Multipurpose Room Rental	Nature Ctr.	83	100 d/yr	Any	Year-round
Overnight Quarters Rental	Quarters	4	48 d/yr	Any	Year-round
Picnic Rental	Picnic Area	300	48 d/yr	W/E	Year-round
Overnight Camping (tent)	Picnic Area	40	12 d/yr	W/E	Sp, Su, Fa
Overnight Camping (RV, no hook-up)	Picnic Area	10 RVs	12 d/yr	W/E	Sp, Su, Fa
Staff Use	Facility	Max. #	Frequency	Days	Season
Office Use (staff & volunteers)	Nature Ctr.	3	300 d/yr	Any	Year-round
Laboratory Use (SF Bay NERR)	Nature Ctr.	4	100 d/yr	Any	Year-round
Long-Term Rental/Lease	Facility	Max. #	Frequency	Days	Season
Caretaker Lease	Quarters	3	365 d/yr	Any	Year-round
Commercial Grazing License	Grasslands	~150 AU	Ongoing	Any	Year-round
Corrals, Stallion Barn, & Arena Lease	Corrals etc	10 AUs	Ongoing	Any	Year-round

The largest public event held at the site is the annual Rush Ranch Open House, sponsored by the Rush Ranch Educational Council with the support of SLT, SF Bay NERR, Access Adventure, and numerous other community organizations. SLT works with its partners to ensure all event management practices are implemented during the Rush Ranch Open House. As a community event open to the public, the event is subject to the year-to-year fluctuations in size (Figure IS-13). Maximum attendance peaked at 1400 people in 2010, and has since subsided back to historic levels of between 500-1000 people. SLT anticipates that attendance at the Rush Ranch Open

House will remain within a similar range going forward, and will not exceed 1500 people on a given day. During larger events, participants generally come and go throughout the day, consequently, peak utilization of the ranch during larger events is not likely to exceed 800 people at any one time.

Vehicle traffic for this one-day, day-long event exceeds all other days at Rush Ranch by a wide margin. A well-known family event, many vehicles arrive with multiple occupants. Assuming peak utilization of 800 people at any given time, and using County standards of 4 occupants per vehicle, the estimated maximum vehicle traffic for this event would be 200 vehicles at any given time.

However, as shown below, attendance has stabilized and returned to historic levels in recent years, therefore, vehicle traffic is not likely to attain this level in the foreseeable future, and would rarely if ever be expected to exceed it.

Figure IS-13. Estimated Attendance at Annual Rush Ranch Open House, 1992-2012

New Event Management Procedures

SLT aims to maintain a safe condition for the public at all activities and events. Events at Rush Ranch may require supplemental measures to ensure public health and safety, depending on the duration and size of the event. The present management plan establishes three categories of events at Rush Ranch, based on the anticipated attendance at the event and the existing capacity of the visitor use facilities:

- Events, Routine. Estimated attendance 100 people or less. Routine public safety measures
 and the existing supplemental parking lot and sanitary facilities at Rush Ranch will
 generally be adequate for events of this size.
- Events, Medium. Estimated attendance between 100-300 people. Medium events will generally not require overflow parking in the adjoining pasture nor supplemental sanitary facilities. Supplementary sanitary facilities and public safety measures may be required depending on the event's duration and intensity.

 Events, Large. Estimated attendance between 300-1500 people, with peak utilization of approximately 800 people at any given time. Events of this size will generally use all of the available visitor facilities and require special public safety measures, supplemental sanitary facilities, full use of the supplemental parking area, as well as overflow parking in the adjoining pasture.

Public Safety Measures and Supplemental Facilities during Events. SLT would use the following guidelines to protect public health and safety during SLT-sponsored events at Rush Ranch. SLT will require program partners, and individuals or groups renting facilities at Rush Ranch, to adhere to these guidelines as well. Applicable measures are described below and summarized in Table 1-10.

Table 1-10. Special Measures for Activities and Events

Category (# Attendees)	Notification	Parking Mgmt	Chemical Toilets	Hand-wash Stations	Recycling & Garbage
Tours, Classes, & Workshops (<100)	Not Req'd	Not Req'd	Not Req'd	Not Req'd	Not Req'd
Events, Routine (<100) Events, Medium-	Not Req'd Not	Not Req'd 1-2 Parking	Not Req'd	Not Req'd	Not Req'd As
Size (100-300)	Req'd	Attendants	up to 4	up to 2	Needed
Events, Large (300-1500)	Suisun Fire Protection District	3-4 Parking Attendants	TBD*	TBD*	As Needed

^{*}For Large Events, SLT will work with Solano County to determine chemical toilet requirements will be determined on a case-by-case basis when applying for event permits.

Table 1-11. Parking Attendants by Size of Event

Anticipated Attendance	# Parking Attendants Provided
100-200	1
200-300	2
300-1000	4
1000-1500	5

Traffic and Public Safety

Notification of Public Safety Officials. SLT or the event sponsor would notify Suisun Fire Protection District prior to Large Events.

Overflow Parking. Parking attendants would generally be required only for Medium and Large Events, in accordance with the guidelines in Table 1-11 below.

Traffic Controls on Grizzly Island Road. SLT does not anticipate the need to take traffic control measures (e.g. temporary signs, signals, cones, flaggers) for events proposed herein. Traffic control measures were implemented only once during a combined Travis and Solano County Office of Emergency Services exercise about ten years ago, on account of large vehicles coming and going. Traffic controls were provided in-kind by participating agencies. Additional directional signage and parking cones are also placed as needed.

Sanitation and Public Health

- Permanent Restroom Facilities. The Nature Center's Women's restroom consists of one normal and one ADA compliant stall and two hand-washing sinks. The Nature Center's Men's restroom consists of one ADA compliant stall, one urinal, and one hand-washing sink. These facilities will generally have provided sufficient sanitation services for Routine events (i.e. up to 100 people).
 - Chemical Toilets. SLT will coordinate with Solano County to determine whether
 additional chemical toilets are needed for Medium Events. Additional supplemental
 chemical toilets will be provided in coordination with County requirements during
 Large Events. Additional chemical toilets may also be needed for events that are
 widely dispersed. The supplemental toilets are normally placed within the picnic area.
 - Hand-washing Stations. In addition to the Nature Center's permanent restroom facilities, a double hand-washing sink is located in the picnic area. Another hand-washing sink is available to staff and designated volunteers within the equipment yard. Hands can also be rinsed with faucets below the drinking fountains at the two potable drinking water stations in the picnic area. These hand-washing stations are expected to provide sufficient sanitation for Routine and most Medium Events. SLT will coordinate with Solano County to determine whether additional hand-washing stations are needed for Large Events.
 - Recycling and Garbage. Two large garbage and two large recycling toters are
 permanently located near the equipment yard. They are emptied weekly by the local
 garbage company. Large trash and recycling bins are located in the garden, outside
 the Nature Center, and within the picnic area. Additional trash and recycling bins are
 added as necessary for Medium and Large Events. These are emptied to the toters by
 staff or volunteers during and after Events. Trash generated beyond the toters'
 capacity is bagged and taken to SLT's main office dumpster.
 - Drinking Water. Two potable drinking water fountains are located in the picnic area and one is located in the garden. Five-gallon water jugs are distributed as needed for

Large Events, which is normally one for every additional 300 people over the 300-person Large Event threshold.

- Food Preparation and Service. SLT or event sponsors will obtain required permits and follow Solano County regulations when providing and/or preparing food for events.
- Alcoholic Beverages. SLT or event sponsors will obtain required permits and follow appropriate regulations when providing alcoholic beverages during events.
- *Smoking.* Smoking is always restricted at Rush Ranch and only permitted within ten feet of the picnic area fire pit or under the olive tree in front of the Nature Center.
- Fire Pit. The picnic area fire pit is only used by groups that have reserved the picnic area. It is not used during red-flag days or days or times restricted by the Suisun Fire Protection District or SLT staff.
- Large Tents. The Suisun Fire Protection District Fire Marshall shall be notified, and permits obtained, for large event tents.
- Noise. Activities generating music or noise will maintain noise levels at or below 90 dB within the Visitor Services Area, as measured no more than 100 feet from the source. Noise generating activities will cease by 10 pm.

3.4.3 Consistency With Existing General Plan, Zoning, and Other Applicable Land Use Controls

General Plan and Zoning

General Plan Designations. Rush Ranch is located within the 2008 Solano County General Plan (Figure LU-1), Land Use Designation Areas, as specified below.

- Agricultural Designations: Agriculture.
- Natural Resource Designations: Marsh.

The entire property is located within a designated "Resource Conservation Overlay."

Zoning. Rush Ranch is subject to the following zoning districts:

- Agriculture Suisun Marsh 160 (A- SM -160). Terrestrial portions of Rush Ranch.
- Marsh Preservation District (MP). Tidal marsh portions of Rush Ranch.

Current regulations associated with these districts are specified in Suisun Marsh Local Protection Plan Appendix 6, June 15, 2010. Zoning districts are specified in **Figure IS-2. Assessors Parcels, Zoning, and Public Land Survey**.

Surrounding Properties Zoning and General Plan Designations

Zoning and general plan designations for surrounding properties are shown in Table 1-12 below.

Table 1-12. Zoning And General Plan Designations - Surrounding Areas.

Property	General Plan	Zoning	Land Use
North	Marsh & Agriculture,	Marsh & A-SM	Habitat recense rangeland nublic access
NOTUI	RCO	160	Habitat reserve, rangeland, public access
South	Marsh & Agriculture,	Marsh & A-SM	Habitat recense rangeland nublic access
South	RCO	160	Habitat reserve, rangeland, public access
East	Agriculture, RCO	A-SM 160	Habitat reserve, rangeland, public access
West	Marsh, RCO	Marsh	Habitat reserve, rangeland, public access

Source: Solano County General Plan and Zoning Ordinance

The site is located within the Suisun Marsh Protection Program and the projects encompass both the Primary and Secondary Management Zone. The Facility and Site Utilization Improvements projects, Suisun Hollow and Upper Spring Branch Creek Restoration Projects are located within the Secondary Management Zone; however, Goat Island Marsh and Lower Spring Branch Creek Restoration projects are located within the Primary Management Zone.

The Goat Island restoration project is located landward of the ordinary high water mark of Suisun Slough. If any project activities extend waterward of the ordinary high water mark onto sovereign lands of Suisun slough a lease will be required from California State Lands Commission.

3.4.4 Responsible, Trustee And Agencies With Jurisdiction Over Portions of The Project

The agencies listed below may have jurisdiction over portions of the Project:

Federal Agencies

- US Army Corps of Engineers (Corps)
- US Fish And Wildlife Service (USFWS)
- National Oceanic and Atmospheric Administration (NOAA)
- US Coast Guard (USCG)
- US Bureau of Reclamation (USBR)
- National Marine Fisheries Service (NMFS)

State Agencies

- California Department of Fish and Wildlife (CDFW)
- California Department of Public Health (CDPH)
- California State Lands Commission (CSLC)

^{*} RCO: Resource Conservation Overlay.

- State Historical Preservation Office (SHPO)
- State Water Resources Control Board (SWRCB)

Regional Agencies

- San Francisco Bay Conservation and Development Commission (BCDC)
- Regional Water Quality Control Board -- San Francisco Bay Region (SFBRWQCB)
- Bay Area Air Quality Management District (BAAQMD)
- Delta Stewardship Council

Local Agencies

- Solano County Department of Resource Management,
- Building and Safety Services Division
- Environmental Health Services Division
- Parks and Recreation Division
- Planning Services Division
- Public Works Division
- Solano County Agricultural Commissioner
- Solano County Mosquito Abatement District (SCMAD)
- Suisun Fire Protection District
- Suisun Resource Conservation District (Suisun RCD)

4 AFFECTED ENVIRONMENT, ENVIRONMENTAL CONSEQUENCES AND AVOIDANCE, MINIMIZATION AND/OR PROTECTION MEASURES

This chapter discusses the potential for adverse impacts on the environment. Where the potential for adverse impacts exist, the report discusses the affected environment, the level of potential impact on the affected environment and methods to avoid, minimize or mitigate for potential impacts to the affected environment.

Findings of SIGNIFICANT IMPACT

Based on the Initial Study, Part I as well as other information reviewed by the Department of Resource Management, the project does not have the potential for significant impacts to any environmental resources.

Findings of LESS THAN SIGNIFICANT IMPACT Due to Mitigation Measures Incorporated Into the Project

Based on the Initial Study, Part I as well as other information reviewed by the Department of Resource Management, the following environmental resources were considered and the potential for significant impacts were reduced to less than significant due to mitigation measures incorporated into the project. A detailed discussion of the potential adverse effects on environmental resources is provided below:

_	Biological Resources Cultural Resources Geology & Soil Hazards & Hazardous Materials Recreation		Hydrology Quality Noise Public Service		Water
Findings of LESS THAN SIGN	IIFICANT IMPACT				
of Resource Management, potential for impact is considered.	art I as well as the review of the Propose the following environmental resources dered to be less than significant. A details ental resources is provided below:	s we	re considere	d aı	nd the
_	Aesthetics Mineral Resources Utilities & Service System	_	air Quality Transporation	& Т	raffic

Findings of NO IMPACT

Based on the Initial Study, Part I as well a	s th	e review of the	Proposed Project by the Department			
of Resource Management, the following	ng e	environmental	resources were considered but no			
potential for adverse impacts to these re	esou	ırces were idei	ntified. A discussion of the no impact			
finding on environmental resources is provided below:						
☐ Agriculture Resource	&	Forest	Population & Housing			

4.1 Aesthetics

Wou	ld the project	Significant Impact	Less Than Significant Impact With Mitigation	Less Than Significant Impact	No Impact
a.	Have a substantial adverse effect on a scenic vista?				
b.	Substantially damage scenic resources, including, but not limited to, trees, rock out-croppings, and historic buildings within a state scenic highway?				
C.	Substantially degrade the existing visual character or quality of the site and its surroundings?				
d.	Create a new source of substantial light or glare that would adversely affect day or nighttime views in the area?				
e.	Increase the amount of shading on public open space (e.g. parks, plazas, and/or school yards)?				

4.1.1 Setting

The existing Rush Ranch Open Space Preserve is located in a rural area of unincorporated Solano County, approximately 1.5 miles south of Suisun City along Grizzly Island Road. The Solano County General Plan (November 2008) includes a policy designed to protect the visual character of designated scenic roadways in the County.⁸ According to the General Plan, Grizzly Island Road is

⁸ County of Solano, *Solano County General Plan*, November 2008, Chapter 4 Resources, Policy RS.P-37, page RS-37.

designated as a county Scenic Roadway.⁹ According to the State's Scenic Highways and Historic Parkways, there are no officially designated State Scenic Highways in Solano County, and no eligible scenic highways in the project vicinity.¹⁰

The positive or negative value attached to changes in visual character is largely subjective. Rather than placing a judgment that the change is positive or negative, the analysis focuses on the extent to which change would occur, and whether the resulting views and visual character would be substantially different from the views and visual character that exist currently.

4.1.2 Discussion

a. The Proposed Project would involve habitat restoration, weed management, trails, improvements to the existing headquarters, and event management. Weed management methods would include prescribed burning, which would generally occur in May. This would temporarily alter the appearance of burned areas until the next growing season, starting in the following autumn. Improvements at headquarters would involve construction of several structures, but these project structures would be small, and none would exceed the height of the existing structures on the site, which include windmills and a wind turbine. None of the project structures would be visually obtrusive or appear to be bulkier or more massive than existing structures. The project structures would set back approximately 1,000 feet or more from Grizzly Island Road, and none of the project structures would substantially intrude into scenic vistas.

The habitat restoration and enhancement projects would not substantially alter the naturalistic, water-oriented visual character of the restoration areas, and would not substantially adversely affect scenic vistas. Upon completion of restoration, the appearance of the restoration sites would be enhanced and more natural looking than under existing conditions. The Goat Island and Lower Spring Branch projects involve tidal marsh habitat restoration, and would therefore incorporate the Visual and Aesthetic BMPs described in the SMP EIR Environmental Commitments (Appendix B) during project construction. This impact would be *less than significant*.

b. There are no designated or eligible State Scenic Highways in the Project vicinity, although Grizzly Island Road is designated as a county Scenic Roadway. No rock outcroppings that would be adversely impacted by the Proposed Project. It is possible that one large eucalyptus tree would be removed for the expanded parking in the headquarters area. A number of similar trees would remain and these trees are not prominent in views from the road, therefore this loss would be considered less than significant. The habitat restoration and enhancement projects would not alter the scenic resources of the site and may increase the scenic value of the site by returning the

⁹ County of Solano, *Solano County General Plan*, November 2008, Chapter 4 Resources, Figure RS-5, Scenic Roadways, page RS-39.

¹⁰ California Scenic Highway Mapping System website, accessed 17 December 2012. Available on the internet at: http://www.dot.ca.gov/hq/LandArch/scenic_highways/index.htm.

restored/enhanced areas to a more natural setting. The project site has scenic value, and this would not be substantially affected by any of the components of the Proposed Project. Thus, the Proposed Project would not damage scenic resources within a state scenic highway. Therefore, the impact would be *less than significant*.

- c. The project site is surrounded by sloughs on the north, west, and south boundary, with private hunting clubs and state run wildlife reserves across the channel. The site is bounded by private rangeland to the east. The Proposed Project would conduct prescribed burning that would temporarily alter the appearance of upland areas, and construct structures including windmills and temporary sheds. The additional structures would be at the existing headquarters area. The habitat restoration and enhancement projects would restore marshes and creeks, which would not adversely affect visual quality. The Goat Island and Lower Spring Branch projects involve tidal marsh habitat restoration, and would therefore incorporate the Visual and Aesthetic BMPs described in the SMP EIR Environmental Commitments (Appendix B) during project construction. None of these Project components would substantially alter the existing rural visual character of the project site or its surroundings. Therefore, the Project would not substantially degrade the existing visual character or quality of the site and its surroundings. The impact on visual character would be *less than significant*.
- d. None of the Proposed Project components would create substantial sources of light or glare. Night lighting at the headquarters area after construction of Project additions would not be different than existing night lighting. There would be *no impact* on light and glare.
- e. The project structures would be constructed at the existing headquarters, and none of the project structures would be large or cast substantial amounts of shade. The Project would not increase shading on public open space or on adjacent properties. There would be *no impact* of shading on public open space.

4.2 Agricultural and Forest Resources

imp sigr age Eva	ecklist Items: In determining whether pacts to agricultural resources are nificant environmental effects, lead encies may refer to the California Land luation and Site Assessment Model 97) prepared by the California Dept. of	Significant Impact	Less Than Significant Impact With Mitigation	Less Than Significant Impact	No Impact
in a farr imp tim effe info of the pro the	asservation as an optional model to use assessing impacts on agriculture and mland. In determining whether pacts to forest resources, including berland, are significant environmental ects, lead agencies may refer to primation compiled by the California partment of Forestry and Fire tection regarding the State's inventory forest land, including the Forest and age Assessment Project and the estry Legacy Assessment Project, and est carbon measurement methodology vided in Forest Protocols adopted by California Air Resources Board. And the project:				
a.	Convert Prime Farmland, Unique Farmland, or Farmland of Statewide Importance (Farmland), as shown on the maps prepared pursuant to the Farmland Mapping and Monitoring Program of the California Resources Agency, to non-agricultural use?				
b.	Conflict with existing zoning for agricultural use, or a Williamson Act contract?				
C.	Conflict with existing zoning for, or cause rezoning of, forest land (as defined in Public Resources Code Section 12220(g)), timberland (as defined in Public Resources Code Section 4526), or timberland zoned Timberland Production (as defined				

	by Government Code Section 51104(g))?		
d.	Result in the loss of forest land or conversion of forest land to a non-forest use?		
e.	Involve other changes in the existing environment which, due to their location or nature, could result in conversion of Farmland to nonagricultural use or conversion of forest land to non-forest use?		

4.2.1 Setting

The property is designated "Other Land or Grazing Land" pursuant to the Department of Conservation Farmland and Mapping Program. The grasslands at the Rush Ranch Open Space Preserve are licensed to a private rancher for commercial livestock production and for habitat maintenance.

The property is enrolled in the Williamson Act under Land Conservation Agreement Active Contract #00001221. None of the property is designated Prime Farmland, Farmland of Statewide Importance or Unique Farmland according to the Department of Conservation Farmland Mapping Program. There are no forest resources on the project site, and the site is not zoned as forest land or timberland.

4.2.2 Discussion

- a. The Proposed Project would not convert lands designated Prime Farmland, Statewide Importance or Unique Farmland according to the Department of Conservation Farmland Mapping Program. *No impacts* are anticipated. The Proposed Project would continue the grazing use of the grassland portion
- b. Rush Ranch has obtained a land use permit in 1990. As noted above, the upland portion of the project site is in the Agriculture Suisun Marsh -160 (A-SM-160) use district. The entire site is subject to a Williamson Act contract. As discussed in 2.10.b Land Use and Planning, the various components of the Proposed Project are consistent with the agricultural zoning of the upland portion of the site. None of the project components would conflict with the existing Williamson Act contract, which requires that the site be maintained in agricultural use. Therefore, there would be *no impact* on agricultural zoning and Williamson Act contracts.
- c. The Project site is not zoned as forest land or timberland, and there would be no conflict with forest or timberland zoning. There would be **no impact**.

- d. There is no forest land on the Project site, and the Project would not result in the loss or conversion of forest land. There would be *no impact*.
- e. Suisun Hill Hollow and Upper Spring Branch Creek currently contain impoundments used for providing stock water to cattle. The proposed habitat restoration projects at Suisun Hill Hollow and Upper Spring Branch Creek call for the exclusion of livestock grazing and stock water use within the habitat restoration project sites. The total exclusion area would be less than 1% of the area currently licensed for livestock grazing, therefore, the projects would have a minimal impact on grazing land availability. However, the use of surrounding uplands depends on the availability of reliable stock water. The conceptual designs for the habitat restoration projects currently include features to facilitate the provision of stock water from within the project sites to the surrounding upland areas. These features need to be maintained in a functional and reliable state throughout the life of the habitat restoration projects in order for grazing to remain viable in the surrounding uplands pastures. Mitigation measure AG-1 would prevent the conversion of existing grazing land to nonagricultural use. With this mitigation measure in place, the impact to agricultural land would be *less than significant with mitigation incorporated*.

Mitigation Measure AG-1

Prior to construction of habitat restoration projects at Suisun Hill Hollow and Upper Spring Branch Creek, stock water improvements shall be installed and tested for reliability to provide for livestock grazing in the surrounding upland pastures. Stock water improvements shall be kept in a functional condition throughout the life of the project as needed for maintenance of a viable grazing operation. Source water for the stock water improvements may be obtained from within the project sites. At Suisun Hill Hollow, stock water improvements shall be implemented in accordance with **Mitigation Measure Bio-3**.

Lower Spring Branch Creek is currently fenced and livestock grazing is generally excluded. The proposed habitat restoration project at Lower Spring Branch Creek calls for the removal of a berm and unpaved ranch road currently used for transporting cattle between upland pastures. The conceptual design for the habitat restoration project includes features for transporting cattle across the restored project site. Livestock use of these upland pastures would require ongoing maintenance of livestock corridors throughout the life of the project. Mitigation Measure AG-2 would prevent the loss of livestock transport across the project site and resulting conversion of existing grazing land to nonagricultural use. With this mitigation measure in place, the impact to agricultural land would be *less than significant with mitigation incorporated*.

Mitigation Measure AG-2

Habitat restoration at Lower Spring Branch Creek shall include a safe and reliable corridor for the efficient transport of livestock across the project site that is compatible with the proposed restoration goals, which shall be maintained throughout the life of the project.

4.3 Air Quality

Che	ecklist Items: Would the project	Significant Impact	Less Than Significant Impact With Mitigation	Less Than Significant Impact	No Impact
a.	Conflict with or obstruct implementation of the applicable air quality plan?				
b.	Violate any air quality standard or contribute substantially to an existing or projected air quality violation?				
C.	Result in a cumulatively considerable net increase of any criteria pollutant for which the project region is classified as non-attainment under an applicable federal or state ambient air quality standard (including releasing emissions that exceed quantitative thresholds for ozone precursors)?				
d.	Expose sensitive receptors to substantial pollutant concentrations?				
e.	Create objectionable odors affecting a substantial number of people?				

4.3.1 Setting

The Proposed Project is located in the San Francisco Bay Area Air Basin (Air Basin). Air quality in the Air Basin is regulated by the Bay Area Air Quality Management District (BAAQMD), in conjunction with the U.S. Environmental Protection Agency and the California Air Resources Board.

Air pollution is directly related to a region's topography, climate, and meteorology. These attributes of the Air Basin and the project area are described below.

Topography

The San Francisco Bay and Pacific Ocean lie to the west of the Air Basin and to the east are the Sacramento and Central valleys. The Air Basin consists of varying terrain, including coastal mountain ranges, inland valleys, and bays. In its efforts to understand more completely the

varying climatological and topographical conditions that affect air pollution potential, the BAAQMD has identified 11 climatological subregions within the Air Basin. The project site is located within the Carquinez Strait subregion that contains the only sea-level gap between the San Francisco Bay and the Central Valley. The subregion includes the lowlands bordering the strait to the north and south, and includes the area adjoining Suisun Bay and the western part of the Sacramento-San Joaquin Delta as far east as Bethel Island. The subregion extends from Rodeo in the southwest and Vallejo in the northwest to Fairfield in the northeast and Brentwood in the southeast.

Climate and Meteorology

In general, the climate in the project area includes hot, dry summers and cool, rainy winters.

Wind Speed and Direction

Wind speed and direction play an important role in dispersion and transport of air pollutants. Wind at the surface and aloft can disperse pollution by vertical mixing of an air mass and by transporting it to other locations.

Westerly winds prevail in the Carquinez Strait, particularly during the summer and fall months when offshore high pressure coupled with low pressure in the Central Valley causes marine air to flow eastward. The wind is strongest in the afternoon, with speeds of 15 to 20 miles per hour (mph). Annual average wind speeds in the subregion are 8 to 10 mph. Occasionally, in the summer and fall months, atmospheric conditions cause easterly winds. Airflow from the east usually contains more pollutants than the cleaner marine air from the west. This can cause elevated pollutant levels in the central Bay Area via the Carquinez Strait. These high-pressure periods are usually accompanied by low wind speeds, shallow mixing depths, higher temperatures, and little or no rainfall.

Many industrial facilities (e.g., chemical plants and refineries) are located along the Carquinez Strait. While the strong afternoon winds typically mitigate the potential for pollution in this area, certain atmospheric and industrial conditions can result in short-term pollution episodes and emissions of unpleasant odors. Receptors downwind of these facilities could suffer more long-term exposure to air contaminants than individuals elsewhere.

Areas of the subregion that are traversed by major roadways (e.g., Interstate 80) also may be subject to higher local concentrations of carbon monoxide and particulate matter and to certain toxic air contaminants.

Temperatures

Temperature and solar radiation are particularly important in the chemistry of ozone formation. Ozone is formed in a photochemical reaction requiring sunlight. Generally, the higher the temperature, the more ozone formed, since reaction rates increase with temperature. However, extremely hot temperatures can "lift" or "break" the inversion layer, which is discussed in the next section.

In the project area, the average maximum temperature is around 90 degrees Fahrenheit during the summer, and the average minimum temperature is around 40 degrees Fahrenheit during the winter.

Pollutants

Criteria Pollutants

Criteria pollutants are air pollutants regulated by the Federal Clean Air Act and the California Clean Air Act. Below are descriptions of criteria pollutants of concern in the Air Basin.

Ozone (O_3)

Ozone, the main component of photochemical smog, is primarily a summer and fall pollution problem. Ozone is not emitted directly into the air, but is formed through a complex series of chemical reactions involving other compounds that are directly emitted. These directly emitted pollutants (also known as ozone precursors) include reactive organic gases (ROG) and nitrogen oxides (NOX). The principal sources of ROG and NOX are the combustion of fuels and the evaporation of solvents, paints, and fuels. Motor vehicles are often the major generator of ozone precursors. The time required for ozone formation allows the reacting compounds to spread over a large area, producing a regional pollution problem. Ozone problems are the cumulative result of regional development patterns rather than the result of a few significant emission sources. Depending on meteorological conditions, ozone precursors can be transported well away from the source area before ozone concentrations peak.

While ozone in the upper atmosphere protects the earth from harmful ultraviolet radiation, high concentrations of ground-level ozone can adversely affect the human respiratory system. Many respiratory ailments, as well as cardiovascular disease, are aggravated by exposure to high ozone levels. Ozone also damages natural ecosystems such as forests and foothill communities, and damages agricultural crops and some man-made materials, such as rubber, paint, and plastics. Short-term exposure to ozone can irritate the eyes and cause constriction of the airways. In addition to causing shortness of breath, ozone can aggravate existing respiratory diseases such as asthma, bronchitis, and emphysema. The Air Basin is nonattainment for federal and state ozone standards.

Carbon Monoxide (CO)

Carbon monoxide (CO) is an odorless, colorless gas that is formed by the incomplete combustion of fuels. Ambient carbon monoxide concentrations normally are considered a local effect and typically correspond closely to the spatial and temporal distributions of vehicular traffic. Wind speed and atmospheric mixing influence carbon monoxide concentrations. Under inversion conditions, carbon monoxide concentrations may be distributed more uniformly over an area, out some distance from vehicular sources.

Carbon monoxide binds strongly to hemoglobin, the oxygen-carrying protein in blood, and thus reduces the blood's capacity for carrying oxygen to the heart, brain, and other parts of the body. At high concentrations, CO can cause heart difficulties, impair mental abilities, and result in death.

Carbon monoxide concentrations have declined dramatically in California because of cleaner burning motor vehicles and motor vehicle fuels. Carbon monoxide concentrations are expected to continue declining because of the steady retirement of older, more polluting vehicles from the mix of vehicles on the road network. The Air Basin is in attainment for federal and state CO standards.

Nitrogen Dioxide (NO₂)

The major sources of nitrogen dioxide (NO^2), essential to the formation of photochemical smog, are vehicular, residential, and industrial fuel combustion. NO_2 is the "whiskey brown" colored gas evident during periods of heavy air pollution. NO_2 increases respiratory disease and irritation and may reduce resistance to certain infections. The standard for NO_2 is being met in the Bay Area Air Basin, and BAAQMD does not expect that the standard will be exceeded in the near future.

Suspended Particulate Matter (PM₁₀ and PM_{2.5})

 PM_{10} and $PM_{2.5}$ consist of particulate matter that is 10 microns or less in diameter and 2.5 microns or less in diameter, respectively. (A micron is one-millionth of a meter.) $PM_{2.5}$ is a subset of PM_{10} and, therefore, is incorporated by reference in any mention of PM_{10} . One common source of PM_{10} is diesel emissions. Traffic generates PM_{10} and $PM_{2.5}$ emissions through entrainment of dust and dirt particles that settle onto roadways and parking lots. PM_{10} also is emitted by burning wood in residential wood stoves and fireplaces, and from open agricultural burning. PM_{10} can remain in the atmosphere for up to seven days before gravitational settling, rainout, and washout remove it.

Acute and chronic health effects associated with high particulate levels include the aggravation of chronic respiratory diseases; heart and lung disease; and coughing, bronchitis, and respiratory illnesses in children. Recent mortality studies have shown a statistically significant, direct association between mortality and daily concentrations of particulate matter in the air. Additional effects include reduced visibility and soiling of buildings. State standards for PM_{10} and $PM_{2.5}$ are periodically exceeded in the Air Basin.

Sulfur Dioxide (SO₂)

Sulfur dioxide is a colorless acid gas with a strong odor. It can damage materials and it can produce adverse health effects at high concentrations. It is produced by the combustion of sulfur-containing fuels, such as oil, coal, and diesel. Sulfur dioxide can irritate lung tissue and increase the risk of acute and chronic respiratory disease. The standard for SO_2 is being met in the Air Basin; BAAQMD does not expect that the standard will be exceeded in the near future.

Air Quality Monitoring Data

The BAAQMD operates a regional monitoring network for ambient concentrations of criteria air pollutants. Criteria air pollutants are regulated by developing human health-based and/or environmentally based criteria (science-based guidelines) for setting permissible levels (National Ambient Air Quality Standards). The criteria pollutants are particle pollution (often referred to as particulate matter), ground-level ozone, carbon monoxide, sulfur oxides, nitrogen oxides, and lead. These pollutants can harm your health and the environment, and cause property damage. California also regulates criteria air pollutants with California Ambient Air Quality Standards, which are generally equal to, but in some cases are more restrictive than, the national standards.

Currently, the criteria pollutants of most concern in the San Francisco Bay Area are ozone and particulate matter. Nearby monitoring stations closest to the project site include the Chadbourne Road Station in Fairfield for ozone, the Merchant Street Station in Vacaville for PM10 and the 304 Tuolumne Street Station in Vallejo for PM2.5, CO and NO2. **Table AQ-1** summarizes violations for the most recent three years of data for these air-monitoring stations. The data show a limited

number of daily violations related to State and federal ozone standards, and the federal $PM_{2.5}$ standard.

Table Aq-1: Air Quality Data Summary, Suisun, Ca, 2009 - 2011

Pollutant	Standard	Days Standard Exceeded			
		2009	2010	2011	
Ozone	State 1–Hour	2	1	0	
Ozone	Federal 8–Hour	2	2	1	
Ozone	State 8–Hour	5	3	3	
PM ₁₀	Federal 24–Hour	0	0	0	
PM ₁₀	State 24–Hour	0	ID*	0	
PM _{2.5}	Federal 24–Hour	5	0	6	
Carbon	State/Federal	0	0	0	
Monoxide	8–Hour				
Nitrogen	State 1–Hour	0	0	0	
Dioxide					

Source: California Air Resources Board, Aerometric Data Analysis and Management (ADAM), 2013.

Notes: PM10 data are from the Merchant Street Station in Vacaville, ozone data are from the Chadbourne Road Station in Fairfield, and PM2.5, NO₂, and CO data are from the 304 Tuolumne Street Station in Vallejo.

The Bay Area is currently designated "nonattainment" for the State and federal 8-hour ozone standards, the federal 24-hour PM2.5 standard, and the state standards for PM10, annual PM2.5, and 1-hour ozone. The Bay Area is designated "attainment" or "unclassified" with respect to the other ambient air quality standards.

Sensitive Receptors

People that are more susceptible to the effects of air pollution than the general population at large include children, elderly, and those that suffer from certain illnesses or disabilities. Therefore, schools, convalescent homes, and hospitals are considered to be sensitive receptors to air pollution. Residential areas are considered sensitive to poor air quality because people usually stay home for extended periods of time, which results in greater exposure to localized air pollutants. There are no residences or other sensitive receptors in close proximity to the construction areas for the Proposed Project. Project construction would be at least 6,000 feet from the nearest residences.

Regulatory Framework

Criteria Pollutants

The BAAQMD monitors and regulates air quality pursuant to the Federal Clean Air Act, as amended, and the 1988 California Clean Air Act. The BAAQMD adopts and enforces controls on stationary sources of air pollutants through its permit and inspection programs. Other District

^{*} Insufficient Data

responsibilities include monitoring air quality, preparation of clean air plans, and responding to citizen air quality complaints.

Air Quality Significance Criteria

In 1999, the BAAQMD adopted the BAAQMD CEQA Guidelines to assist lead agencies with CEQA impact analyses (BAAQMD, 1999). The guidelines were revised in 2010, and included new impact significance thresholds; however, the BAAQMD's 2010 significance thresholds were challenged in a lawsuit, and are still in litigation as of May 2014.

In May 2012, the BAAQMD updated its CEQA Air Quality Guidelines to include no reference of the BAAQMD's adopted 2010 thresholds to comply with the court's order (BAAQMD, 2012). The revised 2012 guidelines indicate that lead agencies should examine substantial evidence in determining appropriate air quality thresholds, and identify the BAAQMD's 1999 Thresholds of Significance (BAAQMD, 1999) as a source of information for thresholds of significance. In reviewing the basis for the BAAQMD 1999 Thresholds, the lead agency has found that the BAAQMD daily thresholds were based on the federal limits in the New Source Review (NSR) standards. Congress established the New Source Review (NSR) permitting program as part of the 1977 Clean Air Act Amendments. NSR is a preconstruction permitting program that serves two important purposes.

- First, it ensures that air quality is not significantly degraded from the addition of new and modified factories, industrial boilers and power plants. In areas with unhealthy air, NSR assures that new emissions do not slow progress toward cleaner air. In areas with clean air, especially pristine areas like national parks, NSR assures that new emissions do not significantly worsen air quality.
- Second, the NSR program assures people that any large new or modified industrial source in their neighborhoods will be as clean as possible, and that advances in pollution control occur concurrently with industrial expansion.

Thus, the BAAQMD 1999 Thresholds were based on New Source Review levels appropriate for the background air quality in the air basin and they have been used for more than a decade on a variety of projects without any major controversy about their appropriateness. Given this information, the lead agency has determined that the BAAQMD's 1999 Thresholds of Significance are supported by substantial evidence and therefore can be used as significance thresholds for this project. The 1999 BAAQMD CEQA Guidelines do not require quantification of construction emissions and comparison to thresholds, but instead rely upon inclusion of feasible control measures for PM10 (fugitive dust). Operational impacts will be compared to the 1999 BAAQMD significance thresholds for operational impacts.

4.3.2 Discussion

a. The Bay Area is currently designated as a nonattainment area for State and federal ozone standards, for the State particulate matter (PM10 and PM2.5) standards, and the national 24-hour PM2.5 standard. As required by federal and State air quality laws, the Bay Area 2010 Clean Air Plan (2010 CAP) has been prepared to address ozone and particulate matter (mainly PM2.5) nonattainment issues, air toxics, and GHG. The 2010 CAP includes stationary and mobile source control strategies, transportation control measures, land use and local impact measures, and

energy and climate measures to be implemented through BAAQMD regulations incentive programs, and programs in cooperation with the Metropolitan Transportation Commission (MTC), local governments, transit agencies, and others. The BAAQMD implements a number of regulations and programs to reduce PM10 emissions; however, no PM10 plan has been prepared nor is one currently required under State air quality planning law.

A project would be judged to conflict with or obstruct implementation of the regional air quality plan if it would be inconsistent with the growth assumptions, in terms of population, employment, or regional growth in vehicle miles traveled. While the Proposed Project would result in minor increase in use of Rush Ranch, the increase in vehicle miles travelled would not be substantial. Thus, the Proposed Project would not be a conflict with the growth assumptions made in the preparation of these air quality plans nor obstruct implementation of any of the proposed control measures contained in these air quality plans. Therefore this impact would be **Less than Significant**.

b, c. Air quality impacts are generally associated with both construction and operation of a project. BAAQMD regulations applicable to the construction of the project relate to portable equipment (e.g., gasoline- or diesel-powered engines used for power generation, pumps, compressors, and cranes), architectural coatings, fugitive dust, and paving materials. Project operations would need to comply with BAAQMD regulations and allowed prescription burn days, including agricultural burning regulations (for the proposed prescribed burns of the grassland pastures to eliminate non-native species. Therefore this impact would be *Less than Significant*.

Construction Impacts

The main Project-related construction activities affecting air quality would include excavation of 34,000 cubic yards (CY) for the restoration projects and 567 CY of excavation for the storm water management construction. Site preparation includes activities such as general land clearing and grubbing. Trenching activities include cut and fill operations, soil compaction, and grading. The emissions generated from these construction activities include dust (including PM10 and PM2.5), primarily from "fugitive" sources. Fugitive dust could cause or contribute to exceedances of the State PM10 standard during project construction.

Construction of the Project would generate short-term emissions of criteria pollutants, including particulate matter and equipment exhaust emissions. The 2012 BAAQMD CEQA air quality guidelines identify basic construction mitigation measures. Implementation of Mitigation Measure AQ-1, which includes the basic mitigation measures identified in the 2012 BAAQMD CEQA air quality guidelines, would ensure that short-term construction impacts of both the Project and the associated wetlands projects would be reduced to *less than significant* levels.

Mitigation Measure AQ-1

The Applicant shall require its construction contractor to implement a dust control plan that shall include the following Basic Construction Mitigation Measures as recommended by the BAAQMD:

- All exposed surfaces (e.g., parking areas, staging areas, soil piles, graded areas, and unpaved access roads) shall be watered two times per day.
- All haul trucks transporting soil, sand, or other loose material off-site shall be covered.

- All visible mud or dirt track-out onto adjacent public roads shall be removed using wet power vacuum street sweepers at least once per day. The use of dry power sweeping is prohibited.
- All vehicle speeds on unpaved roads shall be limited to 15 mph.
- All roadways, driveways, and sidewalks to be paved shall be completed as soon as possible. Building pads shall be laid as soon as possible after grading unless seeding or soil binders are used.
- Idling times shall be minimized either by shutting equipment off when not in use or reducing the maximum idling time to 5 minutes (as required by the California airborne toxics control measure Title 13, Section 2485 of California Code of Regulations [CCR]). Clear signage shall be provided for construction workers at all access points.
- All construction equipment shall be maintained and properly tuned in accordance with manufacturer's specifications. All equipment shall be checked by a certified visible emissions evaluator.
- A sign with the telephone number and person to contact at the lead agency regarding dust complaints shall be posted in a publically visible location. This person shall respond and take corrective action within 48 hours. The BAAQMD's phone number shall also be visible to ensure compliance with applicable regulations.

Implementation of Mitigation Measure AQ-1 identified above would ensure that construction impacts would be less than significant.

The 1999 BAAQMD CEQA Guidelines state that for any project that does not individually have significant air quality impacts, the determination of a significant cumulative impact can be determined based on consistency of the project with the local general plan and of the general plan with the regional air quality plan. As disclosed in this air quality analysis, with mitigation, the Proposed Project would not result in individual significant air quality impacts. Therefore, the Project would not generate cumulatively considerable air emissions and the cumulative impact would be *less than significant*.

Operational Impacts

With respect to the operational-phase of the project, increased emissions would be generated primarily from vehicle trips to the project site. A conservative scenario was developed to estimate the increase in project trips on an average day and year. The scenario estimated an increase of up to 468 vehicles per day and 17,079 vehicles per year, based on existing levels of 15,000 visitors per year and the maximum public use and frequency for each of the anticipated public uses identified in Table 1-8 of the project description. The actual daily maximum would not increase because the once a year large event would continue to attract 300 to 1,500 visitors as it has in past years. The BAAQMD generally recommends a detailed air quality analysis for projects generating more than 2,000 vehicle trips per day. Regardless, an air quality analysis has been conducted (the results are presented below) to determine whether the Proposed Project would exceed the significance criteria identified in the BAAQMD CEQA Guidelines.

The Thresholds of Significance from the 1999 BAAQMD CEQA Guidelines for project operations are:

- Reactive Organic Gases (ROG) 80 lbs/day
- Nitrogen Oxides (NOX) 80 lbs/day
- Respirable Particulates (PM10) 80 lbs/day

Table AQ-2 shows project related emissions from maximum average operations as described above. No substantial increases in area source emissions are included in the project description so increases in area emissions are not included in the estimates in Table AQ-2. Because the Proposed Project would not exceed BAAQMD thresholds for daily vehicular, operational impacts would be considered *less than significant*.

Table AQ-2: Criteria Air Pollutant Emissions from Maximum Average Operations

Emissions	Criteria Air Pollutants (Pounds Per Day)			
LITHSSIOTIS	ROG	СО	NO _X	PM ₁₀
Operational (Vehicular) Emission Estimates	3	90	10	<1
Total Project Emissions - Year 2014	3	90	10	<1
BAAQMD Thresholds	80	550	80	80
Significant Impact?	No	No	No	No

Assumptions included an average of 468 new vehicles per day (maximum users and frequency for all anticipated public uses). EMFAC 2011 2013 emission rates were conservatively used with a roundtrip distance of 60 miles.

Source: RCH Group 2013

d. Given the proposed use of the site, operation of the Proposed Project would not expose sensitive receptors to substantial concentrations of pollutants. Toxic air contaminants (TACs) would be generated by the use of diesel fueled construction equipment. Diesel emissions can be carcinogenic over long exposure durations (generally 30-year and 70-year timeframes are modeled). However, the nearest residences would be at least 6,000 feet from the construction emissions and the construction period would only be approximately two months. Therefore, impacts on sensitive receptors would be *less than significant*.

The Proposed Project also would include prescribed burning in grassland pastures for the biological reasons discussed in the project description. BAAQMD approval would be required for any prescribed burning proposed by the project. No prescribed burning would be allowed without the approval of BAAQMD. The Project would be required to comply with BAAQMD Regulation 5 Open Burning, Section 401.15 Wildlife Vegetation Management. These regulations require the development of a Smoke Management Plan (including an acreage allocation that can be burned) that must be approved by the BAAQMD Air Pollution Control Officer (APCO). All details of the prescribed burn require coordination with the BAAQMD meteorologists on the days immediately prior to the prescribed burn and on the day of the prescribed burn. Prescribed burning is only allowed on a permissive burn day. Compliance with BAAQMD regulations and coordination of the burn day and the acreage allowed for burning would reduce the impact of prescribed burning (proposed by the project) to a level that is **less than significant**.

e. The BAAQMD defines public exposure to offensive odors as a potentially significant impact. Potential odor impacts are based on a list of specific types of facilities, such as wastewater treatment plants, landfills, refineries, etc. (BAAQMD, 1999). During construction of the Proposed Project, various diesel-powered vehicles and equipment in use on the site would create odors. These odors would be temporary and not likely to be noticeable beyond the project boundaries. The operation of the project would not result in generation of offensive odors. Burning of grasses and the use of portable toilets at special events may generate minor odors, but these would be temporary and small scale. The impact of the project with regard to odors would be *less than significant*.

4.4 Biological Resources

Che	ecklist Items: Would the project	Significant Impact	Less Than Significant Impact With Mitigation	Less Than Significa nt Impact	No Impact
a.	Have a substantial adverse effect, either directly or through habitat modifications, on any species identified as a candidate, sensitive, or special status species in local or regional plans, policies, or regulations, or by the California Department of Fish and Wildlife or U.S. Fish and Wildlife Service?				
b.	Have a substantial adverse effect on any aquatic, wetland, or riparian habitat or other sensitive natural community identified in local or regional plans, policies, regulations, or by the California Department of Fish and Wildlife or U.S. Fish and Wildlife Service?				
C.	Have a substantial adverse effect on federally protected wetlands as defined by Section 404 of the Clean Water Act including, but not limited to, marsh, vernal pool, coastal, etc., through direct removal, filling, hydrological interruption, or other means?				
d.	Interfere substantially with the movement of any native resident or migratory fish or wildlife species or with established native resident or migratory wildlife corridors, or impede the use of native wildlife nursery sites?				

Che	ecklist Items: Would the project	Significant Impact	Less Than Significant Impact With Mitigation	Less Than Significa nt Impact	No Impact
e.	Conflict with any local policies or ordinances protecting biological resources, such as a tree preservation policy or ordinance?				
f.	Conflict with the provisions of an adopted Habitat Conservation Plan, Natural Community Conservation Plan, or other approved local, regional, or state habitat conservation plan?				

4.4.1 Setting

Habitats within the headquarters area and the associated projects sites can be characterized into a series of ecogeomorphic/landscape units and subunits that attempt to unify the dynamic geomorphology, hydrology and vegetation of the site. These units are summarized below. Additional detail about these units can be found in the 2010 Rush Ranch Existing Conditions Report (Wetlands and Water Resources [WWR], 2010).

Upland Units

Upland ecogeomorphic units at Rush Ranch include all areas upslope of estuarine influence, and include three subunits: hillslopes, older alluvial fans, and historic quarry. The headquarters are primarily located on hillslopes and older alluvial fans.

Hillslopes. The terrestrial plant communities in the hillslopes are heavily dominated by introduced annual (e.g. soft chess, *Bromus hordeaceus*, Italian rye, *Lolium multiflorum*) and/or perennial grasses (e.g. purple needlegrass, *Nasella pulchra*) with a low cover (typical range of 0-5%) of native grasses and forbs during most years. There are small stands of coyote brush (*Baccharis pilularis*) near the marsh boundary south and southwest of the site headquarters, mostly in areas excluded from grazing. There are no other shrubs or trees within the terrestrial landscape except eucalyptus (*Eucalyptus globulus*) and various horticultural and native plantings around the headquarters and a few planted valley oaks (*Quercus lobata*) along the entry road leading to the headquarters. Overall, the upland terrestrial plant communities have a low to moderate ecological function based on the relatively low cover of native species and the relatively high cover of undesirable invasive weeds such as yellow star-thistle (*Centaurea solstitialis*) and Italian thistle (*Carduus pycnocephalus*). Special-status species supported by the hillslopes include raptors (e.g. northern harrier, *Circus cyaneus*, white-tailed kite, *Elanus caeruleus*, golden eagle, *Aquila*

chrysaetos), songbirds (e.g. loggerhead shrike, Lanius Iudovicianus, California horned lark, Eremophila alpestris actia), and western burrowing owls (Athene cunicularia hypugea).

Older Alluvial Fans. The older (Pleistocene age) alluvial fans sit at the base of the hillslopes and extend down to the edge of the estuarine and fluvial landscape units. The fans were formed in alluvium from sedimentary rocks; dominant soils are loam and sandy loams that are moderately alkaline below about 12 inches in most areas. Vegetation is similar to the hillslopes, dominated by a mix of introduced perennial and annual grasses with a subdominant component of invasive weedy forbs grasses. The older alluvial fans have very low cover and limited distribution of purple needlegrass and native wildflowers, an intermittent band of creeping wildrye (*Leymus triticoides*) along the immediate marsh edge, and saltgrass (*Distichlis spicata*) in scattered areas with alkaline to subalkaline soils. Special-status wildlife species are similar to those found in the hillslopes (above).

Historic Quarry. The historic quarry near Suisun Hill Hollow includes approximately 12 man-made basins that support seasonal wetland vegetation with a mix of vernal pool indicator plants (e.g. stalked popcornflower, *Plagiobothrys stipitatus* var. *micranthus*, coyote thistle, *Eryngium vaseyi*), generalist seasonal wetland plants (e.g. common spikerush, *Eleocharis macrostachya*, smooth goldfields, *Lasthenia glaberrima*), and some halophytic seasonal wetland plants (e.g. saltgrass, alkali-heath, *Frankenia salina*). No special-status plant species have been found within the pools and are unlikely to occur based on the results of past surveys and the artificial origin of the pools (Vollmar et al. 2006). Special-status species with low potential to occur include Contra Costa goldfields (*Lasthenia conjugens*), saline clover (*Trifolium depauperatum* var. *hydrophilum*) and alkali milk-vetch (*Astragalus tener* var. *tener*).

Alluvial Units

Alluvial units at Rush Ranch include two subunits: younger alluvial fans and impoundments. Both the Suisun Hill Hollow and Spring Branch Creek project sites are comprised of younger alluvial fans with impoundments.

Younger Alluvial Fans. These areas are often dominated or prone to be dominated by invasive Harding grass (*Phalaris aquatica*). The understory often includes a mix of soft chess, ripgut (*Bromus diandrus*) and medusahead (*Taeniatherum caput-medusae*), with saltgrass often present and creeping wildrye sometimes intermixed along the lowest edge of the fan near the marsh-terrestrial ecotone. The younger alluvial fans include subhabitats that support an exceptional insect fauna (see below).

Impoundments. The alluvial fans feature multiple artificially deep ponds impounded by steep berms (dams) for use as cattle watering ponds. The ponds feature persistent standing water or mud in summer and are usually heavily trampled, with disturbed silt and clay. Typical plant species include freshwater marsh species such as cattail (*Typha* spp.), water-plantain (*Ranunculus alismifolius*), and pondweed (*Potamogeton* spp.). Tricolored blackbird (*Agelaius tricolor*), a special-status species, is known to consistently nest in the impoundment at Upper Spring Branch Creek (WWR 2010).

Estuarine Units

Estuarine units at Rush Ranch include four sub-units: tidal marsh, diked marsh, fringing marsh, and subtidal channels. The only estuarine units subject to change (due to the associated habitat restoration and enhancement projects) are the diked marsh at Goat Island Marsh and the tidal marsh-lower alluvial fan ecotone at Lower Spring Branch Creek; the existing tidal marsh, fringing marsh, and subtidal channels currently present at Rush Ranch are unaffected by the Proposed Projects.

Diked Marsh. Goat Island Marsh has a relatively "natural" upland edge along its eastern boundary; its northern, eastern, and southern boundaries are comprised of an artificial levee with steep side slopes. The marsh supports dense stands of native cattails (*Typha* spp.) and bulrushes (*Schoenoplectus* spp.). The eastern diked marsh – upland ecotone supports robust communities of pickleweed (*Sarcocornia pacifica*) and saltgrass. *Phragmites australis* has colonized the more disturbed areas along the south edge of the marsh, with observed spread into the more interior regions. The levee is dominated by weedy, ruderal species such as invasive perennial pepperweed (*Lepidium latifolium*), Himalayan blackberry (*Rubus armeniacus*), fennel (*Foeniculum vulgare*), as well as *Phragmites* extending from the diked marsh plain. Open water ponds in the NE and SE corners of the diked marsh support stands of pondweed. The diked marsh at Rush Ranch is known to support the federally endangered salt marsh harvest mouse (*Reithrodontomys raviventris*).

Tidal Marsh – Lower Alluvial Fan Ecotone. Tidal action within Lower Spring Branch Creek is largely prevented by a berm and culvert that restrict most upstream tidal flows with the exception of large spring high tide events. Tidal marsh downstream of the culvert is typical of the mature brackish tidal marsh within the First Mallard Slough system, featuring a Holocene marsh plain bisected by a sinuous subtidal channel network. Dominant vegetation downstream of the culvert is typical of mature brackish tidal marshes, with lower marsh dominated by bulrushes and cattails and mid- to high-marsh dominated by pickleweed (*Sarcocornia pacifica*), gumplant (*Grindelia stricta*), saltgrass, and the invasive perennial pepperweed. Additional information about vegetation zonation in the tidal marsh plain at Rish Ranch can be found in WWR 2010 and Baye 2012. Upstream of the culvert, areas with irregular tidal inundation feature are characterized by the dwarfed vegetation of turf pans (e.g. annual graminoids Mediterranean barley, *Hordeum gussoneanum*, perennial ryegrass, *Lolium perenne*, and toad rush, *Juncus bufonius*, with sparse low patches of *Sarcocornia pacifica*). Perrenial pepperweed is also present in a patch upstream of the culvert.

Special-Status Species

Rush Ranch provides habitat for a broad range of special-status species, particularly those that are dependent on the site's regionally unique brackish tidal marsh and estuarine-terrestrial ecotone communities. The species that could potentially occur near the headquarters and within the four restoration project areas are listed in Appendix A and summarized below. Tidal marsh species are listed herein due to (1) the proximity of the Lower Spring Branch Creek site to tidal marsh, and (2) certain species (e.g. salt marsh harvest mouse, black rail, Suisun song sparrow) are known to utilize diked marsh habitats such as those at Goat Island Marsh.

Estuarine Special-Status Plants

All of the special-status plants species currently known from the site occur within the tidal marsh or tidal marsh-terrestrial ecotone (estuarine landscape) outside the footprint of the Proposed Project areas. The only species with the potential to be impacted by project activities is soft bird's-beak. No special-status vernal pool species were detected during recent surveys (Vollmar et al. 2006) and are not expected to occur based on the lack of detection and the man-made nature of the habitat. The remaining habitats within the terrestrial and fluvial landscape are not particularly specialized and special-status species are not likely to occur.

Soft bird's-beak. Soft bird's-beak, Chloropyron molle (A. Gray) A. Heller ssp. molle (syn. Cordylanthus mollis A. Gray ssp. mollis), is an annual hemiparasitic forb that historically ranged the northern San Francisco Bay estuary from Marin County to the vicinity of Antioch, inhabiting upper intertidal marsh habitats at both terrestrial edge and tidal slough bank positions in tidal marsh ecosystems (USFWS 2009). Rush Ranch currently supports an extensive population of soft bird's-beak that was expanded by an experimental seeding project in 2000 (Grewell et al. 2003, 2005). Approximately 546 acres of potential habitat have been surveyed at Rush Ranch. Most of the population occurs along the terrestrial margins of high tidal marsh (terrestrial soils inundated by highest tides) along the north end of lower Spring Branch Creek (terrestrial edge high marsh), with most plants occurring in the artificially seeded population (Grewell 2005). Extensive flowering and seed-producing populations of soft bird's-beak persisted at Spring Branch Creek upper tidal marsh edges in 2009 and 2010 (P. Baye, pers. obs.), but quantitative estimates of population size are not available. Populations remain restricted to sparsely vegetated upper tidal marsh edges (particularly near or in high brackish marsh turf pans), and are absent in dense, continuously vegetation of adjacent high tidal marsh west of the berm at the mouth of Spring Branch Creek.

Estuarine Special-Status Wildlife

California clapper rail. The federally endangered California clapper rail (*Rallus longirostris obsoletus*) is a secretive, hen-like waterbird, indigenous to estuarine marshlands in the San Francisco Bay (Goals Project 2000). California clapper rails occur almost exclusively in tidal salt and brackish marshes with unrestricted daily tidal flows, adequate invertebrate prey food supply, well developed tidal channel networks, and suitable nesting and escape cover during extreme high tides. Since most marshes in Suisun Marsh are diked, clapper rail presence in the Marsh is concentrated around the remaining tidal marsh habitats at Rush Ranch. Tidal marshes within Rush Ranch that are designated critical habitat for the rail include marshes in the Spring Branch area, and around First and Second Mallard Sloughs (CDFG 2009). The rail has not been observed at Rush Ranch since 2003 (WWR 2010).

California black rail. The California black (*Laterallus jamaicensis coturniculus*) rail is listed as "threatened" by the state of California and is a federal species of concern. They occur almost exclusively in tidal marsh habitat, and the majority of the local species population is currently found in the historical marshes of San Pablo Bay, Suisun Bay, and the Carquinez Strait. Within Suisun Marsh, black rails are found in both tidal and diked/muted tidal marshes. Surveys by PRBO, USGS, and CDFW have all found significantly high densities of California black rails in tidal marshes within Rush Ranch, especially near First and Second Mallards Sloughs.

Yellow rail. The yellow rail (*Coturnicops noveboracensis*) is a small, reclusive rail that is currently a California species of special concern. Due to its secretive nature, its habitat preferences are not well documented, though it is known to inhabit wet meadows and coastal tidal marshes in winter. Though the species is extremely rare in California, recent surveys indicate that the species may be a regular winter visitor to Suisun Marsh. Surveys by the USGS in April of 2009 encountered two separate individuals in tidal *Scirpus/Bolboschoenus* marsh at Rush Ranch, southwest of the ranch complex near the tidal portion of Spring Branch Creek.

Suisun song sparrow. The Suisun song sparrow (*Melospiza melodia maxillaries*) is currently a federal species of concern. The Suisun song sparrow is a distinct subspecies of song sparrows completely endemic to Suisun Bay. Previous literature suggested that these birds are confined to undiked tidal marshes. However, field surveys by CDFW and DWR have observed Suisun song sparrows along distribution ditches, permanent ponds, and other areas in diked wetlands of Suisun Marsh where required plant assemblages and brackish water conditions exist (Collins et al. 1994). The reproductive success of the Suisun song sparrow was monitored at Rush Ranch and calculated to be approximately 27 percent. The density of Suisun song sparrows was estimated to be 11 birds per acre, with a total population estimated to be 22,000 to 53,000 (Nur et al. 1997).

Salt marsh common yellowthroat. The salt marsh common yellowthroat (*Geothylpis trichas sinuosa*) is a state species of special concern. It is a winter resident of tidal marshes but occurs in other habitats (often wetland ecotones) such as riparian thickets, freshwater marshes, marshy coastal forb vegetation, and brush or scrub near wetlands. Most breeding (60 percent in the San Francisco Bay region) occurs in brackish marsh, about 5 percent in salt marsh, and the remainder in other wetland or peripheral wetland habitats. 2005 surveys by PRBO Conservation Science indicated that habitats at Rush Ranch support some of the largest populations of salt marsh common yellowthroat within the San Francisco Estuary; that same year Rush Ranch also supported one successful common yellowthroat nest. It is presumed that Rush Ranch continues to support salt marsh common yellowthroat breeding into the present-day.

Salt marsh harvest mouse. Federally endangered salt marsh harvest mice (*Reithrodontomys raviventris*) are small, native rodents endemic to the salt marshes and adjacent diked wetlands of the San Francisco Bay (Goals Project 2000). They are generally restricted to saline or subsaline marsh habitats around the San Francisco Bay estuary and mixed saline/brackish areas in the Suisun Bay area. The salt marsh harvest mouse has been found throughout the Marsh in a variety of habitats. Current studies demonstrate that pickleweed is not necessarily the most "preferred" habitat as defined by the USFWS Draft Recovery Plan for Tidal Marsh Ecosystems of Northern and Central California (USFWS 2010; DFG, DWR unpublished data) and their distribution is not restricted to pickleweed habitat. In the diked marshes of Suisun, trapping evidence indicates that tule/cattail habitat is marginal for the mouse; it can be found in much greater numbers in diked marsh dominated by *S. americanus*.

Suisun shrew. The Suisun shrew (*Sorex ornatus sinuosus*) is a federal and state species of special concern with exceptionally narrow habitat requirements, primarily the ecotone between tidal wetlands and grassland uplands along Grizzly Island and the northern extremes of Suisun Marsh. Adjacent upland habitats are utilized by a close relative, *Sorex ornatus californicus* (Brown and Rudd 1981, Williams 1983). Due to its strict habitat requirements, Rush Ranch is one of the most

important habitat epicenters for this small insectivore. Protection of adequate grassland and wetland habitat at Rush Ranch and similar areas is likely necessary to prevent interbreeding between Suisun shrew and its cousin *S. o. californicus*. (WWR 2010).

River otter. The southwestern river otter (*Lutra canadensis sonora*) is a state species of special concern that utilizes a broad range of freshwater and estuarine habitats such as sloughs, streams, rivers, ponds, and lakes. River otters are known to utilize habitat in Suisun Slough along the Goat Island Marsh perimeter levee, and could potentially utilize habitat in Hill, First Mallard, Second Mallard, and Cutoff Sloughs.

Western pond turtle. The western pond turtle (*Clemmys marmorata*) is a state species of special concern that utilizes a broad range of freshwater to brackish habitats such as ponds, streams, and sloughs throughout California. They favor habitats with ample opportunities for basking, such as emergent boulders, logs, or channel banks. Western pond turtle habitat exists within existing Goat Island Marsh, and western pond turtles are known to occur in adjacent Suisun Slough tidal marsh banks.

Fish. Several special-status fish species, including Delta smelt (*Hypomesus transpacificus*; federally endangered), longfin smelt (*Spirinchus thaleichthys*; state species of concern), Sacramento splittail (*Pogonichthys macrolepidotus*; federally threatened), Chinook salmon (*Oncorhynchus tshawytscha*; federally endangered, threatened, and state species of concern – depending on run), and steelhead (*Oncorhynchus mykiss*; federally threatened) may occasionally utilize subtidal channel habitats in the tidal sloughs surrounding Rush Ranch in the vicinity of the Goat Island marsh restoration project.

Terrestrial Special-Status Wildlife

Terrestrial wildlife includes those species that primarily inhabit or utilize the terrestrial or fluvial landscapes on the site rather than the estuarine landscape. Appendix A contains an annotated list of special-status terrestrial wildlife species known or expected to occur on the site. As shown, all of the known or likely special-status terrestrial wildlife species are birds including seven raptor species and three songbird species. The site also supports a unique assemblage of invertebrates, which are summarized below.

Raptors and Owls. The site is considered to be a regionally important nesting site for northern harrier and short-eared owl. These species nest primarily within tall grassland or marsh vegetation within the lower portions of the older alluvial fans and adjacent tidal marsh-terrestrial ecotone. Past nesting surveys conducted on the site found a high density of nests for both species within these habitats. Short-eared owls currently have fairly limited nesting areas within California, heightening the value of Rush Ranch for the species (WWR 2010). The site is also considered to be an important foraging site for a broad range of special-status raptors and other, more common raptors. The intact grassland-marsh matrix provides a substantial prey base of the small mammals, birds and terrestrial invertebrates that are hunted by these species (see Appendix A). More than a dozen different raptors have been documented on the site including seven special-status species (Appendix A).

In the early 1990s, approximately 25 burrowing owls were released at Rush Ranch as part of a mitigation project; artificial burrows were constructed in and around the quarry area to house

them. The burrows still exist, although there is little evidence of occupancy. Nonetheless, burrowing owls are observed almost every year on the property at locations including the quarry, the stock pond east of the quarry, the NE corner of the ranch, and the stock pond along Spring Branch Creek, all during the non-breeding season (B. Wallace, pers. comm. 2010). In 2010, a single adult western burrowing owl was observed on the site near the entrance road to the headquarters. The owl was at a burrow and the sighting was in mid-June, well within the breeding season (WWR 2010). However, only one owl was observed, so it is not clear if the owl was actually breeding on sight.

Songbirds. The other special-status birds of note are songbirds. California horned lark (*Eremophila alpestris actia*) is a ground nesting bird that nests and forages in primarily in grasslands. Loggerhead shrike (*Lanius ludovicianus*) nests in shrubs (which are mostly absent from the site) and forages in grasslands and scrub habitats. Both of these species have been observed on or in the immediate vicinity of the site. Tricolored blackbird (*Agelaius tricolor*) is a colonial nester in emergent marsh and riparian scrub habitat that forages in surrounding marsh and terrestrial habitats, including grasslands. Data from the UC-Davis Tricolored Blackbird Working Group indicates that tricolored blackbirds have been consistently observed nesting on Rush Ranch (Upper Spring Branch Creek impoundment) from 2004-2008 (WWR 2010).

Invertebrates. The lower alluvial fan at Spring Branch Creek, and probably other Rush Ranch drainages with similar features, supports alkali flats with sparse vegetation and relatively unconsolidated sediments, as well as cohesive unvegetated low scarps of intermittently active distributary channels. These features provide specialized sub-habitats for an exceptionally rich, localized and distinctive (including possibly endemic species and undescribed species; WWR 2010) insect fauna at Rush Ranch. The alkali flats, meadows, seasonal pools, and erosion scars are sub-habitats that support the largest populations and diversity of Hymenoptera (wasps) and Cicindelidae (tiger beetles), particularly in bare or sparse sediment areas.

4.4.2 Discussion

- a. The habitat restoration and enhancement projects generally would result in a net improvement in habitat conditions for special status plant and wildlife species. However, these projects could cause construction-related impacts to certain special status species. These impacts and mitigation measures are descried for each of the individual wetlands projects below.
 - Goat Island Marsh Proposed construction activities at Goat Island Marsh, as well as the
 proposed boardwalk/trail in the marsh's southeast corner, could potentially impact
 sensitive habitats, plants, and fish and wildlife. As this project involves the restoration of
 tidal marsh habitat, in addition to the project-specific mitigation measures described
 below, it also incorporates the applicable and appropriate Environmental Commitments
 from the SMP EIR (Appendix B), including general biological BMPs:
 - Worker training program
 - Special status mammal protections
 - Special status plant protection measures
 - General bird protections

Biological monitoring

The exact nature of these environmental commitments for this specific Project will be specified in the Project permits.

Impacts on soft bird's-beak habitat. Trail construction could potentially impact populations of soft bird's beak. No bird's beak plants have been identified in the Goat Island Marsh. However, depending on alignment, construction of permanent trails in the high tidal marsh-terrestrial transition zone in Goat Island Marsh may adversely impact existing potential suitable habitat for soft bird's beak, and impair the ability of undetected populations of soft bird's-beak to survive by migrating landward and upslope with rising sea level, or tidal restoration (viz. Goat Island Marsh). This may significantly degrade the habitat quality of a portion of the marsh for recovery of soft bird's-beak. Therefore overall impacts on bird's beak habitat in the marsh are potentially significant but can be reduced to less than significant with mitigation incorporated (Mitigation Measure BIO-1).

Mitigation Measure BIO-1

Structural trails bordering or within the high tidal marsh-terrestrial transition zone (Figure IS-3)shall be aligned to minimize shore-parallel alignments that would degrade existing suitable habitat of soft bird's-beak and impair its long-term viability by precluding continuous landward and vertical migration in response to rising sea level within the expected life of the trail. The transition zone is at the boundary between the upland ecogeomorphic units of "hillslopes, Older Alluvial Fans and Younger Alluvial Fans" and Tidal, Diked and Fringing Marsh Ecotones shown on Figure IS-3. The transition is variable in size and defined by plant community as well as geomorphology.

Impacts to Suisun song sparrow and salt marsh common yellowthroat. Suisun song sparrows and salt marsh common yellowthroat are likely to forage or nest in tall broadleaf forb vegetation along tidal channel banks, high tide lines, terrestrial transition zones, or artificial levees and berms of Rush Ranch tidal marshes. Grading activities along the outer levee of Goat Island Marsh would occur outside of the breeding season for these species, but would likely cause short-term loss of foraging or nesting habitat. This loss would be offset in the long-term by proposed revegetation and irrigation measures, and would result in less-than significant short-term impacts to these species because abundant habitat is available for a large population throughout Rush Ranch tidal marshes and edges; Goat Island Marsh levee devegetation would represent a short-term and less than significant loss of a very small proportion of the available habitat.

Impacts to California clapper rail, California black rail, and yellow rail. California clapper rail, California black rail, and yellow rail could potentially forage or nest in emergent-diked marsh habitat within Goat Island Marsh, particularly near open water areas. Grading activities within the marsh would occur outside of the breeding season for these species, but could cause temporary disturbance to foraging habitat. This disturbance would be offset in the short-term and long-term by restoration of tidal marsh with a fully tidal channel network (the preferred habitats for these species), and would result in a less than significant temporary impact to these species because abundant habitat is available throughout Rush Ranch tidal marshes.

Impacts to salt marsh harvest mouse. One of the goals of Goat Island Marsh restoration is to increase the acreage of high brackish tidal marsh connected to terrestrial ecotones - a primary habitat for SMHM recovery. However, if present locally within the work areas (culvert and berm removal), SMHM could be injured or killed by construction equipment. Goat Island Marsh interior generally contains permanently flooded emergent marsh (tule, reed, cattail dominant), which is unsuitable habitat for SMHM. The marsh's terrestrial margins, in contrast, support upland ecotone. The areas within the marsh to be excavated (pond expansion areas and tidal channel restoration areas) are dominated by permanently flooded tules and cattails, which is considered "marginal and incidental" habitat for the mouse (USFWS 2010). The perimeter levee is dominated by invasive Himalayan blackberry and reed, which favors mouse competitors like house mice (Mus musculus) and Norway rat (Rattus norvegicus). Mixed halophyte vegetation favorable for competition by SMHM is negligible on the levee, and confined to the mown central footpath of saltgrass and alkali-heath between "hedges" of blackberry and reed. Though the prevalence of marginal/insuitable habitat for SMHM within and bordering Goat Island Marsh implies that the likelihood of direct or indirect take of SMHM is low to nil, the mouse's status as a fully protected species would raise any potential take to the level of potentially significant. Adverse significant impacts to SMHM can be reduced to less than significant with mitigation incorporated (Mitigation Measure BIO-2). Restoration of Goat Island Marsh is expected to expand suitable tidal SMHM habitat (brackish marsh to alkali grassland ecotone transition zone, MHHW-EHW) from zero (no current tidal influence) to 5 acres.

Mitigation Measure BIO-2

Prior to issuance of a grading permit, a qualified biologist shall inspect all proposed construction areas and access routes and shall flag all suitable SMHM habitat areas for avoidance. The Biologist shall prepare a report and submit the findings to the County. If these areas cannot be avoided, the following measures shall be performed under the supervision of the biologist:

- The biologist shall be on-site during all construction activities occurring within wetland areas
- In excavation/construction areas, all wetland vegetation shall be removed with hand tools or, (if the area is large enough) scraped with an excavator. The upper six inches of excavated soil shall be stockpiled separately and replaced on top of backfilled material.
- In vegetation disturbance areas (i.e., access and staging areas), all vegetation must be cleared to bare ground or stubble < one inch.
- To prevent SMHM from moving through construction areas, temporary exclusion fencing shall be installed around the defined work area before construction activities start and immediately after vegetation removal. Prior to the start of daily construction activities during initial ground disturbance, the biologist shall inspect the fencing to ensure there are no holes or other openings and that no mice are trapped within.
- If a SMHM is discovered in the construction area, work activities shall cease in the immediate vicinity until the individual has left the work area.

Impacts to western pond turtles. Western pond turtle habitat exists within existing Goat Island Marsh, and western pond turtles are known to occur in adjacent Suisun Slough tidal marsh banks. Grading, excavation, and dredging activities in Goat Island Marsh restoration sub-habitats with

channel banks, channels, and open water pools may cause short-term risks of disturbance, injury or mortality of western pond turtles if they occur within construction areas during construction. This would be a potentially significant short-term impact that can be reduced to *less than significant with mitigation incorporated* (Mitigation Measure BIO-3).

Long-term effects of Goat Island Marsh restoration, including full tidal restoration that increases tidal emergence of channel banks, placement of large woody debris in intertidal areas, and expansion of unvegetated channel banks, would provide long-term benefits for western pond turtles and would partially offset short-term adverse construction impacts.

Mitigation Measure BIO-3

Short-term construction impacts to western pond turtles at Goat Island Marsh shall be minimized by (a) conducting pre-construction surveys for western pond turtles in areas designated for fill, dredging, or excavation; (b) providing an on-site wildlife biologist supervisor working with construction equipment operators to detect western pond turtles and prevent direct impacts; (c) hazing (flushing) or trapping and removal of western pond turtles from excavation/dredge and grading areas prior to earthmoving, with permission from CDFW; and (d) constructing all breaches outside of the breeding season (April - July). The biologist shall provide a pre-construction survey report to CDFW and County upon request and shall maintain records of all western pond turtle detections, hazing and removal activities.

Impacts to waterfowl and wading birds. The open water brackish pond with submerged aquatic vegetation within Goat Island Marsh is one of the few perennial open shallow estuarine aquatic habitats at Rush Ranch. Dredging or excavation of the Goat Island Marsh pond is likely to cause short-term disturbance to wading birds and waterfowl during construction. Temporary hypoxia impacts to fish (prey base for wading birds) due to suspension of anoxic, sulfidic organic bottom muck may cause short-term degradation to wading bird habitat quality, persisting no longer than one season. These impacts would be less than significant.

Construction of boardwalks and trails with visual access to the Goat Island Marsh pond (human entry to pond or its edge, causing visible and audible predator cues to birds) may cause both short-term and long-term recurrent impacts to foraging habitat of wading birds and waterfowl. Marsh trail proximity to open water habitat may increase the frequency of disturbance, depending on the continuity and density of tule marsh fringing the pond, forming a visual barrier to the new trail. Marsh and pond trail improvements to basic proposed trail features, such as viewing platforms or boardwalk ramps to blinds, may reduce waterbird activity directly in the footprint of the platform and on the side of the pond where waterbirds can see or hear visitors crossing open water. The potential long-term (permanent) and short-term impacts of constructing structural access to open water and marsh habitats of waterbirds could be potentially significant and can be reduced to *less than significant with mitigation incorporated* (Mitigation Measure BIO-4).

Mitigation Measure BIO-4

A peninsula of existing marsh shall be retained during the expansion of the existing Goat Island Marsh pond shown on Figure IS-8 in the southern portion of Goat Island Marsh just west of the headquarters. This peninsula will be located just north of the existing pond shall be of sufficient

width and length to screen a substantial (>40%) portion of the expanded pond from marsh trails. The exact location and shape shall be determined after surveying topography and finalizing the wetland design for the project. Additionally, a pond of equivalent size (approximately ½-acre) to the Goat Island Marsh pond shall be constructed in the northwest portion of the restoration that is currently infested with invasive Phragmites, as shown on Figure IS-8 just west of Suisun Hill Hollow. The exact size, shape, and location of this pond shall be determined by an expert in wetland design. These actions would provide a net benefit from the creation of additional habitat for waterfowl and wading birds. Prior to the issuance of a grading permit, SLT will develop a site plan, identifying specific location, size and dimension of the peninsula to be retained and the pond.

Increase in mesopredator populations. Adult and juvenile coyotes (Canis latrans) were detected in dense tule and threesquare bulrush marsh vegetation of northeastern Goat Island Marsh in 2011. Coyotes are important predators of mesopredators (e.g., fox, raccoon) that may adversely affect resident marsh-nesting birds such as California black rails, Virginia rails, and clapper rails. Dredging and increased tidal range of Goat Island Marsh due to tidal restoration would change marsh vegetation structure, which may adversely affect potential breeding, foraging, or cover habitat for coyotes with home ranges that include Rush Ranch tidal marshes. Reduction of coyote activity in the marshes may indirectly increase mesopredator populations which, in turn, could adversely affect resident marsh birds. This impact would be potentially significant and can be reduced to less than significant with mitigation incorporated (Mitigation Measure BIO-5).

Mitigation Measure BIO-5

During the Goat Island Marsh construction period, provide brush and large woody debris cover structures at intervals along Goat Island Marsh edges within the upper marsh and upland transition zone to provide alternate cover for coyotes with access to brackish marsh. Monitor coyote activity and coyote sign around the marsh prior to and immediately following completion of Goat Island Marsh construction activities.

Impacts to river otter. River otter sign (scat) is present along the Goat Island Marsh perimeter levee near channels, indicating their presence. River otters are likely to forage in tidal channels and emerge along high channel banks and levees. Grading activities along the outer levee of Goat Island Marsh would likely cause short-term disturbance of river otters and degrade foraging habitat within individual home ranges. This impact is likely to be less than significant because of the short-term duration and widespread availability of alternative habitats in Rush Ranch and its vicinity tidal and diked marshes.

Impacts to special-status fish. Special status fish species including Delta smelt, longfin smelt, Chinook salmon, and steelhead may be present in the tidal sloughs adjacent to Goat Island Marsh at certain times of the year. While the restoration of tidal marsh habitat is expected to be a net benefit to these species by increasing habitat and food availability, there could be potentially significant short-term, temporary impacts to these and other fish species from construction-related activities. These impacts would be reduced to less than significant with mitigation incorporated (Mitigation Measures HYDRO-1 and HYDRO-2).

Suisun Hill Hollow – Proposed construction at Suisun Hill Hollow, including improvements to cattle watering facilities, could potentially impact sensitive habitats, plants, and wildlife, as follows:

Impacts to spring-head marsh. The restoration plans for Suisun Hill Hollow assume that "off-channel" (outside of drainage area, including seasonal seep and perennial spring head/headwater marsh zones of the drainage, which lacks a defined channel above Grizzly Island Road). Cattle watering improvements other than impoundments (shallow wells, surface spring boxes) constructed directly into existing spring-head slope marsh would eliminate uncommon perennial slope marsh patches with persistent fresh-brackish summer seeps. The existing perennial slope marsh patch at the Suisun Hill Hollow springhead is dominated by the only non-estuarine stand of threesquare bulrush (Schoenoplectus americanus; heavily grazed but perennial population) within a geologically constrained (groundwater discharge) location. Freshwater and fresh-brackish seeps are biological diversity "hotspots" supporting low-salinity refuges for insects, amphibians, and wildlife, especially during droughts when estuarine channel salinity is relatively high. The elimination of the only springhead perennial slope marsh known at Rush Ranch would be a potentially significant impact that can be reduced to less than significant with mitigation incorporated (Mitigation Measure BIO-6)

Mitigation Measure BIO-6

Cattle water supplies from groundwater associated with the spring in Suisun Hill Hollow shall be provided such that the spring-head vegetation is not adversely affected. This shall be done in one of the following approaches:

1. If feasible, install a well for cattle watering trough above the existing spring-head slope marsh. The well would supply a trough to be located in an upland slope outside of the spring-head area. If trough location slopes are over 5%, the area immediately around the trough should be armored to minimize soil trampling and erosion. The well shall provide water to the off-site trough either via gravity or via a solar-powered pump. The spring-head slope marsh shall be protected from cattle activity by cattle exclusion fencing. Well drilling or excavation activities shall include temporary slope stabilization measures (set-backs, geotextile fence) to ensure that slip-outs of excavated soil or slope failure do not fill slope marsh. Well pumping rates shall be adjusted to minimize rare dewatering and desiccation events (threshold for perennial marsh dieback) of the springhead marsh below during drought years.

or,

2. If the off-wetland well approach is determined not to be feasible by SLT and/or the rancher leasing the property, install an in-spring well or spring box at the spring diverting some of the spring flow via a pipe to a separate trough outside of the spring marsh area. The spring-head slope marsh shall be protected from cattle activity by cattle exclusion fencing. The area immediately around the trough should be armored to minimize soil trampling and erosion. Diversion rates shall be adjusted to prevent dewatering and desiccation events (threshold for perennial marsh dieback) of the springhead marsh during drought years.

Impacts to vernal pool vegetation. Vernal pools located in past quarry (fill borrow sites) in the plateau above the north side of Suisun Hill Hollow below Grizzly Island Road may potentially be adversely affected by accidental fill placement or tire ruts during construction (fill placement activities) that establish new drainage outlet pathways or spill elevations for pools or swales that drain pools. This potentially significant adverse significant impact to vernal pools can be reduced to *less than significant with mitigation incorporated* (Mitigation Measure BIO-7).

Mitigation Measure BIO-7

During the wet season prior to construction on the Suisun Hill Hollow Restoration Project, delineate and flag (or otherwise mark for practical visibility to construction crews) all vernal pool depressions and swales with indicator vegetation, saturated soils, standing water, or surface sheetflow connected to vernal pools. Construction vehicle and equipment access shall be aligned to avoid vernal pool drainages, and fill placement in vernal pools, swales, and seasonally saturated flats supporting native seasonal wetland (alkali grassland/vernal pool) vegetation shall be prohibited. A qualified field botanist shall supervise vernal pool habitat and hydrology delineation (not federal Section 404 Clean Water Act wetland jurisdictional delineation) for impact avoidance.

Impacts to rare or uncommon invertebrates of alkali seasonal wetlands. Many regionally rare, uncommon, and possible endemic invertebrates occur in unvegetated to sparsely vegetated alkali flats, dried, mud, and bare soil of Suisun Hill Hollow. The invertebrate fauna of Suisun Hill Hollow has not been comprehensively surveyed, and is incompletely known in terms of composition, taxonomy, local distribution, life-history, population biology, and abundance. The invertebrate community is likely to differ in composition and abundance from that of the less sandy and less alkali/saline lower Spring Branch Creek. Some local and uncommon to rare invertebrate species may have life-histories including long-lived resting stages in soil. Larval stages, eggs, and cysts are likely to occur within areas designated for grading to implement the restoration plan for Suisun Hill Hollow. Grading of the entire area in a single year would potentially cause severe declines or eliminate resident populations of invertebrates with larval or resting (dormant) stages (such as beetle larvae) during the dry season, but would likely have limited impacts on resistant cysts in the soil. Significant reduction or local extirpation of local populations of uncommon, rare or endemic invertebrates of alkali seasonal wetlands would be potentially significant, because there is little or no potential for recolonization from nearby alternative habitats. This impact and can be reduced to less than significant with mitigation incorporated (Mitigation Measure BIO-8).

Mitigation Measure BIO-8

To conserve potential effective refugia for undetected larval or resting-stage populations of uncommon, rare, or endemic invertebrates of Suisun Hill Hollow in the absence of comprehensive multi-year surveys (which may be infeasible or impractical due to constraints in available invertebrate taxonomic expertise and survey time available), approximately 20 patches of designated grading refuges, each 3 meters in diameter, shall be distributed over the lower Suisun Hill Hollow flats, using either stratified random or selective dispersion patterns to minimize sampling error or bias that may under-represent topographic or hydrologic environmental variability.

Upper Spring Branch Creek – Proposed maintenance activities at Upper Spring Branch Creek could potentially impact sensitive wildlife, as follows:

Impacts to tricolored blackbirds. Repairs to the impoundment berm (dam) on upper Spring Branch Creek may require temporarily reducing the depth and duration of impounded pond area; this may potentially adversely affect habitat quality for seasonal breeding colony of tricolored blackbirds, an itinerant colonial breeding species that inhabits seasonally flooded wetlands of grassland and riparian thickets bordering grasslands and cultivated fields. Their nests are built within tall emergent cattail, bulrush marsh vegetation or woody riparian thickets high above water surface levels. Tricolored blackbirds have been reported from this site by Solano Land Trust during the species' breeding season in recent years. Population size, site fidelity, and reproductive success are not known, but are presumed to be significant because of reports of more than one year of occurrence. Suitable breeding habitat for tricolored blackbirds depends on the extent of tall emergent marsh or scrub cover (cattail, bulrush, willow, blackberry) and at least shallow flooding during the spring. The extent of suitable breeding habitat at upper Spring Branch Creek is likely constrained under existing conditions by multiple factors, including the extent of cattail suppression by cattle trampling, suppression of woody vegetation by cattle grazing and trampling, and annual variability in rainfall and runoff. The degradation of tricolored blackbird habitat quality or site abandonment due to restoration activities could be a significant impact if not adequately considered in the project design.

Since the overall pool impoundment will not be eliminated, all impacts to water levels are seasonal and will occur outside the breeding, nesting and fledging period. The exclusion of cattle grazing from the pool area, in combination with revegetation measures including bulrush species, should significantly increase the extent and structure of suitable breeding habitat within seasonal pool areas suitable for tricolored blackbirds. Overall, maintenance impacts to tricolored blackbirds in the short-term and long-term would be *less than significant*.

Impacts to California tiger salamander breeding habitat. The California tiger salamander (CTS) has the potential to use the impounded area of the Upper Spring Branch Creek as breeding sites, although no recent tiger salamander observations have been recorded. The proposed maintenance activity will occur in the non-breeding season when California tiger salamanders and their larvae are not present in the water. Prior to any maintenance activity within the pond, a biologist with the appropriate state and federal permit will conduct a survey of the pond using a long-handled dip net (see Mitigation Measure Bio-9) If larvae are found, maintenance activities will be postponed to allow tiger salamanders to complete their metamorphosis. Overall, maintenance impacts to California tiger salamander in the short-term and long-term would be less than significant.

Lower Spring Branch Creek — Proposed construction activities at Lower Spring Branch Creek could potentially impact sensitive habitats, plants, and wildlife. As this project involves the restoration of tidal marsh habitat, in addition to the project-specific mitigation measures identified below, it also incorporates the applicable and appropriate Environmental Commitments for avoiding impacts to special-status species from the SMP EIR (Appendix B), including:

- General biological BMPs
 - Worker training program
 - Special status mammal protections

- Special status plant protections
- General bird protections
- Biological monitoring

The exact nature of these environmental commitments for this specific project will be specified in the project permits.

Impacts to salt marsh harvest mouse and Suisun shrew. One of the goals of Goat Island Marsh restoration is to increase the acreage of high brackish tidal marsh connected to terrestrial ecotones - a primary habitat for SMHM recovery and conservation of Suisun shrew. Special-status mammals, including salt marsh harvest mouse and Suisun shrew, have the potential to occur within the project area, and could therefore be locally impacted by construction activities within construction and vehicle footprints (culvert and berm removal). If present within the work areas, mammals could be injured or killed by construction equipment. Most of the equipment movement within mouse/shrew habitats would be on the cross-levee and L-shaped berm within lower Spring Branch Creek, and in limited portions of the muted marsh upstream of the cross-levee that is designated for conversion to a tidal channel. This potentially significant adverse impact to SMHM and Suisun shrew can be reduced to less than significant with mitigation incorporated (Mitigation Measures BIO-9 and BIO-10). Restoration of lower Spring Branch Creek is expected to expand suitable SMHM and Suisun shrew habitat (brackish marsh to alkali grassland ecotone transition zone, MHHW-EHW) from approximately 7 acres to 10 acres.

Mitigation Measure BIO-9

Prior to initiation of construction, a qualified wildlife biologist shall inspect the proposed work areas for any habitat that could potentially support SMHM, Suisun shrew and CTS. Potential SMHM/shrew habitat shall be flagged so that it can be avoided during construction. Avoidance measures identified for SMHM and Suisun shrew in BIO-2 would be implemented as necessary.

Mitigation Measure BIO-10

Excavation of the cross-levee and L-shaped berm shall be initiated from upland areas, and avoid areas of mixed halophytes that could potentially support SMHM and Suisun shrew. In addition, actions to address the common weed (e.g., phragmites, lepidium) infestations, channel /pond construction and other work in the wetlands will be conducted prior to breaching the exterior levee.

Impacts to California clapper rail, California black rail, and yellow rail. California clapper rail, California black rail, and yellow rail could potentially forage or nest in emergent marsh habitat in lower Spring Branch Creek along tidal channel banks. Grading activities within marsh areas would occur outside of the breeding season for these species, but could cause temporary disturbance to foraging habitat. This disturbance would be offset in the short-term and long-term by restoration of tidal marsh with a fully tidal channel network (the preferred habitats for these species), and would result in a less than significant temporary impact to these species because abundant habitat is available throughout Rush Ranch tidal marshes.

b. There are no aquatic, wetland, or riparian habitats or other sensitive communities at the ranch headquarters area. The habitat restoration and enhancement projects would, in some

cases, convert upland areas to wetland (e.g., conversion of upland berm/levee to tidal marsh), or in other cases convert one type of wetland to another (e.g. conversion of diked marsh to tidal marsh). In all cases, these conversions would results in *less than significant* impacts, because the projects will convert habitats of lower ecological value (e.g. anthropogenically impacted and degraded habitats such as degraded younger alluvial fan, impoundments, and historic quarry) to habitats with higher ecological value (e.g. tidal marsh, older alluvial fan, stabilized younger alluvial fan/seasonal wetland). Estimates of likely habitat change at the four restoration sites are described below in Table BIO-1. The Goat Island Marsh and Lower Spring Branch projects involve tidal marsh habitat restoration, and incorporate the Environmental Commitments found in the SMP EIR for avoiding impacts to wetland habitats and native vegetation, including the standard design features and construction practices and non-native plan control measures (Appendix B).

Mitigation Measure Bio-11

A qualified biologist or botanist shall develop an invasive species management plan to prevent the introduction or facilitation of invasive species establishment. This plan must ensure that invasive plant species and populations are kept below the preconstruction abundance amd distribution levels. The plan should be based on best available science and be developed in consultation with CDFW and local experts (e.g., UC Davis, California Invasive Plan Council). This mitigation requirement also calls for the plan to include:

- Nonnative species eradication methods (if eradication is feasible)
- Nonnative species management methods
- Early detection methods
- Notification requirements
- Best management practices for preconstruction, construction and post-construction periods
- Monitoring, remedial actions and reporting requirements
- Provisions for updating the target species list over the lifetime of the project and new species become potential threats to the integrity of the local ecosystems.

At Goat Island Marsh, 79 acres of diked marsh would be converted to tidal marsh and subtidal (channel/forebay) habitats. This impact is *less than significant* because diked marsh is and would remain an abundant habitat throughout Suisun Marsh, and because tidal marsh has higher ecological value than diked marsh for the target species for habitat enhancement (e.g. California clapper rail, estuarine fish, etc.).

At Suisun Hill Hollow, 5.3 acres of degraded younger alluvial fan/seasonal wetland, impoundments, and historic quarry would be converted to stabilized younger alluvial fan/seasonal wetland. This impact is *less than significant* because stabilized younger alluvial fan habitat has higher ecological value than degraded younger alluvial fan/seasonal wetland, impoundment, and

historic quarry habitat for the target species for habitat enhancement (e.g. seasonal wetland plants, rare invertebrates). Potentially significant impacts to spring-head marsh from the construction of cattle watering improvements are discussed in (a) above and would be mitigated to *less than significant with mitigation* by incorporation of Mitigation Measure BIO-6. Potentially significant impacts to vernal pool vegetation are discussed in (a) above and mitigated to less than significant with mitigation by incorporation of Mitigation Measure BIO-7.

Table BIO-1. Proposed Habitat Conversions

Location	Current Habitat Unit	Future Habitat Unit	Area
			(acres)
	Diked Marsh	Tidal Brackish Marsh	75.5
	Diked Marsh	High Brackish Marsh	2
Goat Island Marsh	Diked Marsh	Subtidal Channel	1
	Diked Marsh	Subtidal Channel Forebay	.5
	Upland Levee	High Brackish Marsh	2
Total			81
	Degraded Younger Alluvial Fan/Seasonal Wetland	Stabilized Younger Alluvial Fan/ Seasonal Wetland	4
	Impoundments	Stabilized Younger Alluvial Fan/ Seasonal Wetland	1
Suisun Hill Hollow	Historic Quarry	Stabilized Younger Alluvial Fan/ Seasonal Wetland	.3
	Historic Quarry	Historic Quarry	5
	Older Alluvial Fans	Older Alluvial Fans	5
Total			15.3
	Younger Alluvial Fan / Seasonal Wetland	Younger Alluvial Fan / Seasonal Wetland	10
Lawar Carias	Younger Alluvial Fan / Seasonal Wetland	Tidal Brackish Marsh	3
Lower Spring Branch	Partially Muted Tidal Marsh	Tidal Marsh	11
DidilCii	Partially Muted Tidal Marsh	Tidal Channel	.4
	Older Alluvial Fan	Tidal Marsh	.3
	Impoundment	Older Alluvial Fan	1
	Older Alluvial Fan	Older Alluvial Fan	30
Total			55.7
Upper Spring	Degraded Younger Alluvial Fan/Seasonal Wetland	Stabilized Younger Alluvial Fan/ Seasonal Wetland	7.8
Branch Creek	Impoundment	Stabilized Impoundment	1.8
	Older Alluvial Fan	Older Alluvial Fan	10.3
Total			19.9

At Lower Spring Branch Creek, 14.7 acres of younger alluvial fan/seasonal wetland, partially muted tidal marsh, and older alluvial fan would be converted to tidal marsh and tidal channel habitats. One acre of impoundment is being converted to older alluvial fan. This impact is *less than significant* because alluvial fan and muted marsh habitats are abundant throughout Suisun

Marsh, and because tidal marsh has higher ecological value than diked marsh for the target species for habitat enhancement (e.g. California clapper rail, estuarine fish, etc.).

At Upper Spring Branch Creek, less than 2 acres of impoundment and degraded younger alluvial fan/seasonal wetland will be managed to ensure the structural integrity of the impoundment and continued storage of water. This impact is *less than significant* because maintenance activities will not substantially change or remove any of the impoundment habitat for the target (e.g. seasonal wetland plants, rare invertebrates).

- See discussion in (b) above. The habitat restoration and enhancement projects would in c. some cases convert areas of one wetland type (e.g. diked marsh) to another wetland type (e.g. tidal marsh). In other cases, non-wetland areas (e.g. quarry) would be converted to wetlands (e.g. seasonal wetlands). No federally jurisdictional wetlands would be converted to non-jurisdictional wetland. The species-specific gains and losses would not correspond acre-for-acre with wetland type conversion, because few of the species affected occur in only one habitat. Most wildlife species move around a lot and use multiple habitats. Suisun shrews, Clapper rails and black rails are the exception, however those species would not be adversely impacted by Goat Island marsh tidal conversion. They are indirectly impacted by disturbances (trails, helicopters, spray crews, etc.). The actual vegetation type in Goat Island Marsh would experience minor change in the short term; it currently is composed primarily of tule and cattail and reed, and will remain so. The project would replace some reed (invasive) with shallow submerged native vegetation (positive change, part of the plan). The conversions would not adversely affect special-status plants (except positively in long-term, not CEQA impact/mitigation). As described in item c, the tidal marsh restoration projects (Goat Island and Lower Spring Branch) would incorporate applicable Environmental Commitments from the SMP EIR to avoid any project-related impacts to wetland habitats and plant communities. The project would result in a net increase of wetland habitats. Therefore this impact would be *less than significant*.
- d. The Proposed Project work at the headquarters would not impact the movement or migration of resident or migratory wildlife. The habitat restoration and enhancement projects will improve connectivity between estuarine, seasonal wetland, and upland habitats. Construction activities may temporarily inhibit the movement of resident or migratory wildlife during the construction period, but wildlife would be able to once again move freely once construction is complete. Therefore, this impact is *less than significant*.
- e. Plan and policy compliance is described in detail in Section 2.10, Land Use. As described in that section, the proposed Project would comply with all applicable local resource protection policies and ordinances. Therefore, it would have *no impact*.
- f. The Proposed Project would comply with the BCDC Bay Plan and the Suisun Marsh Plan and would therefore have *no impact*.

4.5 Cultural Resources

Checklist Items: Would the project		Significant Impact	Less Than Significant Impact With Mitigation	Less Than Significant Impact	No Impact
a.	Cause a substantial adverse change in the significance of an historical resource as defined in CEQA Guidelines §15064.5?				
b.	Cause a substantial adverse change in the significance of an archaeological resource pursuant to CEQA Guidelines §15064.5?				
C.	Directly or indirectly destroy a unique paleontological resource or site, or unique geologic feature?				
d.	Disturb any human remains, including those interred outside of formal cemeteries?				

4.5.1 Setting

The Central Valley is rich with prehistoric resources and prehistoric sites have been discovered throughout the county including shell mounds, milling sites, pottery, and worked stone artifacts. The majority of Solano County was inhabited by a loosely associated group who referred to themselves as the Patwin. A small area of the eastern portion of the County may have been inhabited by the Plains Miwok. ¹¹

Archaeological Resource Service (ARS 1989) conducted an archaeological assessment in February 1989 to evaluate the potential significance of cultural resources at Rush Ranch for the preparation of the 1990 Rush Ranch Enhancement and Management Plan. Potentially significant cultural sites/artifacts reported by ARS include the following:

¹¹ County of Solano, *Solano County General Plan*, November 2008, page RS-41.

¹² Katherine Flynn, William Roop, Dennis Gosser, Archaeological Resource Service, *An Archaeological Evaluation of Rush Ranch, Solano County, California (ARS 88-98),* February 1989.

- Site 1 (88-98-1) is located near Spring Branch Creek, at the base of what is presently colloquially referred to as Indian Grinding Rock Hill. The site consists of a series of five or six low bedrock outcrops with at least 24 mortar depressions, with additional depressions suspected to be buried beneath soil flow or obscured by thick marsh vegetation. These outcrops are located at the western end of the lensatic Tehama formation where it surfaces at the upland/marsh boundary. The outcrops are surrounded by dark colored, charcoal stained middens that contain both freshwater and marine shellfish remains. In the middens, ARS also observed chipped stone waste flakes and tools. Flicks of obsidian, basalt, petrified wood, Franciscan chert, and quartzite, some bearing use wear, were found, as well as a nearly complete, late-prehistoric corner-notched projectile point.
- Site 2 (88-98-2) consists of a large grouping of Domengine Sandstone outcrops located upslope from Grizzly Island Road east of the bowl formed at the base of Suisun Hill. While more than seven separate boulders are present, only one boulder outcrop contains two natural vesicles which have been modified by human grinding into mortars. The size and shape of these mortar depressions is different from that seen at Site 1. No stone artifacts or discolored soil deposits were seen here.

Rush Ranch is associated with locally significant figures Hiram Rush, an early pioneer in the Suisun City/Fairfield area, and his son Benjamin Rush.¹³ None of the buildings associated with Hiram Rush are extant today. Buildings at the headquarters area of the project site formerly included the Rush Ranch main house. This structure, which was determined to be ineligible for the California Register of Historical Resources and the National Register of Historic Places, was demolished in 2007 prior to the construction of the existing Nature Center. Extant ranch buildings at the headquarters area associated with Benjamin Rush and his ranching activities from 1875 to 1920 include the hay barn, vehicle shed, blacksmith shop, and a small "mail-order" house known as the "kit" house. These buildings have not been evaluated for eligibility for the California or National Registers.

Paleontological resources are fossilized remains of plants and animals, and associated deposits. The geologic characteristics of an area help to determine its sensitivity for paleontological resources.

4.5.2 Discussion

a. As discussed above, the Rush Ranch main house, which was determined to be ineligible for the California Register of Historical Resources and the National Register of Historic Places, was demolished in 2007. The horse stable was replaced shortly thereafter. The existing hay barn, blacksmith shop and "kit" house on the project site date from the era of Benjamin Rush and are

¹³ Ward Hill, Architectural Historian, Historic Architecture Survey Report of the Rush Ranch House, 3521 Grizzly Island Road, Suisun City, CA 94585, Solano County, California, February 2006.

potentially of historic significance, but these buildings would not be affected by the proposed Project.

b. As discussed above, there are two known archaeological sites at the Rush Ranch Open Space Preserve. Neither of these archaeological sites would be affected by the project.

However, the project site is located in Suisun Marsh and surrounded by sloughs on three sides, the type of water-oriented setting that often has evidence prehistoric activity. The evaluation by Archaeological Resource Service states that the potential for prehistoric settlements on the site is high, and found two archaeological sites. Therefore, it is likely that undiscovered subsurface archaeological resources exist on the project site. Some project components would involve earth disturbance, which could affect subsurface archaeological resources. Solano County requires the following mitigation be implemented to address the potential for any subsurface resources that may be exposed during excavation. With implementation of this measure, any archaeological resources of significance would be properly managed to reduce the impact to a level of less than significant. Therefore, the impact would be *less than significant with mitigation incorporated*.

Mitigation Measure CR-1

For each component of the project that would involve earth disturbance to previously undisturbed areas, the project proponent shall conduct a pre-excavation archaeological testing program as described in this paragraph, and shall provide access to the project site to a Yocha Dehe Tribal Monitor during excavation activities as described in the following paragraph. All pre-excavation testing shall be performed by a qualified archaeological consultant, and shall meet the Secretary of the Interior Standards. The proponent shall submit a copy of the pre-excavation report to the County and Yocha Dehe Tribal monitor

For all components of the project that have not been the subject of a pre-excavation testing program, a Yocha Dehe Tribal Monitor shall be provided access to the project site during excavation activity. If any subsurface resources are uncovered, work in the immediate vicinity shall be stopped and the County's Resource Management Department notified.

In the case of both pre-excavation archaeological studies and on-site monitoring during construction, the project proponent shall seek to avoid damaging effects on the resource. Preservation in place to maintain the relationship between the artifact(s) and the archaeological context is the preferred manner of mitigating impacts on an archaeological site, if feasible. However, if in-place mitigation or avoidance of the resource is determined by the County to be infeasible, a data recovery plan, which makes provisions for adequate recovery of culturally or historically consequential information about the site, shall be prepared and adopted prior to any additional excavation being undertaken. Such studies shall be submitted to the California Historical Records Information System (CHRIS). If Native American artifacts are indicated, the studies shall also be submitted to the Native American Heritage Commission.

c. No paleontological survey of the site was conducted. The proposed Project involves excavation at various locations, which could encounter older alluvium. Therefore, the following mitigation measure shall be implemented to reduce potentially significant impacts to paleontological resources to a *less-than-significant impact level with mitigation* incorporated.

Mitigation Measure CR-2

If subsurface paleontological resources are encountered during project excavation, excavation shall halt in the vicinity of the resources and the County Department of Resource Management contacted. Workers shall avoid altering the artifacts in their context. A paleontologist shall be contacted to evaluate the resource and its stratigraphic context if deemed necessary by the county. If potentially significant paleontological resources are found, "standard" samples shall be collected and processed by a qualified paleontologist to recover micro vertebrate fossils. If significant fossils are found and collected, they shall be prepared to a reasonable point of identification. Any significant fossils collected, along with an itemized inventory of these specimens, shall be deposited in a museum repository for permanent curation and storage. A report documenting the results of the monitoring and salvage activities, and the significance of the fossils, if any, shall be prepared. The report and inventory, when submitted to the lead agency, shall signify the completion of the program to mitigate impacts on paleontological resources.

Title to all abandoned archaeological sites and historic or cultural resources on submerged lands of California is vested in the State and under the jurisdiction of the CSLCZCSLC (Public Resources Code section 6316).section6316). Therefore, the Project Manager shall inform the County promptly should any cultural resources be discovered on State lands, and the County shall inform the State Lands Commission.

d. There are no formal cemeteries known to occur on or near the Project site. It is considered a low probability that human remains would be discovered during construction. In the unlikely event that human remains should be encountered during excavation of proposed Project elements, all excavation activity must cease and the Solano County Coroner's Office must be contacted immediately. State Health and Safety Code 7050.5 requires that no further disturbance shall occur until the county coroner has made a determination of origin and disposition pursuant to Public Resources Code Section 5097.98. If the coroner determines that the burial is prehistoric, the Native American Heritage Commission must be contacted and appropriate disposition of the human remains determined. Compliance with this requirement would ensure the impact is reduced to a *less-than-significant level*.

4.6 Geology and Soils

Checl	Checklist Items: Would the project		Less Than Significant Impact With Mitigation	Less Than Significant Impact	No Impact
a.					
1)	Rupture of a known earthquake fault, as described on the most recent Alquist-Priolo Earthquake Fault Zoning Map issued by the State Geologist for the area or based on other substantial evidence of a known fault? (Refer to Division of Mines and Geology Special Publication 42.)				
2)	Strong seismic ground shaking?				
3)	Seismic-related ground failure, including liquefaction?				
4)	Landslides?				
b.	Result in substantial soil erosion or the loss of topsoil?				
C.	Be located on a geologic unit or soil that is unstable, or that would become unstable as a result of the project, and potentially result in on- or off-site landslide, lateral spreading, subsidence, differential settlement, liquefaction or collapse?				
d.	Be located on expansive soil, as defined in Table 18-1-B of the Uniform Building Code (1994), creating substantial risks to life or property?				
e.	Have soils incapable of adequately supporting the use of septic tanks or alternative wastewater disposal systems				

where sewers are not available for the		
disposal of wastewater?		

4.6.1 Setting

Site Soils

Site soils include upland, alluvial fan, and marsh soils. These soils are summarized in Table GEO-1, below. The headquarters area is located on upland and alluvial fan soils. The proposed stream restoration areas are located on alluvial fan soils. The Goat Island Marsh is located in marsh soils. Marsh soils include both mineral and peat soils.

Geotechnical Conditions

Existing Studies. A geotechnical investigation was performed for the construction of the Nature Center at Rush Ranch in November 2005 by KC Engineering (KC Engineering Consultants 2006). Four exploratory borings were drilled in the vicinity of the proposed Nature Center for the purpose of determining surface and subsurface soil conditions for construction purposes. The maximum depth of the borings was 31.5 feet below ground surface. "Based on our field exploration and laboratory investigation, the surface and subsurface soil conditions vary across the site. Generally, the subsurface soils consist of 1 to 4 feet of gray brown to red brown soft to firm sand clay overlying red brown, very dense clayey sand to a depth of 13 feet below ground surface. Further underlying the site is yellow brown, firm to stiff clay to a depth of 23.5 feet overlying dark yellow brown, medium dense clayey sand to the maximum depths explored of 31.5 feet." (KC Engineering, 2006)

Ground water was encountered in these borings at a depth of 23.5 feet. The KC Engineering report recommendations are discussed in that document. It concluded the site was feasible for the Nature Center Construction. The report provided recommendations for all of the design elements of the structure. Construction of the Rush Ranch Nature Center was completed in 2007.

Table GEO-1. Rush Ranch Soils and Characteristics

NRCS Soil Classification:	Erosion Hazard	Runoff
<u>Terrestrial Soils – Uplands</u>		
Millsholm loam (MmE, 15-30% slopes)	Moderate	Medium
Millsholm loam, moderately deep variant (MnC,	Slight	Medium
2-9% slopes;)		
Millsholm loam, moderately deep variant (MnE,	Moderate	Medium
9-30% slopes)		
Gaviota sandy loam (GaG2, 30-75% slopes,	High to Very High	Rapid to Very Rapid
eroded)		
Altamont clay (AcC, 2-9% slopes)	Slight	Slow to Medium
Altamont clay (AcE, 9-30% slopes)	Moderate	Medium
Altamont clay (AcF2, 30-50% slopes, eroded)	Moderate	Medium to Rapid
Clear Lake clay (CeB, 2-5% slopes)		
Antioch-San Ysidro complex (AoC,2-9% slopes)	Slight	Slow
Antioch-San Ysidro complex, thick surface (AsC,	Slight	Medium
2-9% slopes)		
Borrow Pit (B.P.)	Slight	Medium
<u>Terrestrial Soils – Active Alluvial Fans</u>		
Solano loam, dark surface variant (Sm, nearly	None	Very Slow
level)		
Marsh Soils		
Joice muck (Ja, nearly level)	Slight	Ponded
Tamba mucky clay (Ta, nearly level)	Slight	Ponded
Reyes silty clay (Re, nearly level)	Slight	Ponded

Source: US Department of Agriculture, Soil Conservation Service, Soil Survey of Solano County, California, May 1977.

4.6.2 Discussion

a, c.

- 1) No portion of the Project site is located in an Alquist Priolo Special Studies Zone (USGS 1993) therefore the site is not considered to be subject to fault rupture hazards. *no impact* would occur.
- The upland areas of the Project site, including the headquarters area, are subject to low intensity seismic shaking. Any new or restored structures subject to human occupancy located in the headquarters area would be designed to current building codes, which incorporate seismic resistant design standards. The wetland areas of the Project site are subject to strong seismic shaking (ABAG Earthquake Shaking Potential Map, accessed online, January 21, 2013

http://gis.abag.ca.gov/Website/ShakingPotential/index.html

- 3) The upland areas of the Project site, including the headquarters area, are subject to low to very low liquefaction hazards. Any new or restored structures subject to human occupancy would be located in the headquarters area and designed to current building codes, which incorporate foundation engineering design standards. The wetland areas of the Projects site are subject to moderate liquefaction hazards (ABAG Earthquake Shaking Potential Map, accessed online. January 21, 2013 http://gis.abag.ca.gov/website/liquefactionsusceptibility/index.htm). However, no habitable structures are proposed for those areas. Therefore, the impacts of liquefaction to Project elements would be *less than significant*.
- 4) The hillslopes may be subject to landslide hazards but have not been mapped for landslides hazards (http://gis.abag.ca.gov/website/LandslideCGS/index.html). The headquarters area is located on alluvial fans separated from the steeper slopes by Grizzly Island Road and a long gently sloping area some distance from the steeper slopes, and all existing, new, or restored structures subject to human occupancy would be located in the headquarters area. The marsh wetland areas of the Project site are not subject to landslide hazards. Therefore, the impact of potential landslides to Project elements would be *less than significant*.
- b. Construction of the site drainage improvements and habitat restoration and enhancement projects would involve grading that could result in erosion. This impact is addressed in the Hydrology discussion, and **Mitigation Measure HYDRO-1**, also applies to this impact. **This impact is less than significant with mitigation incorporated.**
- d. Some of the clay slopes in the headquarters area may be expansive. Standard foundation engineering would include measures to eliminate any effects of expansive soils to any new buildings. Therefore this impact would **be less than significant**.
- e. The headquarters area is already served by a septic system. As described in Section 2.16 of this Initial Study, that system is functioning properly. Therefore there would be *no impact* with respect to soils septic treatment capabilities.

4.7 Greenhouse Gas Emissions

Check	dist Items: Would the project	Significant Impact	Less Than Significant Impact With Mitigation	Less Than Significant Impact	No Impact
a.	Generate greenhouse gas emissions, either directly or indirectly, that may have a significant impact on the environment?				
b.	Conflict with an applicable plan, policy or regulation adopted for the purpose of reducing the emissions of greenhouse gases?				

4.7.1 Setting

Gases that trap heat in the atmosphere are referred to as greenhouse gas (GHG) emissions because they capture heat radiated from the sun as it is reflected back into the atmosphere, similar to a greenhouse. The accumulation of GHG emissions has been implicated as a driving force for Global Climate Change. Definitions of climate change vary between and across regulatory authorities and the scientific community, but in general can be described as the changing of the earth's climate caused by natural fluctuations and the impact of human activities that alter the composition of the global atmosphere. Both natural processes and human activities result in the generation of GHG emissions.

The major concern is that increases in GHG emissions are causing Global Climate Change. Global Climate Change is a change in the average weather on earth that can be measured by wind patterns, storms, precipitation, and temperature. Although there is disagreement as to the speed of global warming and the extent of the impacts attributable to human activities, the vast majority of the scientific community now agrees that there is a direct link between increased GHG emissions and long term global temperature increases. Potential global warming impacts in California may include, but are not limited to, loss in snow pack, sea level rise, more extreme heat days per year, more high ozone days, more large forest fires, more drought years, impacts to agriculture, changes in disease vectors, and changes in habitat and biodiversity.

In California, GHGs are defined to include carbon dioxide (CO_2) , methane (CH_4) , nitrous oxide (N_2O) , sulfur hexafluoride (SF_6) , perfluorocarbons (PFCs), nitrogen trifluoride (NF_3) , and hydrofluorocarbons. To account for the warming potential of GHGs, GHG emissions are quantified

and reported as CO₂ equivalents (CO2e). The effects of GHG emission sources (i.e., individual projects) are reported in metric tons per year of CO2e.

Regulatory Framework

In 2006, California passed the California Global Warming Solutions Act of 2006 (Assembly Bill No. 32; California Health and Safety Code Division 25.5, Sections 38500, et seq., also known as AB 32), which requires the California Air Resources Board (CARB) to design and implement emission limits, regulations, and other measures, such that statewide GHG emissions will be reduced to 1990 levels by 2020.

In June, 2008, CARB published its Climate Change Draft Scoping Plan (CARB, 2008a). The Climate Change Draft Scoping Plan reported that CARB met the first milestones set by AB 32 in 2007: developing a list of early actions to begin sharply reducing GHG emissions; assembling an inventory of historic emissions; and establishing the 2020 emissions limit. After consideration of public comment and further analysis, CARB released the Climate Change Proposed Scoping Plan in October 2008 and adopted the plan in December (CARB, 2008b and 2008c).

The Climate Change Proposed Scoping Plan included recommended actions that were developed to reduce GHG emissions from key sources and activities while improving public health, promoting a cleaner environment, preserving our natural resources, and ensuring that the impacts of the reductions are equitable and do not disproportionately impact low-income and minority communities. These measures, shown below in Table GHG-1 by sector, also put the State on a path to meet the long-term 2050 goal of reducing California's GHG emissions to 80 percent below 1990 levels. These measures were presented to and approved by CARB on December 11, 2008.

Table GHG-1. List of Recommended Actions by Sector

Measure No. Transport	Measure Description ation	GHG Reductions (Annual Million Metric Tons CO ₂ e)
T-1	Pavley I and II – Light Duty Vehicle Greenhouse Gas Standards	31.7
T-2	Low Carbon Fuel Standard (Discrete Early Action)	15
T-3 ¹	Regional Transportation-Related Greenhouse Gas Targets	5
T-4	Vehicle Efficiency Measures	4.5
T-5	Ship Electrification at Ports (Discrete Early Action)	0.2
T-6	Goods Movement Efficiency Measures. Ship Electrification at Ports System-Wide Efficiency Improvements	3.5
T-7	Heavy-Duty Vehicle Greenhouse Gas Emission Reduction Measure – Aerodynamic Efficiency (Discrete Early Action)	0.93

		GHG Reductions (Annual Million
Measure No.	Maggura Docgrintian	Metric Tons
T-8	Measure Description Medium- and Heavy-Duty Vehicle Hybridization	CO₂e) 0.5
T-9	High Speed Rail	1
	and Natural Gas	-
E-1	Energy Efficiency (32,000 GWh of Reduced Demand)	15.2
	Increased Utility Energy Efficiency Programs More Stringent Building & Appliance Standards Additional Efficiency and Conservation Programs	
E-2	Increase Combined Heat and Power Use by 30,000 GWh (Net reductions include avoided transmission line loss)	6.7
E-3	Renewables Portfolio Standard (33% by 2020)	21.3
E-4	Million Solar Roofs (including California Solar Initiative, New Solar Homes Partnership and solar programs of publicly owned utilities) Target of 3000 MW Total Installation by 2020	2.1
CR-1	Energy Efficiency (800 Million Therms Reduced Consumptions) Utility Energy Efficiency Programs Building and Appliance Standards Additional Efficiency and Conservation Programs	4.3
CR-2	Solar Water Heating (AB 1470 goal)	0.1
Green Bui	ldings	
GB-1	Green Buildings	26
Water		
W-1	Water Use Efficiency	1.4†
W-2	Water Recycling	0.3†
W-3	Water System Energy Efficiency	2.0†
W-4	Reuse Urban Runoff	0.2†
W-5	Increase Renewable Energy Production	0.9†
W-6	Public Goods Charge (Water)	TBD†
Industry		
I-1	Energy Efficiency and Co-Benefits Audits for Large Industrial Sources	TBD
I-2	Oil and Gas Extraction GHG Emission Reduction	0.2
I-3	GHG Leak Reduction from Oil and Gas Transmission	0.9
I-4	Refinery Flare Recovery Process Improvements	0.3

Measure No.	Measure Description	GHG Reductions (Annual Million Metric Tons CO ₂ e)
I-5	Removal of Methane Exemption from Existing Refinery Regulations	0.01
Recycling	and Water Management	
RW-1	Landfill Methane Control (Discrete Early Action)	1
RW-2	Additional Reductions in Landfill Methane Increase the Efficiency of Landfill Methane Capture	TBD†
RW-3	High Recycling/Zero Water Commercial Recycling Increase Production and Markets for Compost Anaerobic Digestion Extended Producer Responsibility Environmentally Preferable Purchasing	9†
Forests		
F-1	Sustainable Forest Target	5
High Glob	al Warming Potential (GWP) Gases	
H-1	Motor Vehicle Air Conditioning Systems: Reduction of Refrigerant Emissions from Non-Professional Services (Discrete Early Action)	0.26
H-2	SF ₆ Limits in Non-Utility and Non-Semiconductor Applications (Discrete Early Action)	0.3
H-3	Reduction of Perfuorocarbons in Semiconductor Manufacturing (Discrete Early Action)	0.15
H-4	Limit High GWP Use in Consumer Products Discrete Early Action (Adopted June 2008)	0.25
H-5	High GWP Reductions from Mobile Sources Low GWP Refrigerants for New Motor Vehicle Air Conditioning Systems Air Conditioner Refrigerant Leak Test During Vehicle Smog Check Refrigerant Recovery from Decommissioned Refrigerated Shipping Containers Enforcement of Federal Ban on Refrigerant Release during Servicing or Dismantling of Motor Vehicle Air Conditioning Systems	3.3
H-6	High GWP Reductions from Stationary Sources High GWP Stationary Equipment Refrigerant Management Program:	10.9

Measure No.	Measure Description	GHG Reductions (Annual Million Metric Tons CO ₂ e)
	Refrigerant Tracking/Reporting/Repair Deposit Program Specifications for Commercial and Industrial Refrigeration Systems Foam Recovery and Destruction Program SF Leak Reduction and Recycling in Electrical Applications Alternative Suppressants in Fire Protection Systems Residential Refrigeration Early Retirement Program	
H-7	Mitigation Fee on High GWP Gases	5
Agricultur	e	
A-1	Methane Capture at Large Dairies	1.0†

¹ This is not the SB 375 regional target. CARB will establish regional targets for each Metropolitan Planning Organization (MPO) region following the input of the regional targets advisory committee and a consultation process with MPO's and other stakeholders per SB 375.

4.7.2 Discussion

a,b.

Significance Thresholds

The 1999 BAAQMD CEQA Guidelines do not address GHG emissions and the BAAQMD 2010 thresholds that have been set aside by the writ of mandate did not require quantification of GHG emissions from construction. This analysis will identify the Proposed Project construction and/or as project operational emissions as significant if the project emissions would conflict with the AB 32 State goals for reducing GHG emissions. The potential for the project to conflict with AB 32 goals is assessed by determining if the project would: conflict with any of CARB's 39 recommended actions (Table GHG-1); result in emissions that would be equivalent to the size of major facilities that are required to report GHG emissions (25,000 metric tons/year of CO2e) to the State and Federal governments; not be inherently energy efficient; or conflict with an applicable plan, policy, or regulation of an agency adopted for the purpose of reducing GHG emissions.

As described above, four types of analyses are used to determine whether the project could conflict with the State goals for reducing GHG emissions. The analyses are as follows:

[†] GHG emission reduction estimates are not included in calculating the total reductions needed to meet the 2020 target.

- Any potential conflicts with the CARB's thirty-nine (39) recommended actions (Table AQ-2).
- The relative size of the project. The project's GHG emissions will be compared to the size of major facilities that are required to report GHG emissions (25,000 metric tons/year of CO2e)14 to the State; and the project size will be compared to the estimated GHG reduction state goal of 174 million metric tons per year of CO2e emissions by 2020. As noted above, the 25,000 metric ton annual limit identifies the large stationary point sources in California that make up approximately 94 percent of the stationary emissions. If the project's total emissions are below this limit, its total emissions are equivalent in size to the smaller projects in California that as a group only make up six percent of all stationary source emissions. It is assumed that the activities of these smaller projects generally would not conflict with the State's ability to reach AB 32 overall goals. In reaching its goals, CARB will focus upon the largest emitters of GHG emissions.
- The basic energy efficiency parameters of a project to determine whether its design could be inherently energy efficient.
- Potential conflicts with an applicable plan, policy, or regulation of an agency adopted for the purpose of reducing the emissions of GHGs.

Impact Analysis

Primarily, because of the small size of the project, the project would not conflict with implementation of State goals for reducing GHG emissions and would thereby not have a negative effect on Global Climate Change.

The Proposed Project would result in a few months of construction activities (primarily restoration of marsh areas) and potential increases in the number of annual visitors to Rush Ranch (see Table AQ-2). As with other individual and relatively small projects (i.e., projects that are not cement plants, oil refineries, electric generating facilities/providers, co-generation facilities, or hydrogen plants or other stationary combustion sources that emit more than 25,000 metric tons/year of CO2e), the specific emissions from this project would not be expected to individually have an impact on Global Climate Change (AEP, 2007). Furthermore, GHG impacts are considered to be exclusively cumulative impacts; there are no non-cumulative GHG emission impacts from a climate change perspective (CAPCOA, 2008).

¹⁴ The State of California has not provided guidance as to quantitative significance thresholds for assessing the impact of GHG emissions on climate change and global warming concerns. Nothing in the CEQA Guidelines directly addresses this issue.

With regard to GHG significance threshold Item A, the project does not pose any apparent conflict with the CARB recommended actions (see Table GHG-1).

With regard to GHG significance threshold Item B, project construction GHG emissions have been estimated using the Road Construction Emissions Model, Version 7.1.2. Project construction GHG emissions would be approximately 930 tons of CO2 (844 metric tons of CO2e). Using the same techniques as described for the estimation of criteria pollutant emissions in Table AQ-2, the operational emissions from the increase in project visitors (vehicles) would be 322 tons per year of CO2e.

The project would not be classified as a major source of GHG emissions (actually construction emissions would be less than one percent of the lower reporting limit, which is 25,000 metric tons/year of CO2e). When compared to the overall State reduction goal of approximately 174 million metric tons/year of CO2e, the construction emissions for the project (844 metric tons/year of CO2e or less than 0.001 percent of the State goal) are quite small and would not conflict with the State's ability to meet the AB 32 goals. The maximum annual construction emissions (844 metric tons of CO2e) and the maximum annual operational emissions (322 tons per year of CO2e) are not only far below the 25,000 metric tons/year reporting limit but they are also below the very restrictive BAAQMD 2010 GHG threshold that has been set aside by the writ of mandate. The BAAQMD 2010 GHG threshold was 1,100 metric tons per year and was the most restrictive GHG threshold adopted (although only temporarily) in any of the air districts in California. The Air Quality Appendix provides details for the GHG estimates. The construction emissions were estimated using the Roadway Construction Emissions Model (version 7.1.2). The operational emissions were estimated based on assumed annual increases in the vehicles visiting Rush Ranch with implementation of the Project.

With regard to GHG significance threshold Item C, the Proposed Project would not be inherently energy inefficient because it is located near Interstates 80 and 680 and Highway 12 that access major population areas. As far as construction, more than half of the excavated materials would be used at the property, less than half would be exported to off-site locations.

With regard to GHG significance threshold Item D, the construction would occur in the unincorporated area of Solano County. Neither the increases uses of Rush Ranch nor the restoration construction would be expected to conflict with any local or state GHG plans, policies, or regulations.

The comparison of the project impacts with of GHG significance thresholds indicates that the proposed Project would not conflict with the State goals in AB 32 or any applicable plans, and therefore, this impact would be **less than significant**.

4.8 Hazards and Hazardous Materials

Checklist Items: Would the project		Significant Impact	Less Than Significant Impact With Mitigation	Less Than Signifi- cant Impact	No Impact
a.	Create a significant hazard to the public or the environment through the routine transport, use, or disposal of hazardous materials?				
b.	Create a significant hazard to the public or the environment through reasonably foreseeable upset and accident conditions involving the release of hazardous materials into the environment?				
c.	Emit hazardous emissions or handle hazardous or acutely hazardous materials, substances, or waste within one-quarter mile of an existing or proposed school?				
d.	Be located on a site which is included on a list of hazardous materials sites compiled pursuant to Government Code Section 65962.5 and, as a result, would it create a significant hazard to the public or the environment?				
e.	For a project located within an airport land use plan or, where such a plan has not been adopted, within two miles of a public airport or public use airport, would the project result in a safety hazard for people residing or working in the project area?				
f.	For a project within the vicinity of a private airstrip, would the project result in a safety hazard for people residing or working in the project area?				
g.	Impair implementation of, or physically interfere with, an adopted emergency response				

	plan or emergency evacuation plan?		
h.	Expose people or structures to a significant risk of loss, injury or death involving wildland fires, including where wildlands are adjacent to urbanized areas or where residences are intermixed with wildlands?		

4.8.1 Setting

Hazardous waste includes household and industrial products that cannot be safely disposed of in the trash or poured down sinks or storm drains. This includes used motor oil, batteries, solvents, poisons, chemicals, oil- and latex-based paints, and automotive fluids.

No contaminated areas within the project site or its immediate vicinity are listed in the California Department of Toxic Substances Control (DTSC) Envirostor Database, the State Water Resources Control Board List of Leaking Underground Storage Tank Sites (GeoTracker database), or the State Water Resources Control Board list of solid waste disposal sites with waste constituents above hazardous waste levels outside the waste management unit.

Within Solano County there are several locally and regionally important airports: Travis Air Force Base (AFB), Nut Tree Airport, Rio Vista Municipal Airport, Travis Aero Club. The Federal Aviation Administration (FAA) has jurisdiction over the permitting of airports and establishes standards for their construction and operation. State Law requires the preparation of airport land use compatibility plans (ALUCPs) that address potential airport and land use conflicts for each publicuse and military airport in California. The Solano County Airport Land Use Commission (ALUC) is the agency in Solano County empowered by state law to prepare the ALUCP for airports and heliports in the county.

The nearest schools are located in Suisun City, more than one mile to the north of the project site.

4.8.2 Discussion

- a. None of the Proposed Project components has the potential to create a significant hazard to the public or the environment through the routine transport, use, or disposal of hazardous materials because no hazardous materials would be associated with the project other than some minor amounts of petroleum products, paints, and common cleaning products. Therefore, this impact would be *less than significant* and no mitigation is required.
- b. During construction activities for the Proposed Project, limited amounts of fuel and other potentially hazardous construction materials would be used on-site. The transport, use, storage, and handling of hazardous waste is highly regulated by federal, state and local requirements. The Solano County Department of Resource Management maintains hazardous materials management plans to address emergency response to incidents involving hazardous materials

handled by a business over 55 gallons, 500 pounds or 200 cubic feet of gas. These plans include an inventory of hazardous materials, which is updated annually. ¹⁵ In addition, the Hazardous Materials Release Response and Inventory Program (California Health and Safety Code Sections 25500-25520) establishes business plans for the handling and release of hazardous materials. Basic information on the location, type quantity, and the health risks of hazardous materials handled, used, stored, or disposed of in the state, which could be accidentally released into the environment, is tracked by the local Certified Unified Program Agency (CUPA) for the use and awareness of hazardous materials responders, firefighters, emergency care providers, regulatory agencies and other interested persons. The Solano County Department of Resource Management is the CUPA for the region. Compliance with the state and county requirements would ensure that use of fuel and potentially hazardous construction materials during construction would not create a hazard to the environment or employees working at Rush Ranch Open Space Preserve. Therefore, the impact of the use of fuels and construction materials would be *less than significant*.

Construction of the project components, could disturb undiscovered contaminated soils and/or groundwater, and expose workers, residents, and visitors at the project site to potentially hazardous materials. Implementation of mitigation measures HAZ-1 and HAZ-2 would properly manage any hazardous materials at the Project site. In addition, the Goat Island marsh and Lower Spring Branch Creek projects, which involve tidal marsh habitat restoration, would incorporate the following Environmental Commitments from the SMP EIR/EIS (Appendix B) to prevent impacts.

- Standard design features and construction practices
- Access points/staging areas
- Stormwater pollution prevention plan (also see HYDRO-1)
- Hazardous materials management plan

With these Environmental Commitments and mitigation measure HAZ-1 and HAZ-2, the impact would be *less than significant with mitigation incorporated*.

Mitigation Measure HAZ-1

For projects in potentially contaminated areas of the ranch headquarters, or projects requiring import or export of fill from the project site, prior to grading permit issuance, soil and groundwater samples shall be obtained by the project applicant or the applicant's consultant in the ranch headquarters area, and analyzed for volatile and extractable hydrocarbons, volatile and extractable organics, pesticides, herbicides, and CAM 17 metals. If soil samples indicate contamination, the contaminated areas shall be remediated in coordination with the Yolo County Environmental Health Services prior to issuance of a grading permit for the contaminated site.

¹⁵ County of Solano, *Solano County General Plan*, November 2008, Chapter 5 Public Health and Safety, page HS-51.

If contaminated soil and/or groundwater are encountered or suspected contamination is encountered during project construction, work shall be stopped in the suspected area of contamination, and the type and extent of the contamination be identified by the project applicant or the applicant's consultant. If necessary, a remediation plan shall be implemented in conjunction with continued project construction. A contingency plan shall be developed and implemented to dispose of any contaminated soil or groundwater. In addition, if groundwater is encountered and any dewatering is to occur at this location, the RWQCB would need to be consulted for any special requirements such as containing the water until it can be sampled and analyzed to ensure that no contaminants are in the groundwater.

Mitigation Measure HAZ-2

Prior to off-site disposal of excavated site soils or fill, site screening, field evaluation, and chemical testing where appropriate and in accordance with Regional Water Quality Control Board (RWQCB) guidelines and permit conditions shall be performed on representative samples of excavated material to determine suitability for re-use or disposal in appropriate landfill facilities. The project sponsor shall comply with all permit conditions regarding disposal or placement of soil and fill excavated from the project site, as well as any additional requirements that are imposed by the County's Resource Management Department.

- c. As discussed above, the nearest schools are located in Suisun City, more than one mile to the north of the project site. There are no schools within one-quarter mile of the Project site. There would be *no impact* and no mitigation is required
- d. The California Department of Toxic Substances Control (DTSC) Envirostor Database, the State Water Resources Control Board List of Leaking Underground Storage Tank Sites (GeoTracker database), and the State Water Resources Control Board list of solid waste disposal sites with waste constituents above hazardous waste levels outside the waste management unit, were reviewed. Based on the data, there are no contaminated areas within the Proposed Project site or its immediate vicinity. The nearest sites identified in the databases are located in Suisun city, more than one mile north of the project site. These contaminated sites would not significantly affect the Project site. The available information does not suggest any historic contamination has occurred either within or near the Rush Ranch Open Space Preserve site that might impact or be impacted by the Proposed Project. Therefore, this impact would be *less than significant*.
- e. The project site is approximately three miles southwest of Travis Air Force Base (AFB), and is within the Airport Influence Area of Travis AFB. The proposed Project would include construction of relatively small structures, but these project structures would not exceed the height of the existing structures on the site, which include windmills and a wind turbine. The Proposed Project would not interfere with air safety or result in a safety hazard for people residing or working in the project area. **No impact** would occur and no mitigation is required.

¹⁶ County of Solano, *Solano County General Plan*, November 2008, Chapter 2 Land Use, Figure LU-6 Airport Influence Areas.

The Travis Air Force Base Land Use Compatibility Plan, adopted by the Solano County Airport Land Use Commission (ALUC, June 13, 2002), delineated several compatibility zones around the Base which prohibit certain land uses within their boundaries. The Plan identifies two wildlife hazard zones, the Bird Strike Hazard Zone and the Waterfowl Hazard Zone C/Outer Perimeter, which contain specific development requirements. The Bird Strike Hazard Zone is delineated by a radius 14,500 feet from the runway centerlines. The Outer Perimeter is located five miles from the farthest edge of the Air Force Base's air operations area (AOA), which the FAA recommends for any hazardous wildlife attractant if the attractant could cause hazardous wildlife movement into or across the approach or departure airspace. The Project site is located outside the Bird Strike Hazard Zone but within the newly created Waterfowl Hazard Zone C/Outer Perimeter. A bird hazard assessment (see Appendix D) has been prepared to address the concerns of the ALUC and the Base and to evaluate the potential increase in use of the proposed Project by bird species hazardous to aircraft.

The attached Bird Hazard Assessment analyzed the changes to habitat conditions and bird use within the Rush Ranch Project areas and summarized below:

- Suisun Hill Hollow (SHH): Significantly reduced bird strike hazards by converting a large, open-water seasonal pond (attractive to larger flocks of waterfowl, geese, and other water birds) to vegetated seasonal alkali scrub (attractive to small numbers of water birds and low-hazard-rating shorebird and song bird species) up to 7 acres
- Goat Island Marsh (GIM) and Lower Spring Branch Creek (LSBC): Reduced hazard through elimination of prolonged standing water/ponding (attractive to waterfowl, geese, and other water birds) and conversion to a normal tidal hydrologic regime, with larger extent of short marsh habitat; but expansion of tidal and subtidal channels a small SAV pond may continue to provide some attraction to waterfowl, geese and other waterbirds) up to 95 acres.
- Upper Spring Branch Creek (USBC): No change to slight possible increase in attractiveness of the area to certain species such as song birds, hawks and owls because of the increased area of tall riparian vegetation. This restoration work will not change/increase populations levels of birds species that are considered hazardous for aircraft strikes, but such species may spend more time on the site than under current conditions. The attractiveness of the area for higher hazard ducks and geese will be minimized through fencing of the impoundment and reducing the amount of short grazed grassland vegetation up to 24 acres.

In summary, the habitat restoration at Rush Ranch will result in vegetation communities that favor species using riparian habitats and secretive tidal marsh species. Most significantly, it will effect a reduction in aggregations of waterfowl around ponds. Thus, habitat restoration at Rush Ranch is expected to reduce bird hazards to Travis Air Force Base aircraft. **No impact** to Travis Air Force Base operations are anticipated. No mitigation required.

- f. There are no known private airstrips within the project vicinity; therefore, the Proposed Project has no potential to cause safety hazards associated with private airstrips for people residing or working in the project area. There would be **no impact** and no mitigation is required.
- g. Major evacuation routes are located along major interstates, freeways and major north-south and east-west roads. The Proposed Project activities and facilities have no potential to permanently impact emergency evaluation plans or emergency response plans. The Project would not alter existing public roads or rights-of-way. Delivery of Project materials and off-haul of excavated materials would occur on local and regional roadways in compliance with applicable laws. The Proposed Project would not have any potential to interfere with emergency response or emergency evacuation plans, and *no impact* would occur. No mitigation is required.
- h. The Project would be implemented on the existing Rush Ranch Open Space Preserve. Much of the upland area of Rush Ranch east of Grizzly Island Road is designated as a "High" Wildland Fire Hazard Area in the Solano County General Plan. The Project site is not located in an area where wildlands are adjacent to urbanized areas or where residences are intermixed with wildlands. There is one caretaker's residence on the site, but the Project would not alter the existing level of wildland fire risk to this existing residence. The project would not involve additional residences. The project would include prescribed burning, to be conducted according to standard procedures to control the risk of fire spreading beyond the prescribed area. As discussed in 2.14 Public Services, these procedures would limit the risk that the fire would spread out of control. For these reasons, the project would not substantially change the existing level of exposure of people or structures to a significant risk of loss, injury, or death involving wildland fires. This impact would be *less than significant*, and no mitigation is required.

¹⁷ County of Solano, *Solano County General Plan*, November 2008, Chapter 5 Public Health and Safety, Figure HS-9 Wildland Fire Hazard Areas.

4.9 Hydrology and Water Quality

Checklist Items: Would the project			Less Than Significant Impact With Mitigation	Less Than Signifi- cant Impact	No Impact
a.	Violate any water quality standards or waste discharge requirements?				
b.	Substantially deplete groundwater supplies or interfere substantially with groundwater recharge such that there would be a net deficit in aquifer volume or a lowering of the local groundwater table level (e.g., the production rate of preexisting nearby wells would drop to a level which would not support existing land uses or planned uses for which permits have been granted)?				
C.	Substantially alter the existing drainage pattern of the site or area, including the alteration of the course of a stream or river, in a manner which would result in substantial erosion or siltation on- or off-site?				
d.	Substantially alter the existing drainage pattern of the site or area, including through the alteration of the course of a stream or river, or substantially increase the rate or amount of surface runoff in a manner that would result in flooding on-or off-site?				
e.	Create or contribute runoff water which would exceed the capacity of existing or planned stormwater drainage systems or provide substantial additional sources of polluted runoff?				
f.	Otherwise substantially degrade water quality?				
g.	Place housing within a 100-year flood hazard area as mapped on a Federal Flood Hazard Boundary or Flood Insurance Rate Map or other flood hazard delineation map?				
h.	Place within a 100-year flood hazard area structures that would impede or redirect flood flows?				
i.	Expose people or structures to a significant risk of loss, injury, or death involving flooding, including				

	flooding as a result of the failure of a levee or dam?		
j.	Be subject to inundation by seiche, tsunami, or mudflow?		

4.9.1 Setting

Hydrology

The hydrology of Rush Ranch is characterized by small seasonal creeks draining upland hillslopes and active and inactive alluvial fans, gradating to tidal and non-tidal wetlands fringing Suisun, First Mallard, and Second Mallard Sloughs. The northern portion of the Rush Ranch uplands is drained by a small ephemeral creek called Suisun Hill Hollow. Suisun Hill Hollow is unique among the Rush Ranch drainages in that it contains a perennial spring at its head. This spring is currently impounded by a berm east of Grizzly Island Road. Suisun Hill Hollow flows into Goat Island Marsh, a diked, non-tidal, brackish marsh that is separated from Suisun Slough by a low levee and non-operational water control structures at its northeast and southwest corners. While minimal tidal flows may move through the non-operational water control structures, Goat Island Marsh is functionally non-tidal.

In the area of the Rush Ranch headquarters, stormwater drainage ditches have been graded into the upland hillslopes to help drain water away from the headquarters. These ditches currently flow through the portion of the headquarters area used for horse paddocks before draining into Goat Island Marsh (IS-5).

The southern portion of the Rush Ranch uplands is drained by Spring Branch Creek, a drainage which begins on private property to the east before flowing onto the Rush Ranch property. Appropriately, Spring Branch Creek has a number of springs in its headwaters, but all of these springs appear to be seasonal in nature. The labels "Upper" and "Lower" Spring Branch Creek refer, respectively, to the portions of the creek that are upstream and downstream of Grizzly Island Road. Lower Spring Branch Creek flows into the brackish tidal wetlands that surround First Mallard Slough. Tidal flows move in and out of the tidal marshes through ditches as well as the historic tidal channels branching from First and Second Mallard Sloughs.

Goat Island Marsh is diked off from tidal action, though inoperable water control structures at its northeast and southwest corners facilitate a small range of muted tidal exchange between the Marsh and Suisun Slough. Tides reach Lower Spring Branch Creek through First Mallard Slough. A culvert and berm across the creek's floodplain near the fluvial-tidal interface constrain tidal flow into Lower Spring Branch Creek. An L-shaped levee upstream of the berm/culvert limits tidal action to a linear channel (the borrow ditch for the levee) and largely prevents tidal inundation of an area that would otherwise be tidal marsh.

Other smaller local watersheds drain the northern portions of Rush Ranch uplands to form similar (and often, similarly impacted) fluvial-tidal ecotones to SBC. One of these watersheds, Suisun Hill Hollow, is located north of the main ranch complex, and drains into the diked marsh near Goat Island. Two impoundments are in line with this channel – one immediately upstream of Grizzly

Island Road, and a second formed by a pedestrian trail that crosses the ephemeral channel floodplain downstream of the road (upstream of Goat Island Marsh). A culvert underneath the trail transmits flows downstream to Goat Island Marsh.

Sea Level Rise. Global climate change has resulted and will continue to result in global mean sea level rise. Local mean sea level rise predictions for San Francisco Bay include up to 16 inches by 2050 and up to 55 inches by 2099 (San Francisco Bay Conservation and Development Commission 2009). In addition, global sea level rise predictions include up to 78.7 inches by 2100 (Allison et al. 2009). The largest 2009 high-tide differential documented within Suisun Bay is 1.7 inches (National Oceanic and Atmospheric Administration 2009). Thus, sea level rise for the Suisun Bay area would equate to up 17.7 inches at high tide in 2050 and up to 80.4 inches at high tide in 2099 (USBR et al. 2011).

Groundwater

Past groundwater monitoring efforts at Rush Ranch (WRA and PWA 1990) have encountered groundwater in the alluvium of saline marine sediments with elevated salt concentrations. Groundwater salinity is strongly influenced by precipitation and its attendant soil saturation: one well higher in the watershed had summer salinities up to 11 pt and winter salinities of around 7 ppt, while a well relatively lower in the watershed had a summer salinity of 3.5 ppt and a winter salinity of only 1 ppt.

Several small, seasonal springs are located in the hillsides within the Spring Branch Creek watershed. Some spring flows are captured by the impoundments within the Spring Branch Creek Valley; others express themselves as facultative wetland vegetation along lower alluvial hillslopes upslope of ordinary high water marks.

The head of Suisun Hill Hollow contains the only known perennial spring on the Rush Ranch property. Flows from this spring are captured in an impoundment that gradually draws down over the dry season due to evapotranspiration. This spring has been measured to have salinities below 5 ppt during the summer dry season; wet season salinity at this spring is likely lower.

The Rush Ranch headquarters utilizes a well to provide drinking, stock watering, and irrigation water for the property. SLT's Land Steward estimates that the average groundwater level in the well is approximately 15 feet below the surface based on on-site experience placing and managing groundwater pumps.

Upland Water Quality

Water quality in the seasonal creeks that drain Rush Ranch (e.g. Suisun Hill Hollow and Spring Branch Creek) is largely contingent upon two factors: (1) the relative proportion of creek flow that is stored in impoundments and (2) the degree to which cattle can access the impoundments and the active creek channel/floodplain. Little data on water quality have been collected in the upland drainages, but observation by SLT staff, ESNERR scientists, and others have indicated the following trends:

• At Rush Ranch, summer salinity levels vary widely between impoundments based on the underlying soil type. The impoundments are typically warmer, more saline, and eutrophic in summer, and cooler, less saline, and less eutrophic in the winter.

- During the summer drawdown period, salinity in the impoundments generally increases and water levels decrease. The drawdown of the impoundments results in the deposition of salt crusts and algae mats along the formerly inundated edges of the impoundments.
- Aerial photos indicate that some impoundments, particularly the upstream impoundment in Suisun Hill Hollow, get saline enough over the summer to host halophilic bacteria (similar to the "pink" salt ponds around San Francisco Bay).
- Summertime salinity in the impoundments is likely too high for healthy use by cattle and calves.

The more access cattle have to impoundments and creek channels/floodplains, the poorer the water quality in both. Cattle tend to rest (and defecate) in shady areas during the summer, however they may congregate in the wet areas, particularly during the heel fly season. This use enriches the creeks and impoundments with nutrients, and the resulting soil erosion increases turbidity.

Tidal Marsh Water Quality

Water quality in tidal marshes at Rush Ranch is primarily driven by two elements: tidal flows reaching the site through Suisun, Montezuma, Cutoff, and First/Second Mallard Sloughs, and stormwater flows from the upland watersheds. The primary water quality constituents of concern at Rush Ranch are described below. Water quality in Goat Island Marsh typically approximates conditions in Suisun Slough, but the limited tidal mixing likely impacts water quality (particularly temperature and dissolved oxygen) during the warm summer months.

Salinity

Water column salinity in First and Second Mallard Slough ranges from .01-10.3 PPT, with lower values found in winter and spring (NERR 2008-2012). Salinity is one of the most managed water quality parameters in Suisun Marsh (USBR et al. 2011). Monthly salinity objectives have been set at Eastern Suisun Marsh monitoring sites, including Montezuma Slough near Belden's Landing.

Water Temperature

According to the NERR monitoring stations on First and Second Mallard Slough, Water temperatures range from 4.2 and 27.2°C (NERR 2008-2012). The Regional Water Quality Control Board (RWQCB) developed temperature quality objectives in order to help control major thermal power-plant cooling discharges (USBR et al. 2011). Objectives include (1) any increase in surface water temperature must be less than 4°F(outside a mixing zone) (2) a change in 25% of the cross section of a river must be less than 1°F (USBR et al. 2011).

рН

pH ranges between 6.8 and 8.3 at the First Mallard and Second Mallard monitoring stations (NERR 2008-2012). Local productivity and diurnal variability drives pH levels in Suisun Marsh (Ferner 2012).

Dissolved Oxygen

Dissolved oxygen ranges between.3-13.4 mg/L at the First and Second Mallard monitoring station (NERR 2008-2012). Low dissolved oxygen, which could be deleterious to fish, was a greater threat

prior to technical improvements and regulation of wastewater discharge in Suisun Marsh. Other factors limiting the occurrence of low dissolved oxygen includes tidal mixing and the subsequent lack of water stratification. However, periodic hypoxic (low dissolved oxygen) events do occasionally occur in areas of restricted tidal flushing, including Goat Island Marsh. Further some of these hypoxic events have been associated with fish kills adjacent to Rush Ranch (Ferner 2011). DO in Suisun Slough can also decrease in response to the seasonal flood-drain cycles implemented by duck clubs in the vicinity (WWR 2011).

Turbidity

Because of threshold declines in suspended sediment supply in Suisun Marsh and the estuary as a whole (Schoellhammer 2011), the delivery of suspended sediment to the estuary has decreased in recent decades. Suspended sediment is essential for marsh accretion, especially with consideration of accelerated sea level rise. Despite reductions in sediment supply, Suisun Marsh remains a turbid estuary, which may impact phytoplankton productivity (Ferner 2011).

Contaminants

The main contaminant concern in Suisun Marsh related to existing elevated levels and production of methylmercury, which may cause risks to ecological and human health (CDFG 2011). High elevation tidal marsh and floodplain environments influence production of methyl mercury, as well as open water habitats to a lesser degree (Wiener et al. 2003). In the last 40 years, methylmercury concentrations have remained stable, however restoration of tidal marshes may lead to an increase in methylmercury production (Ferner 2011). The production of methylmercury in tidal marshes is an area of active research and is discussed further below under "Impacts and Mitigations."

Nutrients

Water column nutrient measurements from multiple sites and seasons in Suisun Marsh from 2004 to 2007 provide a basis for existing nutrient ranges in tidal marsh areas at Rush Ranch (Parker and Cohen 2011). The highest nutrient concentrations within Suisun Marsh were found in western sloughs, near Rush Ranch (Parker and Cohen 2011). This may because western sloughs are in close proximity to the City of Fairfield wastewater discharge facilities, where they have previously discharged advanced secondarily treated sewage into one of the western sloughs (Boynton Slough) (SFBWQCB 2010).

4.9.2 Discussion

a, f) The Proposed Project could degrade water quality as described below:

Construction Impacts

The construction of the various facility improvements and upgrades at the Rush Ranch headquarters would involve earthmoving activities. While these earthmoving activities would be conducted during the dry season and are not located within the vicinity of any water courses, there would be a possibility of sediments and construction contaminants (i.e. fuel, lubricants, engine oil) becoming mobilized and entering nearby water bodies if unchecked. The implementation of the Goat Island Marsh, Suisun Hill Hollow, and Upper/Lower Spring Branch Creek habitat restoration/enhancement projects would involve multiple construction elements

such as levee breaches, impoundment berm reduction/removal, trail construction, and more. Figures IS-6 through IS-12) Remobilization of sediments into the water column caused by restoration activities such as levee breaching and grading can lead to temporary, localized increases in suspended sediment concentrations, which can in turn impact DO levels.

Because of the short duration of construction, limited extent of local construction activities, implementation of the appropriate best management practices, and the implementation of Mitigation Measures 2.9-2 and 2.9-3 to minimize and control erosion, these temporary water quality impacts would be *less than significant with mitigation*. The Goat Island Marsh and Lower Spring Branch Creek projects also would incorporate an erosion and sediment control plan, as specified in the Environmental Commitments in the SMP EIR (Appendix B):

Operational Impacts

All Project-related operational impacts to water quality described in this section would be related to long-term operation of the habitat restoration and enhancement projects.

Salinity

Goat Island Marsh is connected to Suisun Bay through Suisun Slough. Modeling referenced in the Suisun Marsh Plan EIR/EIS (RMA 2009 in USBR et al. 2011) indicated that even a much larger restoration than that being proposed at Goat Island Marsh (7,500 ac vs. 80 ac) would not significantly affect salinity in Suisun Slough or elsewhere throughout the marsh. Seasonal magnitude of salinity in the Marsh would continue to be governed primarily by Delta outflow and operation of the Suisun Marsh Salinity Control Gates (SMSCG). Additionally, the seasonal salinity pattern (determined primarily by Delta outflow) would remain similar, and any potential change to salinity should not reduce the value of Marsh channel water for managed wetlands flood and drain operations. The models predict that salinity changes due to tidal restoration at Suisun Marsh monitoring locations would be much less than the maximum allowed by monthly objectives. Also, any change in salinity would be substantially less than 10% of the objectives at those locations. Therefore, changes to salinity in both the Marsh and upstream are expected to be *less than significant*.

Methylmercury (MeHg)

Studies indicate that tidal wetland habitat produces and exports less methylmercury than managed wetlands (USBR et al. 2011). Unfortunately, authoritative studies comparing methylmercury production and export among tidal and non-tidal wetlands are lacking. There is no evidence to conclude that tidal restoration at Goat Island Marsh would lead to increased problems with methylmercury for fish and wildlife (and consumers). One preliminary, unpublished account focusing on water entering and leaving the newly tidal Blacklock area suggests an overall reduction in the export of methylmercury in water. This result must also remain preliminary and unsubstantiated. Some experts suspect an actual benefit of less methylmercury being exported by tidal marshes than from existing habitat may occur. However, ultimately it is not the amount of inorganic or even organic mercury in sediment or in water that is most critical, but the amount of organic mercury that appears in representative, resident organisms and that enters the food chain. As yet there are insufficient data to conclude that those amounts would increase with tidal restoration (USBR et al. 2011).

It is reasonable to assume that tidal wetland restoration at Goat Island Marsh would not result in increased methylmercury compared to the baseline export of mercury (total or methyl-) in sediment or soils from managed wetlands to tidal sloughs during flood and drain activities. The Suisun Marsh Plan EIR/EIS (USBR et al. 2011) calls for sediment and fish monitoring of methylmercury at several restoration sites. Ongoing information from these and other efforts can be used adaptively to correct long-term construction and management plans and activities associated with restoration. This impact is therefore *less than significant*.

Mitigation Measure HYDRO-1

Prior to issuance of a grading permit, a stormwater pollution prevention plan (SWPPP) shall be developed by a qualified civil engineer or a California Qualified SWPPP Developer or QSD and implemented prior to construction. The objectives of the SWPPP shall be to (1) identify pollutant sources associated with construction activity and project operations that may affect the quality of stormwater and (2) identify, construct, and implement stormwater pollution prevention measures to reduce pollutants in stormwater discharges during and after construction. The Solano Land Trust and/or their contractor(s) shall develop and implement a spill prevention and control plan as part of the SWPPP to minimize effects from spills of hazardous, toxic, or petroleum substances during construction of the project. Implementation of this measure would comply with state and federal water quality regulations. The SWPPP shall be kept on site during construction activity and during operation of the project and would be made available upon request to representatives of the RWQCB and the CSLC. The SWPPP would include but is not limited to:

- A description of potential pollutants to stormwater from erosion,
- Management of dredged sediments and hazardous materials present on site during construction (including vehicle and equipment fuels),
- Details of how the sediment and erosion control practices comply with state and federal water quality regulations, and
- A description of potential pollutants to stormwater resulting from operation of the project.

Mitigation Measure HYDRO-2

The applicant shall establish staging areas for equipment storage and maintenance, construction materials, fuels, lubricants, solvents, and other possible contaminants in coordination with resource agencies. Practices and procedures for construction activities along city and county streets shall be consistent with the policies of the affected local jurisdiction.

Where possible, staging of equipment, fuels and other potentially hazardous materials shall be located at the ranch headquarters within existing parking areas. All other potential staging areas for equipment or construction materials shall have a stabilized entrance and exit and would be located at least 100 feet from bodies of water unless site-specific circumstances do not allow such a setback, in which case the maximum setback possible shall be used. If an off-road site is chosen, qualified biological and cultural resources personnel shall survey the selected site to verify that no sensitive resources would be disturbed by staging activities. If sensitive resources are found, an appropriate buffer zone shall be staked and flagged to avoid impacts. If impacts on sensitive

resources cannot be avoided, the site shall not be used and staging will be located at the headquarters area within existing parking areas.

Where possible, no equipment refueling or fuel storage shall take place within 100 feet of a body of water. Vehicle traffic shall be confined to existing roads and the proposed access route. Ingress and egress points shall be clearly identified in the field using orange construction fence. Work shall not be conducted outside the designated work area.

- b) The design for Suisun Hill Hollow project includes the option of developing the spring with either a standard spring-box or shallow well with associated piping located at the existing spring-fed impoundment upstream of Grizzly Island Road. Spring boxes are a standard agricultural infrastructure that diverts water to a cattle trough and prevents cattle from accessing and trampling the spring. If needed, the spring-box would provide a watering source for cattle that would be eliminated with the planned removal of the impoundment berm. Development of the spring could result in decreasing flows available to the adjacent wetlands and downstream floodplain/seasonal wetland habitats. Impacts to flow from this spring would be *less than significant with mitigation incorporated* with implementation of Mitigation Measure BIO-6.
- c, d) The Solano Land Trust proposes to install storm water management improvements in and around the headquarters to reduce water accumulation and soil saturation in areas of moderate to heavy public use and to minimize the potential for pollutant discharge into sensitive marsh habitats Figure IS-11 and IS-12). The new drainage features are described in section 3.4.2 by phase of construction. These proposed changes would reduce storm water flow volumes, direct flows away from heavy use areas, reduce storm water accumulation within public access areas, travel corridors and work areas, minimize potential for discharge of pollutants to downslope tidal wetlands, and separate surface runoff from the entrance road and gravel areas from nutrient enriched runoff from the corrals. These changes would benefit stormwater conveyance and downstream water quality, and as such have no adverse impact on hydrology or water quality.

The proposed habitat restoration projects at Suisun Hill Hollow would change the manner in which surface water runoff drains to receiving waters. Currently, the impoundments at Suisun Hill Hollow impede full expression of the storm hydrograph by capturing storm flows behind earthen dams. The impoundments decrease peak flows, which are necessary to facilitate geomorphic processes habitats for plants, invertebrates, and other species that are targeted for enhancement in portions of Rush Ranch. The impoundments also reduce the amount of water that is available to support target seasonal creek and wetland habitats downstream. Once the impoundments are reduced/removed, the stream hydrographs would more closely resemble their "natural" (unimpeded) hydrograph, with higher peak flows that can move more water downstream. These changes would benefit local habitats, and as such would have no adverse impact on hydrology and water quality.

Restoration of Goat Island Marsh would result in the construction of two breaches at the marsh's northeast and southwest corners. Ebb tidal currents from Goat Island Marsh would enter Suisun Slough, which is over 500 ft wide and is one of the main tidal sloughs that drains east-central Suisun Marsh. Maximum ebb flows at the mouth of Suisun Slough downstream of Goat Island Marsh are more than 15,000 cubic feet per second (cfs) (BOR 2011). Ebb flows from the

approximately 80-acre Goat Island Marsh site are expected to be minimal relative to flows within the Slough. Tidal currents exiting the larger, northeast breach must cross the Slough and at least 70 ft of outboard tidal marsh in order to reach the levee on the opposite side of the Slough, which is highly unlikely given the distance and the considerable ebb flows within the Slough itself. Tidal currents exiting the smaller, southeast breach would be deflected and slowed by existing tidal marsh around First Mallard Slough before turning west to enter Suisun Slough. In both cases, flows exiting Goat Island Marsh would make a less than significant contribution to ebb flows within Suisun Slough and as such are not expected to contribute to erosion of levees along the slough, so this impact would be *less than significant*.

- e) The development of a small (4,000 ft²) staging area along the east side of Grizzly Island Road and an expanded trail in the East Hills will contribute a minimal proportion of stormwater runoff to the existing drainage ditch along the road. The staging area and trail expansion would be designed and constructed according to the best management practices described above in Mitigation Measures HYDRO-1 and HYDRO-2. Finally, the Proposed Project includes improvements to existing stormwater drainage systems in the headquarters area that would reduce the amount of polluted runoff. The small size of these features and their proposed construction and maintenance methods would result in this impact being *less than significant*.
- g) The Proposed Project would not place housing in a 100-year flood hazard area as mapped on a Federal Flood Hazard Boundary or Flood Insurance Rate Map or other flood hazard delineation map, resulting in *no impact*.
- h) The improvements at the Rush Ranch headquarters would not place within a 100-year flood hazard area structures that would impede or redirect flood flows. Stormwater drainage would be improved at the headquarters area and the Suisun Hill Hollow and Spring Branch Creek projects would remove existing impediments to flood flows. The Goat Island Marsh project would involve the construction of a boardwalk within the 100-year flood hazard area. This feature would be designed so as not to impede flood flows, thus resulting in a *less-than significant impact*.
- i) The Proposed Project would not expose people or structures to a significant risk of loss, injury, or death involving flooding, including flooding as a result of the failure of a levee or dam, resulting in **no impact**.
- j) The entire Project area could potentially be inundated by Tsunami, but there would be no increase in risk over current conditions. The boardwalk planned as part of the Goat Island Marsh project would not host a temporary or permanent shelter for Rush Ranch visitors. Therefore, the impact would be **less than significant**.

4.10 Land Use and Planning

Che	ecklist Items: Would the project	Significant Impact	Less Than Significant Impact With Mitigation	Less Than Signifi- cant Impact	No Impact
a.	Physically divide an established community?				
b.	Conflict with any applicable land use plan, policy, or regulation of an agency with jurisdiction over the project (including, but not limited to the general plan, specific plan, local coastal program, or zoning ordinance) adopted for the purpose of avoiding or mitigating an environmental effect?				
C.	Conflict with any applicable habitat conservation plan or natural community conservation plan?				

4.10.1 Setting

The Rush Ranch Open Space Preserve is within two County zoning districts: the terrestrial (eastern) portion of the site, is in the Agriculture - Suisun Marsh -160 (A-SM-160) use district and the tidal marsh (western) portion is in the Marsh Preservation (MP) use district (refer to Zoning Map). Land use designations in the Solano County General Plan are Agriculture for the terrestrial (eastern) portion of the site, and Marsh for the tidal marsh (western) portion, both with a Resource Conservation Overlay.

A Use Permit and Marsh Development Permit was granted in 1990 (U-90-29, MD 90-05) for the facility to implement the Rush Ranch Management Plan, including required revisions regarding the caretaker facility. The current project requires an amendment to the Use and Marsh Development Permit.

In the A-SM-160 use district, a Use Permit is required for marsh oriented recreation, marsh education, and a special events facility that has more than 12 events per year or more than 150 attendees. Agriculture including grazing, a primary dwelling, and public open space areas are allowed by right. In the Marsh Preservation (MP) use district, a Use Permit is required for marsh oriented recreation, marsh education, and restoration of tidal, managed, and seasonal wetlands. Public assembly uses are not allowed. Agriculture including grazing, a primary dwelling, and public open space areas are allowed by right.

The proposed Project site and Associated Projects are located within the Suisun Marsh Local Protection Program (LPP). Under the Suisun Marsh Protection Act, Solano County and other

agencies having jurisdiction within the Suisun Marsh are required to bring their policies, regulations, programs and operating procedures into conformity with the provision of the Suisun Marsh Protection Act and the Suisun Marsh Protection Plan through the preparation of a Local Protection Program. Solano County's component of the Local Protection Program includes General Plan policies and other polices, programs and regulations to preserve and enhance the wildlife habitat of the Suisun Marsh and to assure retention of upland areas adjacent to the marsh in uses compatible with its protection.

The San Francisco Bay Conservation and Development Commission (BCDC) has jurisdiction on San Francisco Bay includes all sloughs, marshlands between mean high tide and 5 feet above mean sea level, tidelands, submerged lands, and land within 100 feet of the Bay shoreline. Projects approved by BCDC must be consistent with its master-planning document, the Bay Plan. The Suisun Marsh Local Protection Program is a more specific application of the policies of the BCDC Bay Plan because of the unique characteristics of the Suisun Marsh. In event of policy conflict between the Bay Plan and Protection Plan, the policies of the Protection Program control.

Section 15125(d) of the CEQA Guidelines requires that the proposed project must be consistent with the Delta Plan¹⁹ and its regulatory policies. The Delta Plan is a comprehensive, long-term management plan for the Delta. Required by the 2009 Delta Reform Act, it creates new rules and recommendations to further the state's coequal goals for the Delta: Improve statewide water supply reliability, and protect and restore a vibrant and healthy Delta ecosystem, all in a manner that preserves, protects and enhances the unique agricultural, cultural, and recreational characteristics of the Delta. Rush Ranch is located within Suisun Marsh under the jurisdiction of the Delta Plan. The project site is also identified as a habitat restoration priority in the Delta Plan.

The Project site and Associated Projects are surrounded by sloughs on the north, west, and south boundary, with private hunting clubs and state run wildlife reserves across the channel. The site is bounded by private rangeland to the east.

There are no habitat conservation plans or natural community conservation plans applicable to the project site.

4.10.2 Discussion

BCDC, 2012. San Francisco Bay Plan. Available on the internet at: http://www.bcdc.ca.gov/laws plans/plans/sfbay plan#25, accessed 3 January 2013.

Delta Stewardship Council, 2013 . The Delta Plan. Available online at http://deltacouncil.ca.gov/delta-plan-0, accessed October 10, 2015.

- a. The proposed Project is located within the existing Rush Ranch Open Space Preserve. Existing nearby uses consist of sloughs to north, west, and south, and rangeland to the east. None of the project components has the potential to divide an existing community. There would be *no impact*.
- b. The Project would be located within the Rush Ranch Open Space Preserve, which is designated in the General Plan as Agriculture and Marsh with a Resource Conservation Overlay, and are within the Agriculture Suisun Marsh -160 (A-SM-160) and Marsh Preservation (MP) use districts. Portions of the Project site are located within the Suisun Marsh Local Protection Program (LPP).

County General Plan Policies

The proposed Project would be implemented at the existing Rush Ranch Open Space Preserve, which functions as an open space preserve, public recreation facility, and grazing land. Goals and policies in the Solano County General Plan pertaining to the Proposed Project are listed below.

- Agriculture Goal AR.G-2: Preserve and protect the county's agricultural lands as irreplaceable resources for present and future generations.
- Agriculture Policy AG.P-3: Encourage consolidation of the fragmented pattern of agricultural preserves and contracts established under the Land Conservation Act (Williamson Act) and the retention of agricultural preserves and contracts in agricultural, watershed, and marshland areas.
- Agriculture Policy AG.P-19: Require agricultural practices to be conducted in a manner that minimizes harmful effects on soils, air and water quality, and marsh and wildlife habitat.
- Resources Goal RS.G-1: Manage and preserve the diverse land, water, and air resources of the county for the use and enrichment of the lives of present and future generations.
- Resources Goal RS.G-2: Ensure continued presence and viability of the county's various natural resources.
- Resources Goal RS.G-3: Repair environmental degradation that has occurred, and seek an optimum balance between the economic and social benefits of the county's natural resources.
- Resources Goal RS.G-4: Preserve, conserve, and enhance valuable open space lands that
 provide wildlife habitat; conserve natural and visual resources; convey cultural identity;
 and improve public safety.
- Resources Policy RS.P-1: Protect and enhance the county's natural habitats and diverse plant and animal communities, particularly occurrences of special-status species, wetlands, sensitive natural communities, and habitat connections.
- Resources Policy RS.P-2: Manage the habitat found in natural areas and ensure its ecological health and ability to sustain diverse flora and fauna.

- Resources Policy RS.P-3: Focus conservation and protection efforts on high-priority habitat areas depicted in Figure RS-1 [the project site is identified as "High Value Vernal Pool Conservation Areas" in Figure RS-1].
- Resources Policy RS.P-4: Together with property owners and federal and state agencies, identify feasible and economically viable methods of protecting and enhancing natural habitats and biological resources.
- Resources Policy RS.P-7: Preserve and enhance the diversity of habitats in marshes, delta to maintain these unique wildlife resources.
- Resources Policy RS.P-8: Protect marsh waterways, managed wetlands, tidal marshes, seasonal marshes, and lowland and grasslands because they are critical habitats for marsh-related wildlife and are essential to the integrity of the marshes.
- Resources Policy RS.P-9: Encourage restoration of historic marshes to wetland status, either as tidal marshes or managed wetlands. When managed wetlands are no longer used for waterfowl hunting, restore them as tidal marshes.
- Resources Policy RS.P-10: The County shall preserve and enhance wherever possible the
 diversity of wildlife and aquatic habitats found in the Suisun Marsh and surrounding
 upland areas to maintain these unique wildlife resources.
- Resources Policy RS.P-11: The County shall protect its marsh waterways, managed and natural wetlands, tidal marshes, seasonal marshes and lowland grasslands that are critical habitats for marsh-related wildlife.
- Resources Policy RS.P-12: Existing uses should continue in the upland grasslands and cultivated areas surrounding the critical habitats of the Suisun Marsh in order to protect the Marsh and preserve valuable marsh-related wildlife habitats. Where feasible, the value of the upland grasslands and cultivated lands as habitat for marsh-related wildlife should be enhanced.
- Resources Policy RS.P-13: Agriculture within the Primary Management Area of the Suisun Marsh should be limited to activities compatible with, or intended for, the maintenance or improvement of wildlife habitat. These include extensive agricultural uses such as grain production and grazing. Intensive agricultural activities involving removal or persistent plowing of natural vegetation and maintenance of fallow land during part of the year should not be permitted.
- Resources Policy RS.P-14: Agricultural uses consistent with protection of the Suisun Marsh, such as grazing and grain production, should be maintained in the Secondary Management Area [the project site is identified as "Secondary Management Areas" in Figure RS-3]. In the event such uses become infeasible, other uses compatible with protection of the Marsh should be permitted.
- Resources Policy RS.P-19: Within the watershed of the Suisun Marsh, the County shall encourage sound agricultural practices that conserve water quality and the riparian vegetation.

- Resources Policy RS.P-41: Provide trail links and an integrated trail system to connect people to accessible open spaces and to regional trail routes.
- Resources Policy RS.P-46: Encourage local farmers and ranchers to incorporate recreational and educational activities that provide visitor-oriented opportunities into agricultural land, in areas deemed appropriate for such opportunities.
- Resources Policy RS.P-48: Maintain and expand public access and recreational activities within the Suisun Marsh consistent with applicable marsh policies and the protection of wildlife resources.
- Park and Recreation Goal 1: Preserve and manage a diverse system of regional parks and natural resources for the enjoyment of present and future County residents and park visitors.
- Park and Recreation Goal 2: Promote, develop and manage diversified recreational facilities to meet the regional recreation needs of the County.
- Park and Recreation Objective 3: Identify, preserve and manage significant regional recreation and natural areas.

Project Compliance with County General Plan Policies

The Proposed Project would preserve agricultural land and continue agricultural practices that minimize impacts to natural resources, which is consistent with Agriculture Goal AR.G-2 and Agriculture Policies AG.P-3 and AG.P-19. The project would preserve natural resources including land and water, preserve open space, continue existing uses in upland grasslands, limit agriculture to grazing, provide trails, incorporate recreational and educational activities that provide visitor-oriented opportunities into agricultural land, and provide public access, which is consistent with Resources Goals RS.G-1, RS.G-2, RS.G-3, and RS.G-4, and Resources Policies RS.P-1, RS.P-2, RS.P-3, RS.P-4, RS.P-7, RS.P-8, RS.P-9, RS.P-10, RS.P-11, RS.P-12, RS.P-13, RS.P-14, RS.P-19, RS.P-41, RS.P-46, and RS.P-48. The Project would maintain and enhance parks, and recreational facilities, which is consistent with Park and Recreation Goals 1 and 2 and Park and Recreation Objective 3. The habitat restoration and enhancement projects would enhance habitat diversity and protect and restore natural habitats and degraded marsh areas, which is consistent with the Resource Goals listed above. These projects would enhance natural resources, which is consistent with Park and Recreation Goals 1 and 3. For these reasons, the Proposed Project would be consistent with the County General Plan goals and policies identified above.

Solano County Zoning Ordinance

The Solano County Zoning Ordinance, Section 28.79, contains specific regulations for Resource Protection uses. These include consistency with the County General Plan, controls to prevent offensive noise, odor, dust, fumes, smoke, and vibration, and control of invasive plants. The Proposed Project is consistent with these requirements.

County Zoning Ordinance Section 28.79 contains specific regulations for Recreation, Education, and Public Assembly uses. Requirements applicable to the project include truck- loading areas designed to avoid traffic hazard and congestion, lighting directed away from adjacent properties

and public rights-of-way to prevent offensive light and glare, and parking spaces as required in Section 28.94. The Project would have a truck loading area off the public road (Grizzly Island Road), and would not create offensive light and glare to adjacent properties and public rights-of-way. Section 28.94 requires one parking space per each four persons at capacity for public assembly uses.

As discussed in the Project Description, above, the existing all-weather parking area accommodates up to 22 vehicles, and supplemental and overflow parking can accommodate 353 vehicles during dry conditions. The Proposed Project includes expansion of the all-weather parking capacity to 30-40 vehicles, by converting some of the supplemental parking spaces to all weather spaces, with no net change in total parking spaces. With the project, all-weather parking would be sufficient for 120-160 attendees at a time, at one parking space per four visitors. This would be sufficient for all anticipated public uses identified in Table 1-8, above, with the exception of Picnic Rental and Medium and Large Special Events. Picnic Rental is anticipated yearround, with a maximum of 300 users. Although this would exceed the all-weather parking capacity, it is unlikely that more than 120-160 picnickers would use the site during wet weather; thus, the all-weather parking capacity proposed by the project is anticipated to be sufficient. Special Events could have up to 1,500 visitors, but would be scheduled only during the spring, summer, and fall. At these times, the dry-weather supplemental and overflow parking areas would be available. At one parking space per four visitors, the all-weather supplemental, and overflow parking areas would provide space for 1,500 visitors. Thus, the project would be consistent with the parking requirements of Section 28.94. The Project would also comply with the other zoning regulations for Recreation, Education, and Public Assembly uses.

County Zoning Ordinance Section 28.71 contains specific regulations for Agricultural uses. Requirements applicable to the grazing activities of the Proposed Project include setbacks for accessory buildings and animal shelters as specified in Table 28.22B, Section 28.22.30. The Project would be consistent with these requirements.

BCDC Bay Plan Policies

Relevant goals and policies in the BCDC's Bay Plan pertaining to the Proposed Project are listed below.

Part III - The Bay as a Resource

Water Quality

Policy 3: New projects should be sited, designed, constructed and maintained to prevent or, if prevention is infeasible, to minimize the discharge of pollutants into the Bay by: (a) controlling pollutant sources at the project site; (b) using construction materials that contain nonpolluting materials; and (c) applying appropriate, accepted and effective best management practices, especially where water dispersion is poor and near shellfish beds and other significant biotic resources.

Policy 7: Whenever practicable, native vegetation buffer areas should be provided as part of a project to control pollutants from entering the Bay, and vegetation should be substituted for

rock riprap, concrete, or other hard surface shoreline and bank erosion control methods where appropriate and practicable.

Tidal Marshes and Tidal Flats

Policy 1: Tidal marshes and tidal flats should be conserved to the fullest possible extent. Filling, diking, and dredging projects that would substantially harm tidal marshes or tidal flats should be allowed only for purposes that provide substantial public benefits and only if there is no feasible alternative.

Policy 2: Any proposed fill, diking, or dredging project should be thoroughly evaluated to determine the effect of the project on tidal marshes and tidal flats, and designed to minimize, and if feasible, avoid any harmful effects.

Policy 3: Projects should be sited and designed to avoid, or if avoidance is infeasible, minimize adverse impacts on any transition zone present between tidal and upland habitats. Where a transition zone does not exist and it is feasible and ecologically appropriate, shoreline projects should be designed to provide a transition zone between tidal and upland habitats.

Policy 8: Based on scientific ecological analysis and consultation with the relevant federal and state resource agencies, a minor amount of fill may be authorized to enhance or restore fish, other aquatic organisms, or wildlife habitat if the Commission finds that no other method of enhancement or restoration except filling is feasible.

Part IV - Development of the Bay and Shoreline

Safety of Fills

Policy 4: Adequate measures should be provided to prevent damage from sea level rise and storm activity that may occur on fill or near the shoreline over the expected life of a project. The Commission may approve fill that is needed to provide flood protection for existing projects and uses. New projects on fill or near the shoreline should either be set back from the edge of the shore so that the project will not be subject to dynamic wave energy, be built so the bottom floor level of structures will be above a 100-year flood elevation that takes future sea level rise into account for the expected life of the project, be specifically designed to tolerate periodic flooding, or employ other effective means of addressing the impacts of future sea level rise and storm activity. Rights-of-way for levees or other structures protecting inland areas from tidal flooding should be sufficiently wide on the upland side to allow for future levee widening to support additional levee height so that no fill for levee widening is placed in the Bay.

Recreation

Policy 4: To assure optimum use of the Bay for recreation, the following facilities should be encouraged in waterfront parks and wildlife refuges.

a. In waterfront parks. (1) Where possible, parks should provide some camping facilities accessible only by boat, and docking and picnic facilities for boaters. (2) To capitalize on the attractiveness of their bayfront location, parks should emphasize hiking, bicycling, riding trails,

picnic facilities, swimming, environmental, historical and cultural education and interpretation, viewpoints, beaches, and fishing facilities. Recreational facilities that do not need a waterfront location...(3) Where shoreline open space includes areas used for hunting waterbirds...(4) Public launching facilities for a variety of boats and other water-oriented recreational craft, such as kayaks, canoes and sailboards, should be provided in waterfront parks where feasible. (5) Except as may be approved pursuant to recreation policy 4-b, limited commercial recreation facilities, such as small restaurants, should be permitted... (6) Trails that can be used as components of the San Francisco Bay Trail, the Bay Area Ridge Trail or links between them should be developed in waterfront parks. San Francisco Bay Trail segments should be located near the shoreline unless that alignment would have significant adverse effects on Bay resources; in this case, an alignment as near to the shore as possible, consistent with Bay resource protection, should be provided. Bay Area Ridge Trail segments should be developed in waterfront parks where the ridgeline is close to the Bay shoreline. (7) Bus stops, kiosks and other facilities to accommodate public transit should be provided in waterfront parks to the maximum extent feasible. Public parking should be provided in a manner that does not diminish the park-like character of the site. Traffic demand management strategies and alternative transportation systems should be developed where appropriate to minimize the need for large parking lots and to ensure parking for recreation uses is sufficient. (8) Interpretive information describing natural, historical, and cultural resources should be provided in waterfront parks where feasible. (9) In waterfront parks that serve as gateways to wildlife refuges, interpretive materials and programs that inform visitors about the wildlife and habitat values present in the park and wildlife refuges should be provided. Instructional materials should include information about the potential for adverse impacts on wildlife, plant and habitat resources from certain activities. (10) The Commission may permit the placement of public utilities and services, such as underground sewer lines and power cables, in recreational facilities provided they would be unobtrusive, would not permanently disrupt use of the site for recreation, and would not detract from the visual character of the site.

- c. Historic Buildings in waterfront parks and wildlife refuges should be developed and managed for recreation uses to the maximum practicable extent consistent with the Bay Plan Map policies and all of the following:
 - 1. Physical and visual access corridors between inland public areas, vista points and the shoreline should be created, preserved or enhanced. Corridors for Bay-related wildlife should also be created, preserved and enhanced where needed and feasible.
 - 2. Historic structures and districts listed on the National Register of Historic Places or California Registered Historic Landmarks should be preserved consistent with applicable state and federal Historic Preservation law and should be used consistent with the Bay Plan recreation policies. Public access to the exterior of these structures should be provided. Public access to the interiors of these structures should be provided where appropriate.
 - 3. To assist in generating the revenue needed to preserve historic structures and develop, operate and maintain park improvements and to achieve other important

public objectives, uses other than water-oriented recreation, commercial recreation and public assembly facilities may be authorized only if they would: (a) not diminish recreational opportunities or the park-like character of the site; (b) preserve historic buildings where present for compatible new uses; and (c) not significantly, adversely affect the site's fish, other aquatic life and wildlife and their habitats.

Policy 5: Bay resources in waterfront parks and, where appropriate, wildlife refuges should be described with interpretive signs. Where feasible and appropriate, waterfront parks and wildlife refuges should provide diverse environmental education programs, facilities and community service opportunities, such as classrooms and interpretive and volunteer programs.

Policy 7: Because of the need to increase the recreational opportunities available to Bay Area residents, small amounts of Bay fill may be allowed for waterfront parks and recreational areas that provide substantial public benefits and that cannot be developed without some filling.

Public Access

Policy 3: Public access to some natural areas should be provided to permit study and enjoyment of these areas. However, some wildlife are sensitive to human intrusion. For this reason, projects in such areas should be carefully evaluated in consultation with appropriate agencies to determine the appropriate location and type of access to be provided.

Policy 4: Public access should be sited, designed, and managed to prevent significant adverse effects on wildlife. To the extent necessary to understand the potential effects of public access on wildlife, information on the species and habitats of a Proposed Project site should be provided, and the likely human use of the access area analyzed. In determining the potential for significant adverse effects (such as impacts on endangered species, impacts on breeding and foraging areas, or fragmentation of wildlife corridors), site-specific information provided by the project applicant, the best available scientific evidence, and expert advice should be used. In addition, the determination of significant adverse effects may also be considered within a regional context. Siting, design, and management strategies should be employed to avoid or minimize adverse effects on wildlife, informed by the advisory principles in the Public Access Design Guidelines. If significant adverse effects cannot be avoided or reduced to a level below significance through siting, design and management strategies, then in lieu public access should be provided, consistent with the project and providing public access benefits equivalent to those that would have been achieved from on-site access. Where appropriate, effects of public access on wildlife should be monitored over time to determine whether revisions of management strategies are needed.

Policy 6: Whenever public access to the Bay is provided as a condition of development, on fill or on the shoreline, the access should be permanently guaranteed. This should be done wherever appropriate by requiring dedication of fee title or easements at no cost to the public, in the same manner that streets, park sites, and school sites are dedicated to the public as part of the subdivision process in cities and counties.

Policy 7: Public access improvements provided as a condition of any approval should be consistent with the project and the physical environment, including protection of Bay natural resources, such as aquatic life, wildlife, and plant communities, and provide for the public's safety and convenience. The improvements should be designed and built to encourage diverse Bay-related activities and movement to and along the shoreline, should permit barrier free access for the physically handicapped to the maximum feasible extent, should include an ongoing maintenance program, and should be identified with appropriate signs.

Policy 8: In some areas, a small amount of fill may be allowed if the fill is necessary and is the minimum absolutely required to develop the project in accordance with the Commission's public access requirements.

Policy 9: Access to and along the waterfront should be provided by walkways, trails, or other appropriate means and connect to the nearest public thoroughfare where convenient parking or public transportation may be available. Diverse and interesting public access experiences should be provided which would encourage users to remain in the designated access areas to avoid or minimize potential adverse effects on wildlife and their habitat.

Climate Change Findings and Policies

Policy 7: Until a regional sea level rise adaptation strategy can be completed, the Commission should evaluate each project proposed in vulnerable areas on a case-by-case basis to determine the project's public benefits, resilience to flooding, and capacity to adapt to climate change impacts. The following specific types of projects have regional benefits, advance regional goals, and should be encouraged, if their regional benefits and their advancement of regional goals outweigh the risk from flooding:

d. a natural resource restoration or environmental enhancement project.

The following specific types of projects should be encouraged if they do not negatively impact the Bay and do not increase risks to public safety:

f. a small project;

h. a public park.

Project Compliance with BCDC Bay Plan Policies

Because the Project is a small project that does not involve the siting of critical infrastructure or residential, commercial, or industrial development, only a limited number of BCDC climate change policies are relevant to it. Specifically, Policies 7.d, 7.f, and 7.h are most applicable to the Project as they respectively relate to the encouragement of projects that enhance the environment, are small, and/or are public parks. The habitat restoration/enhancement projects would enhance the environment, and are therefore consistent with these policies.

The Proposed Project would provide vegetated buffer areas and incorporate mitigation measures to protect water quality (discussed in 2.9 Hydrology and Water Quality), which is consistent with BCDC Water Quality Policies 3 and 7. The project would include trails, public access facilities, educational and interpretive facilities near the Bay, and incorporate mitigation measures to

preserve the significance and integrity of historic buildings on the site, which is consistent with BCDC Recreation Policies 4, 5, and 7. The project would include trails and mitigation measures to reduce the impacts of the new trails on wildlife, which is consistent with BCDC Public Access Policies 3, 4, 6, 7, 8, and 9. With incorporation of mitigation measures identified in this Initial Study, the Project would not negatively impact the Bay or increase risks to public safety, and would include natural resources restoration, which is consistent with BCDC Climate Change Policies 7.d, 7.f, and 7.h. In summary, the Proposed Project, incorporating mitigation measures identified in this Initial Study to reduce impacts on historic buildings and biological resources, would be consistent with the BCDC policies above.

The Project would construct an interpretive nature trail (up to 8,200 feet) and boardwalk (up to 600 feet) at Goat Island Marsh. Depending on the length of new trail that is constructed, this would offset some portion of the loss of approximately one mile of the existing levee portion of the Marsh Trail around Goat Island Marsh, which would be necessitated by the marsh restoration. The replacement trails would be located as close to the bay as possible. The project would also construct an interpretive nature trail, boardwalk, and platform at Spring Branch Creek, and a staging area and footpath extension in the East Hills. The Project would restore tidal marshes, maintain transition zones between tidal and upland habitats, and minimize bay fill, which is consistent with BCDC Tidal Marshes and Tidal Flats Policies 1, 2, 3, and 8. The Project would contain measures to accommodate sea level rise in marshes, and would not involve substantial new structures in areas vulnerable to sea level rise, which is consistent with BCDC Safety of Fills Policy 4.

In summary, the impacts associated with the proposed Project would be *less than significant with mitigation* incorporated. (Mitigation measures are identified for specific resource topics elsewhere in this document)

Suisun Marsh Preservation Act, Local Protection Plan

The Suisun Marsh Preservation Act is intended to protect valuable natural resources within the marshland invests BCDC with ultimate authority over its implementation. Under the Act, the marsh consists of "primary" water-covered areas and lowland grasslands, and upland "secondary" areas. Development in the primary areas requires a permit from BCDC. For development in secondary areas, such as Upper Spring Branch Creek, a marsh development permit must be obtained from the local land use regulatory agency (in this case, Solano County). The County may issue a marsh development permit "only if it finds that the proposed development "is consistent with or in conformity with the adopted Local Protection Program [LPP]" _(Section 29503, subd. a)_The local protection program is defined as "those provisions of general or specific plans; ordinances; zoning districts maps; land use regulations, procedures, or controls; or any other programs, standards, or controls that are adopted, undertaken, or carried out by local governments, districts, of LAFCO in and adjacent to the marsh that are submitted by the County to BCDC and meet the requirements and implement the Suisun Marsh Protection Plan at the local level (Section 29111).

Relevant policies from the LPP include:

Wildlife Habitat Management and Preservation Policies

The Suisun Marsh and adjacent uplands provide a unique resource for a wide range of aquatic and wildlife species, due to the occurrence of many diverse habitats in close proximity to each other. The marsh also provides habitat for many rare and endangered plant and animal species.

The tidal marshes, managed wetlands, seasonal marshes and the lowland grasslands of the Suisun Marsh represent a vital resource for many forms of marsh wildlife. Most of the wet islands in the Marsh are managed wetlands that are artificially flooded and cultivated to enhance the production of preferred waterfowl food plants.

The tidal marshes, which occur on the edges of the bays and sloughs, are exposed to the natural daily tidal rhythm. Seasonal marshes are found adjacent to the managed wetlands in several areas. They are low-lying lands that are flooded annually by winter and spring rains, and dry out with the approach of summer. Between the Marsh and adjacent uplands lies a "transition zone" of lowland grasslands, which supports a mixture of plants common to both the wetlands and the upland grasslands. Because of their critical importance to Marsh wildlife these areas should be managed so as to preserve and enhance marsh habitat while limiting agricultural use to practices consistent with wildlife use.

Wildlife habitat within the Suisun Marsh shall be managed and preserved through the following policies:

- 1. The diversity of habitats in the Suisun Marsh and surrounding upland areas should be preserved and enhanced wherever possible to maintain the unique wildlife resource.
- 2. The Marsh waterways, managed wetlands, tidal marshes, seasonal marshes, and lowland and grasslands are critical habitats for marsh-related wildlife and are essential to the integrity of the Suisun Marsh. Therefore, these habitats deserve special protection.
- 3. The eucalyptus groves in and around the Marsh, particularly those on Joice and Grizzly islands, should not be disturbed.
- 4. Burning in the primary management area is a valuable management tool. However, it should be kept to a minimum to prevent uncontrolled fires which may destroy beneficial plant species and damage peat levees, and to minimize air pollution.
- 5. Where feasible, historic marshes should be returned to wetland status, either as tidal marshes or managed wetlands. If, in the future, some of the managed wetlands are no longer needed for waterfowl hunting, they should also be restored as tidal marshes.

Section 9-3. Permits for change of drainage

It shall be unlawful for any person to do any of the following acts within the county without first receiving a written permit therefore from the county engineer:

- (a) Level or relevel agricultural land for irrigation purposes.
- (b) Change the topography of any land in such manner that alters or interferes with existing water drainage.
- (c) Fill, close or divert any storm water drainage channel or water course.
- (d) Use for any purpose or in any manner any levee, embankment, service road, channel, berm, reservoir, canal, protective work or facility constructed by any public agency for flood control, water delivery or drainage, unless permission for the use has been previously granted by the public agency involved.
- (e) Allow any water applied by him for commercial crop irrigation purposes to drain or spill upon the right-of-way of any public street, road or highway, or any district canal or channel.
- (f) To encroach on any designated flood control easement or right-of-way by construction of any building, facilities, pipelines, fences, etc., or permit the installation of any restriction within the prism of any constructed channel which 'would reduce the designated hydraulic capacity, or in any natural channel which restrict its average flow characteristics.
- (g) To do any of the following activities within or in areas adjacent to those, channels flowing or which will flow into the Suisun -Marsh, as more fully shown on that diagram entitled "Protected Channels of the Suisun Marsh Watershed" on file at the Public Works Department and which is incorporated herein as though set forth in full.
 - (1) Newly construct any structure, except that the repair, replacement, reconstruction, improvement or maintenance of any existing structure may be taken unless the county engineer determines that such repair, replacement, reconstruction, improvement or maintenance will result in an increase in flood level, public flood hazard, or increase sedimentation to such an extent that adverse environmental effects will occur in the Suisun Marsh.
 - (2) Fill, grade, excavate, obstruct, close, divert, repair or reconstruct the channel or adjacent area of the channel'. Emergency repairs may be commenced prior to obtaining a permit.
 - (3) Cut or remove vegetation except for:
 - (i) Grazing, cultivation of land, and other agriculturally related activities including cutting or removing vegetation from channels or adjacent areas for agricultural or flood control purposes.
 - (ii) Gardening and landscape activities associated with an established use.

Section 31-300 of the County Grading Ordinance:

o) Except as limited by Chapter 28-33.6 designated watercourse environmental areas, filling, grading, excavating or obstructing the bed or banks of a watercourse and removal of riparian vegetation shall be allowed only where no reasonable alternative is available and, where allowed, shall be limited to the minimum amount necessary.

Project Compliance with Local Protection Plan Policies

The project would restore wetland and riparian areas to natural functions and habitats. This would be consistent with the Wildlife Habitat Management and Preservation Policies promoting preservation and enhancement of the marsh and surrounding upland areas.

The Suisun Hill Hollow Restoration project aims to restore seasonal and tidal wetland habitat by reconnecting tidal, fluvial and upland components and by reinitiating related physical and ecological processes. A primary purpose of the project is to remove barriers to estuarine transgression in order to allow restored marsh to transgress up the gradient as sea level rises. The berms that form impoundments above and below Grizzly Island Road in Suisun Hill Hollow would be lowered to a maximum ponding depth of 1.5-2 feet deep. The purpose of maintaining depressional pools in these areas is to provide the functional equivalent habitat value of the impoundment, while allowing ecological and geomorphic processes such as seed exchange, sediment scouring and deposition, and water and nutrient exchange to occur. Grading associated with this project involves the removal of two degraded berms that impounded stream flows along Suisun Hollow and prevent sea level rise accommodation into the upper sections of the creek. Removal of the old berms is the only feasible alternative suited to reestablishing native alkali seasonal wetland vegetation and rare and uncommon species within dispersal pathways adjacent to the tidal marsh. For example, piping stream flows around the impoundments would not allow natural erosional and depositional dynamics to occur, would be management intensive and cause increased scour. Likewise, there are no feasible alternatives to facilitating sea level rise accommodation without removal (grading) of barriers. Potential impacts on existing rare invertebrate habitat populations within and along the creek swale are mitigated by minimizing the grading area within the project worksite and active replanting of native vegetation assemblages in disturbed areas.

Project Compliance with the Delta Plan Policies

The Delta Plan (Water Code Section 85225) contains regulations for covered actions (including the proposed restoration of Goat Island Marsh). The relevant policies and the project's compliance with the policies are described below..

Policy G P1 (23 CCR Section 5002)- Best Available Science and Adaptive Management: This policy states that covered actions must document the use of best available science. Best available science should be consistent with the criteria listed in the table in Appendix 1A of the Delta Plan regulations. (http://deltacouncil.ca.gov/docs/appendix-1 a), including relevance, inclusiveness, objectivity, transparency and openness, timeliness and peer review. This policy also calls for ecosystem restoration projects to include adequate provisions for continued implementation of adaptive management, appropriate to the scope of the action. This requirement can be satisfied through the development of an adaptive management plan that is consistent with the framework described in Appendix 1B of the Delta Plan (http://deltacouncil.ca.gov/docs/appendix-1 b), along

with documentation of adequate resources to implement the proposed adaptive management process.

Project Compliance: The Proposed Project design would be based on the best available science as evidenced by (a) biological and other resource assessments (e.g., Wetlands and Water Resources [WWR], 2010), (b) the partnership between SLT and the National Estuarine Research Reserve (NERR) who would be conducting most of the monitoring and analysis (see SLT 2014, Rush Ranch Management Plan), and (c) the extensive stakeholder input solicited by SLT prior to drafting this ISMND. An adaptive Management Plan (as required under Delta Plan Policy G P1(23 CCR Section 5002) must be developed for ecosystem restoration projects and must be consistent with the framework described in Appendix 1B of the Delta Plan (http://deltacouncil.ca. gov/docs/appendix-1 b). As part of project development and final design process, such an Adaptive Management Plan would be developed along with documentation of adequate resources to implement the proposed adaptive management process.

Policy ER P2 (23 CCR Section 5006) - <u>Habitat Restoration</u>: This policy states that habitat restoration must occur at appropriate elevations, must use Appendix 4 of the Delta Plan as a guide, and be consistent with Appendix 3 of the Delta Plan regulations, which is an excerpt from the 2011 Draft Ecosystem Restoration Program Conservation Strategy. For example, Appendix 3 of the Delta Plan describes the need to protect valuable habitats through the establishment of a corridor of protected agricultural and natural lands, and for properly functioning tidal marsh habitats to have subtidal channels that link to lower-order intertidal channels thatthat dissect the marsh plain.

Project Compliance: The proposed restoration of tidal flows (Goat Island levee breach; creation and enhancement of wetland complexes along Suisun Hill Hollow and Spring Branch Creek; and re-establishing habitat connectivity and more natural flow patterns along Suisun Hill Hollow and Spring Branch Creek) are consistent with goals of Appendix 3 of the Delta Plan by restoring properly functioning tidal marsh habitats, including subtidal channels that link to lower-order intertidal channels which dissect the marsh plain. Delta Plan Recommendation ER R2 calls for habitat-restoration projects to be prioritized and implemented in the six areas designated by the Delta Plan as priority habitat restoration areas (PHRAs). One of these areas is the Suisun Marsh, where Rush Ranch is located, and a region where ER R2 calls for significant restoration of brackish marsh to support native species. The proposed effort to restore tidal marsh to Goat Island helps support implementation of ER R2, and would help to benefit multiple native species, including salmonids and smelt.

Policy ER P5 (23 CCR Section 5009) - <u>Invasive Species</u>: This policy states, "The potential for new introductions of or improved habitat conditions for nonnative invasive species, striped bass, or bass must be fully considered and avoided or mitigated in a way that appropriately protects the ecosystem."

Project Compliance: Restoration activities at Rush Ranch would avoid or minimize effects that would lead to improved conditions for nonnative invasive species populations on site

(e.g., by draining the project site prior to removal of invasive species). This complies with Delta Plan Policy ER P5 (23 CCR Section 5009). A mitigation measure (Bio-11) has been developed to address non-native invasive species and their management within the restoration footprint. This addresses Delta Plan Policy G P1 (23 CCR Section 5002).

Plan Policy DP P2 (23 CCR Section 5011) - Respect Local Land Uses: This policy calls for habitat restoration projects to avoid or reduce conflicts with existing land uses and to consider comments from local agencies and the Delta Protection Commission. Relevant issues regarding protecting existing land uses include the assessment of the regional impacts on salinity in the Suisun Marsh from re-establishment of tidal flows, constructing livestock watering infrastructure, and maintaining public access.

Project Compliance: This policy is addressed through the projects' goal tp protect existing land uses, including the assessment of the regional impacts on salinity in the Suisun Marsh from re-establishment of tidal flows to Goat Island, constructing livestock watering infrastructure to help maintain the use of Rush Ranch as grazing pasture, and maintaining public access to the Goat Island marsh.

Policy G P1 (23 CCR Section 5002) - Mitigation Measures: This policy requires that actions not exempt from CEQA and subject to Delta Plan regulations must include applicable feasible mitigation measures consistent with or more effective than those identified in the Delta Plan EIR.

Project Compliance: This Initial Study included mitigation measures that have been reviewed for consistency with those in the Suisun Marsh Plan EIR, which are consistent with, and enhance, mitigation measures in the Delta Plan EIR. The project would be designed and developed consistent with the requirements of these mitigation measures. In summary, the impacts associated with the proposed Project would be *less than significant with mitigation* incorporated. (Mitigation measures are identified for specific resource topics elsewhere in this document)

Recommendation DP R11 – Recreation Opportunities: This recommendation calls for providing new and protecting existing recreational opportunities in the Delta and Suisun Marsh.

Project Compliance: Although the project would result in permanent loss of a portion of the Marsh Trail that goes along the perimeter of Goat Island, the project's current design includes constructing a boardwalk and viewing platform into the restored tidal marsh habitat as well as installation of new interpretive signs. Thus, the project would maintain and improve public access to restoration areas and other natural lands within Rush Ranch. The proposed re-routing of trails and recreational facilities (interpretive sites, boardwalks etc.)) are developed in direct compensation for impacts to existing facilities and are compliant with the Delta Plan Mitigation Measure 18-2.

c. As discussed above, the project site is not within the area of a habitat conservation plan or natural community conservation plan. There would be *no impact*.

4.11 Mineral Resources

Che	ecklist Items: Would the project	Significant Impact	Less Than Significant Impact With Mitigation	Less Than Significant Impact	No Impact
a.	Result in the loss of availability of a known mineral resource that would be of value to the region and the residents of the state?				
b.	Result in the loss of availability of a locally important mineral resource recovery site delineated on a local general plan, specific plan or other land use plan?				

4.11.1 Setting

There are no identified mineral resources at the Rush Ranch Open Space Preserve. In the Solano County General Plan, the eastern portion of the site is designated "MRZ-3 Areas containing mineral deposits, the significance of which cannot be evaluated from available data". None of the Proposed Project components are located in the eastern portion of the site.

4.11.2 Discussion

a. As discussed above, the project site contains mineral resources, but the significance of these mineral resources is not known. However, none of the project components would substantially affect or substantially impede the availability of mineral resources on the project site, if any significant resources exist. This impact would be *less than significant*, and no mitigation is required.

b. As discussed above, a portion of the project site is designated in the Solano County General Plan as an area contains mineral resources, but the significance of these mineral resources is not known. However, none of the project components would substantially affect or

²⁰ County of Solano, *Solano County General Plan*, November 2008, Chapter 4 Resources, Figure RS-4 Mineral Resources, page RS-33.

impede the availability of mineral resources on the project site, if any significant resources exist. This impact would be *less than significant*, and no mitigation is required.

4.12 Noise

Checklist Items: Would the project		Significant Impact	Less Than Significant Impact With Mitigation	Less Than Significant Impact	No Impact
a.	Exposure of persons to, or generation of, noise levels in excess of standards established in the local general plan or noise ordinance, or applicable standards of other agencies?				
b.	Exposure of persons to or generation of, excessive ground borne vibration or ground borne noise levels?				
C.	A substantial permanent increase in ambient noise levels in the project vicinity above levels existing without the project?				
d.	A substantial temporary or periodic increase in ambient noise levels in the project vicinity above levels existing without the project?				
e.	For a project located within an airport land use plan or, where such a plan has not been adopted, within two miles of a public airport or public use airport, would the project expose people residing or working in the project area to excessive noise levels?				
f.	For a project within the vicinity of a private airstrip, would the project expose people residing or working in the project area to excessive noise levels?				

4.12.1 Setting

Introduction to Noise Descriptors

To describe noise environments and to assess impacts on noise-sensitive areas, a frequency weighting measure, which simulates human perception, is commonly used. It has been found that A-weighting of sound levels best reflects the human ear's reduced sensitivity to low frequencies, and correlates well with human perceptions of the annoying aspects of noise. The A-weighted decibel scale (dBA)21 is cited in most noise criteria. Decibels are logarithmic units that conveniently compare the wide range of sound intensities to which the human ear is sensitive. **Table Noise-1**: Typical Noise Levels identifies decibel levels for common sounds heard in the environment.

Several time-averaged scales represent noise environments and consequences of human activities. The most commonly used noise descriptors are equivalent A-weighted sound level over a given time period (Leq);22 average day-night 24-hour average sound level (Ldn)23 with a nighttime increase of 10 dBA to account for sensitivity to noise during the nighttime; and community noise equivalent level (CNEL),24 also a 24-hour average that includes both an evening and a nighttime weighting. Noise levels are generally considered low when ambient levels are below 45 dBA, moderate in the 45 - 60 dBA range, and high above 60 dBA.

Table Noise-1: Typical Noise Levels

encountered noise levels.

Noise Level (dBA)	Outdoor Activity	Indoor Activity
90+	Gas lawn mower at 3 feet, jet flyover at 1,000 feet	Rock Band

A decibel (dB) is a unit of sound energy intensity. Sound waves, traveling outward from a source, exert a sound pressure level (commonly called "sound level") measured in dB. An A–weighted decibel (dBA) is a decibel corrected for the variation in frequency response to the typical human ear at commonly

 $^{^{22}}$ The Equivalent Sound Level (L_{eq}) is a single value of a constant sound level for the same measurement period duration, which has sound energy equal to the time-varying sound energy in the measurement period.

 $^{^{23}}$ L_{dn} is the day-night average sound level that is equal to the 24-hour A-weighted equivalent sound level with a 10-decibel penalty applied to night between 10:00 p.m. and 7:00 a.m.

²⁴ CNEL is the average A-weighted noise level during a 24-hour day, obtained by addition of 5 decibels in the evening from 7:00 to 10:00 p.m., and an addition of a 10-decibel penalty in the night between 10:00 p.m. and 7:00 a.m. It is similar to the L_{dn} , but with an additional evening penalty.

80-90	Diesel truck at 50 feet	Loud television at 3 feet		
	Gas lawn mower at 100 feet, noisy	Garbage disposal at 3 feet, vacuum		
70-80	urban area	cleaner at 10 feet		
60-70	Commercial area	Normal speech at 3 feet		
	Quiet urban daytime, traffic at 300	Large business office, dishwasher		
40-60	feet	next room		
20-40	Quiet rural, suburban nighttime	Concert hall (background), library, bedroom at night		
10-20		Broadcast / recording studio		
0	Lowest threshold of human hearing	Lowest threshold of human hearing		

Source: Modified from Caltrans Technical Noise Supplement, 1998

Existing Noise Sources

Sources of existing noise emanate primarily from vehicular traffic, resulting from visitors and staff entering and leaving the Rush Ranch Nature Center, and reportedly from bands or music from private events. Given the rural nature of the Rush Ranch property, background noise would normally be in the range of 35 to 50 dBA. However the Rush Ranch property is in direct alignment with the Travis Air Force Base (AFB) runways (and about 2 miles away at the closest location), so the property is affected aircraft noise from Travis AFB. Travis AFB is known as the "Gateway to the Pacific". Travis AFB handles more cargo and passenger traffic through its airport than any other military air terminal in the United States. The base has a long and proud history of supporting humanitarian airlift operations at home and around the world. The Travis AFB Noise Contours in the Solano County General Plan estimate future contours over the Rush Ranch property will vary from less than 60 CNEL to as high as 75-80 CNEL. Unlike constant noise from a freeway, aircraft noise is usually characterized by periods of quiet between aircraft flyovers. According to the Travis Air Force Base Land Use Compatibility Plan (Shutt Moen Associates, 2002) Rush Ranch is located in Compatibility Zone C, which encompasses locations exposed to potential noise in excess of approximately 60 dB CNEL together with additional areas occasionally affected by concentrated numbers of low-altitude (below 3,000 feet MSL) aircraft overflights. The boundaries are delineated so as to follow section lines, other geographic features, and fixed offset distances from the extended runway centerlines. Developed residential areas within existing city limits are excluded.

Table HS-2 in the Solano County General Plan allows noise that is less than 75 dBA (CNEL or Ldn) within agricultural areas. Table HS-4 in the Solano County General Plan includes noise standards for various land uses. For non-transportation noise sources, the average noise threshold for residential uses is 55 dBA for outdoor areas during the day and 50 dBA for outdoor areas during nighttime hours. The average interior threshold is 35 dBA. The maximum noise threshold for outdoor areas during the day is 70 dBA and 65 dBA for the nighttime hours with a 55-dBA interior threshold.

4.12.2 Discussion

a. The Proposed Project includes construction that could involve heavy equipment. Most heavy equipment has a maximum decibel level of 89 decibels or less at a reference distance of 50 feet and pile drivers generate noise levels of approximately 101 decibels at a distance of 50 feet (Cunniff, 1977 and U.S. EPA, 1971). Project construction would be at least 6,000 feet from the nearest residences. At a distance of 6,000 feet, noise from heavy equipment would be reduced to approximately 37 dBA and noise from pile drivers would be reduced to approximately 49 dBA. The noise levels would not exceed the Solano County General Plan's most restrictive outdoor noise standard of 50 dBA for nighttime hours and the project's impacts would be *Less than Significant*.

Another concern is the effect of noise from Travis AFB planes on employees and visitors at Rush Ranch. Unlike constant noise from a freeway, aircraft noise is usually characterized by periods of quiet between aircraft flyovers. Thus, as with current activities at Rush Ranch, future activities would be periodically interrupted by aircraft noise that could periodically hinder normal conversations. While more visitors may be exposed to the aircraft noise, the periodic interruptions would be similar to the existing conditions at the site.

Most of the land in the vicinity of Travis AFB is in the land use jurisdiction of Solano County. The County's plans for this area call for nearly all of it to remain in agricultural or open space uses. The Proposed Projects at Rush Ranch would be consistent with the County's plans. The Airport Land Use Compatibility Plan (ALUCP) notes that noise and safety may need to be taken into account with regard to certain types of agricultural activities near Travis AFB, as well as for any rural residences that might be built in the area, but the presently planned land uses are, on the whole, compatible with Travis AFB operations (Solano County, 2002). Therefore this impact would be *Less than Significant*.

- b. Pile driving will be required for the Goat Island Marsh Nature Trail (150 pilings) and the Spring Branch Creek Nature Trail (80 pilings). Depending on the construction equipment used, groundborne vibrations can be perceptible within 30 to 100 feet. Structural damage from pile driving typically does not occur in buildings more than 50 feet from the location of the activity (Caltrans 2004). No residences are within 50 feet of the proposed construction areas. Therefore, the associated Goat Island project would result in a *Less than Significant* impact related to groundborne vibrations.
- c. The proposed Project would not include any components that would permanently raise ambient noise levels in the project vicinity compared to existing land uses. Long-term uses would be similar to those already occurring at the site. Therefore this impact would be *Less than Significant*.
- d. <u>Construction Impacts:</u> As discussed in noise item a) above, the Proposed Project would include short-term construction projects with levels at the nearest residence of 37 dBA from the heavy equipment and 49 dBA from the pile driving. While these noise levels would probably be less than the ambient noise levels (especially traffic noise from Highway 12) in most cases,

nighttime construction could be very annoying to some of the residences even at these relatively low decibel levels. Implementation of Mitigation Measure NOISE-1 would prohibit nighttime construction and reduce potential impacts to *less than significant with mitigation incorporated*.

Operational Impacts: The Proposed Project would include more visitors than existing activities, but there would not be an increase in the maximum number of vehicles using Rush Ranch facilities. As described in the Project Description, activities generating music or noise would be required to maintain noise levels at or below 90 dB within the Visitor Services Area, as measured no more than 100 feet from the source. Noise generating activities will cease by 10 pm. The facility has hosted annual events with 1,200 to 1,400 guests in the recent past. Because the maximum event size would not be increased substantially, there would be no need for amplified music to increase from current levels, therefore the project should not result in an increase in noise from amplified music. However, since there have reportedly been concerns about loud music in the past, Mitigation Measure NOISE-2 should be implemented as part of the project to assure implementation of the noise condition in the Project Description. The proposal to continue this annual event with up to 1,500 guests would not result in a substantial increase from existing guest levels at the recent annual events. Therefore this impact would be mitigated to *Less than Significant*.

Mitigation Measure NOISE-1

Outdoor construction activities using heavy equipment and pile driving shall be limited to daytime hours between 7 a.m. and 7 p.m.

Mitigation Measure NOISE-2

Any noise-generating activities such as amplified music and use of public address systems shall cease by 10 pm.

- e. Portions of the Rush Ranch property are within two miles of the Travis AFB property boundaries, but most of the project activities would more than two miles from the property boundary. It should be noted that the Travis AFB runways are in direct alignment with the Rush Ranch property and, even though the projects would be more than two miles from Travis AFB, the Travis AFB Noise Contours in the Solano County General Plan estimate future contours over the Rush Ranch property would vary from less than 60 CNEL to as high as 75-80 CNEL. Unlike constant noise from a freeway, aircraft noise is usually characterized by periods of quiet between aircraft flyovers. Thus, like current activities at Rush Ranch, future activities would be periodically interrupted by aircraft noise that could periodically hinder normal conversations. While more visitors may be exposed to the aircraft noise, the periodic interruptions would be similar to the existing conditions at the site. Therefore this impact would be *Less than Significant*.
- f. The Project would not be affected by noise from any known private airstrips. Therefore the project would have **No Impact** associated with airstrips.

4.13 Population and Housing

Checklist Items: Would the project		Significant Impact	Less Than Significant Impact With Mitigation	Less Than Significant Impact	No Impact
a.	Induce substantial population growth in an area, either directly (for example, by proposing new homes and businesses) or indirectly (for example, through extension of roads or other infrastructure)?				
b.	Displace substantial numbers of existing housing, necessitating the construction of replacement housing elsewhere?				
C.	Displace substantial numbers of people, necessitating the construction of replacement housing elsewhere?				

4.13.1 Setting

The headquarters at the Rush Ranch Open Space Preserve includes a caretaker residence and overnight quarters. The overnight quarters are currently approved for R3 occupancy and are primarily used by researchers conducting studies at Rush Ranch.

4.13.2 Discussion

a. The Proposed Project would not alter the existing caretaker's residence on the site. The project intends to obtain approval for general-purpose usage of the overnight quarters in the preserve headquarters to allow rental of the facility to the general public for overnight stays, but would not add any permanent residences. The project would not increase employment on the site, extend roads or other infrastructure, or substantially change visitor numbers at the site. There would be *no impact* on growth, either directly or indirectly, and no mitigation is required.

Initial Study/Mitigated Negative Declaration Rush Ranch Project

- b. The Proposed Project would not alter the existing caretaker's residence on the site. The project would not displace any housing and would not necessitate the construction of replacement housing elsewhere. There would be *no impact* on housing, and no mitigation is required.
- c. The Proposed Project would not alter the existing caretaker's residence on the site. The project would not displace any residents and would not necessitate the construction of replacement housing elsewhere. There would be *no impact* on residents, and no mitigation is required.

4.14 Public Services

Checkl	ist Items: Would the project	Significant Impact	Less Than Significant Impact With Mitigation	Less Than Significant Impact	No Impact
a.	Result in substantial adverse physical impacts associated with the provision of new or physically altered governmental facilities, the need for new or physically altered governmental facilities, the construction of which could cause significant environmental impacts, in order to maintain acceptable service ratios, response times or other performance objectives for any of the public services:				
1)	Fire Protection?				
2)	Police Protection?				
3)	Schools?				
4)	Parks?				
5)	Other Public Facilities?				

4.14.1 Setting

Fire protection and emergency medical service for the project site is provided by the Suisun Fire Protection District, a volunteer fire protection district. The Solano County Sheriff's Department provides law enforcement services throughout the unincorporated county, including Rush Ranch. Solano County has seven K-12 school districts: (1) Benicia, (2) Dixon, (3) Fairfield-Suisun, (4) River Delta (Rio Vista), (5) Travis, (6) Vacaville, and (7) Vallejo City. The closest schools to the project site are located in Suisun City approximately 1.5 miles to the north.

4.14.2 Discussion

- a.1. The Proposed Project includes prescribed burning for weed control, which requires a permit from the Suisun Fire Protection District, and is managed by the Bay Area Air Quality Management District. Prescribed burning is allowed only on days with low wind and stable air, which limits the risk that the fire would spread out of control and requires a response by the Suisun Fire Protection District. Other project components do not have the potential to substantially increase the demand for fire protection services. There would be no new residents, and the number of events and attendees at Rush Ranch would not change substantially. No new or physically altered fire protection facilities would be required. This impact would be *less than significant*, and no mitigation is required.
- a.2. The Proposed Project components do not have the potential to substantially increase the demand for police protection services. There would be no new residents, and the number of events and attendees at Rush Ranch would not change substantially. The Solano County Sheriff's Office does not anticipate that the project would result in a significant increase in the number of service calls generated by Rush Ranch Open Space Preserve.²⁶ No new or physically altered law enforcement facilities would be required. This impact would be *less than significant*, and no mitigation is required.
- a.3. There are no schools within one mile of the Project site. None of the project components would result in population growth, directly or indirectly. The project would not impact schools through generation of additional students, because the project does not include new residences, or through proximity of school facilities because the nearest school is approximately 1.5 miles from the project site. No new or altered school facilities would be required. Therefore, there would be *no impact* and no mitigation is required.
- a.4. The Proposed Project would improve existing recreation facilities, but would not create additional demand or use at other parks in Solano County, or require new or altered park facilities. As discussed in 2.15 Recreation, the Proposed Project consists, in part, of new and enhanced recreational facilities and activities on the project site. The impacts of these facilities and activities are assessed in the other sections of this Initial Study, and have been determined be mitigable to a less-than-significant level. Therefore, the impact would be *less than significant with mitigation incorporated*.
- a.5. The Proposed Project would not create additional demand for public services other than those discussed above. No new or altered public service facilities would be required. Therefore, there would be *no impact* and no mitigation is required.

²⁵ Alfred Abruzzini, Captain, Suisun Fire Protection District, personal communication, 14 December 2012.

²⁶ Don Bevins, Captain, Solano County Sheriff's Office, personal communication, 11 December 2012.

4.15 Recreation

Che	ecklist Items: Would the project	Significant Impact	Less Than Significant Impact With Mitigation	Less Than Significant Impact	No Impact
a.	Would the project increase the use of existing neighborhood and regional parks or other recreational facilities such that substantial physical deterioration of the facility would occur or be accelerated?				
b.	Does the project include recreational facilities or require the construction or expansion of recreational facilities that might have an adverse physical effect on the environment?				
C.	Physically degrade existing recreational resources?				

4.15.1 Setting

The Rush Ranch Open Space Preserve project site is used for numerous outdoor recreation activities including hiking, picnicking, on leash dog walking on limited areas, and other activities. Rush Ranch hosts numerous organized activities and special events, including activities organized by Solano Land Trust and its partners, and private event rentals.

4.15.2 Discussion

a. The Proposed Project would continue the existing recreation uses of the site, with similar levels of use and would enhance some of the outdoor recreation facilities. Approximately one mile of the existing levee portion of the Marsh Trail around Goat Island Marsh along Suisun Slough would be closed, and replaced by an interpretive nature trail (up to 8,200 feet) and boardwalk (up to 600 feet) to the east of Suisun Slough at Goat Island Marsh. Depending on the length of new trail that is constructed, this would offset some portion of the loss of approximately one mile of

the existing levee portion of the Marsh Trail around Goat Island Marsh, which would be necessitated by the marsh restoration. The replacement trails would be located as close to the bay as possible. An interpretive nature trail, boardwalk, and platform would also be constructed at Spring Branch Creek, and a staging area and footpath extension in the East Hills. The new trails and partial replacement of the existing trail around Goat Island Marsh would continue to provide recreational hiking opportunities at the site. The Project would not generate new population or demand for use of other neighborhood or regional parks and there would be *no impact* on existing neighborhood or regional parks.

- b. As discussed in item a, above, the Proposed Project would not require the construction or expansion of off-site recreational facilities. As described above, the Proposed Project consists, in part, of new and enhanced recreational facilities and activities on the project site. The impacts of these facilities and activities are assessed in the other sections of this Initial Study, and have been determined be mitigable to a less-than-significant level. Therefore, the impact would be *less than significant with mitigation incorporated*.
- c. As discussed in items a. and b., above, the Proposed Project consists, in part, of new and enhanced recreational facilities and activities on the project site. The impacts of these facilities and activities are assessed in the other sections of this Initial Study, and have been determined be mitigable to a less-than-significant level. Therefore, the impact would be *less than significant with mitigation incorporated*.

4.16 Transportation and Traffic

7.10	Transportation and Traffic	ī			
Chec	klist Items: Would the project	Significant Impact	Less Than Significant Impact With Mitigation	Less Than Significant Impact	No Impact
a.	Conflict with an applicable plan, ordinance or policy establishing measures of effectiveness for the performance of the circulation system, taking into account all modes of transportation including mass transit and non-motorized travel and relevant components of the circulation system, including but not limited to intersections, streets, highways and freeways, pedestrian and bicycle paths, and mass transit?				
b.	Conflict with an applicable congestion management program, including, but not limited to level of service standard and travel demand measures, or other standards established by the county congestion management agency for designated roads or highways?				
C.	Result in a change in air traffic patterns, including either an increase in traffic levels or a change in location that results in substantial safety risks?				
d.	Substantially increase hazards due to a design feature (e.g., sharp curves or dangerous intersections) or incompatible land uses (e.g., farm equipment)?				
e.	Result in inadequate emergency access?				
f.	Conflict with adopted policies, plans, or programs regarding public transit, bicycle or pedestrian facilities or otherwise decrease the performance or safety of such facilities?				

4.16.1 Setting

Vehicular access to Rush Ranch Open Space Preserve is provided by Grizzly Island Road, which passes through the project site. Grizzly Island Road connects to SR 12 north of the project site and dead-ends on Grizzly Island southeast of the site. Grizzly Island Road, which is maintained by Solano County, serves rural developments, managed wetlands, and agricultural operations in the project vicinity, and provides the only road access to Rush Ranch Open Space Preserve and Grizzly Island. Grizzly Island Road is a rural, two-lane road that operates with low traffic volumes and a high level of service (LOS), except during busy recreational events, such as opening day of duck hunting season.

FAST (Fairfield and Suisun Transit) provides bus service in the Fairfield/Suisun area. The nearest routes to the project site pass along SR 12. There is no public transit on Grizzly Island Road serving the project site.

There are no existing bicycle routes on Grizzly Island Road within the project site, but a Class III bicycle route along Grizzly Island Road through the project site is proposed in the Solano Countywide Bicycle Plan.²⁷

The portion of Grizzly Island Road within the project site contains no sidewalks or pedestrian facilities. No pedestrian routes are designated on the segment of Grizzly Island Road within the project site in the Solano Countywide Pedestrian Plan.²⁸

4.16.2 Discussion

a. <u>Construction:</u> Project construction would generate short-term vehicle traffic associated with construction employees accessing the site, equipment and materials being delivered, and off-haul of fill from the project site. Construction of the Proposed Project would include various components such as headquarters structure improvements, new/improved parking areas, trails, and habitat restoration/enhancement.

Project phases would require a crew of ten or fewer workers. Delivery of construction materials to the site for headquarters improvements would result in a maximum of three trucks (six truck trips) per day. Restoration work at Goat Island Marsh, Suisun Hill Hollow, and Spring Branch Creek would require a single mobilization of earthmoving equipment (bulldozer, excavator, and dump trucks), which would remain on the project site until the completion of all the restoration work. A total of approximately 34,200 cubic yards of fill would be excavated to construct the habitat

²⁷ Solano Transportation Authority, *Solano Countywide Bicycle Plan*, October 2004, pages 43 and 91.

²⁸ Solano Transportation Authority, *Solano Countywide Pedestrian Plan*, October 2004, Figure 2.2.

restoration and enhancement projects. Approximately 24,300 cubic yards of this excavated material would be placed elsewhere on the Rush Ranch project site, which would not generate off-site traffic. The remaining 9,900 cubic yards would be placed off-site and would generate vehicle traffic on Grizzly Island Road, SR 12, and other roads in the project vicinity. The soil will be used at an adjacent restoration site, Hill Slough, owned by the California Department of Fish and Wildlife (CDFW). CDFW has indicated they will accept the material and it can be stockpiled on their site prior to their use (Sarah Estrella, CDFW, personal communication with Steve Kohlmann of SLT, 2015). The Hill Slough site is approximately one mile to the north of Rush Ranch. At a capacity of 10 cubic yards per truck, off-haul of fill would result in 990 truckloads (1,980 truck trips). Assuming a two-month construction period (43 working days per month), this would result in approximately 46 truck trips per working day, or less than 6 trips per hour over an eight-hour working day. The construction off-haul truck traffic of 990 truckloads shall be restricted to the dry summer and fall month to avoid potential damage to Grizzly Island Road. Construction worker vehicles and materials deliveries would contribute an additional, smaller number of daily trips. This number of additional vehicle trips would not have a substantial effect on the levels of service on Grizzly Island Road, SR 12, and other nearby roads and intersections. Furthermore, the impacts of construction traffic would be temporary and limited in duration. It is unlikely that construction of more than two restoration/enhancement projects would occur simultaneously; thus reducing the number of construction-related trips in any given day. For these reasons, project construction would not conflict with applicable plans, ordinances or policies establishing measures of effectiveness for the performance of the circulation system. The impact would be less than significant.

Operation: After completion of the Project, there would be a bus roundabout and an expanded, improved parking area at the headquarters area, and a new staging area for a trail to the East Hills with eight to ten parking spaces. Public access, special events, and other visitor activities at the site would continue, at a level that is similar to or a small increase over current use levels. As shown in Table 1-8, the largest event at the facility would occur one day per year and would involve 300 to 1,500 visitors. At an average vehicle occupancy of 3 persons, there would be up to 500 vehicles, or 1,000 vehicle trips. For an eight-hour event, there would be an average of 125 vehicle trips per hour. These vehicles would pass through the nearest intersection to the project site, Grizzly Island Road and SR 12, which is discussed above. As noted in Proposed Site Utilization, this would be similar to, or a small increase over, current use levels and vehicle traffic. During project operation, the transportation improvements at the ranch headquarters would improve circulation but would not substantially increase traffic levels on local roads. The new staging area for a trail to the East Hills with approximately eight to ten parking spaces would result in a small increase in vehicle trips to the site, which would be distributed throughout the day, and would not add substantially to morning or evening peak period traffic or substantially affect levels of service on local roads and intersections. Because the number of users at the site would not increase substantially, if at all, there would not be a substantial increase in project-generated vehicle trips. For these reasons, project operation would not conflict with applicable plans, ordinances or policies establishing measures of effectiveness for the performance of the circulation system. The impact of project operation on transportation would be less than *significant*, and no mitigation is required.

- b. As discussed under item a, above, neither Project construction nor operation would substantially increase vehicle traffic or affect levels of service on nearby roads and intersections. Therefore, the Project would not conflict with applicable congestion management programs. The impact of the Project on congestion management programs would be *less than significant*, and no mitigation is required.
- c. The Project site is approximately three miles southwest of Travis Air Force Base (AFB), and is within the Airport Influence Area of Travis AFB. ²⁹ The Project would include construction of structures, but these project structures would not exceed the height of the existing structures on the site, which include windmills and a wind turbine. The Proposed Project does not have the potential to change air traffic patterns, either by an increase in traffic levels, or by a change in location that results in substantial safety risks. Therefore, there would be *no impact* and no mitigation is required.

The Travis Air Force Base Land Use Compatibility Plan, adopted by the Solano County Airport Land Use Commission (ALUC, June 13, 2002), delineated several compatibility zones around the Base which prohibit certain land uses within their boundaries. The Plan identifies two wildlife hazard zones, the Bird Strike Hazard Zone and the Waterfowl Hazard Zone C/Outer Perimeter, which contain specific development requirements. The Bird Strike Hazard Zone is delineated by a radius 14,500 feet from the runway centerlines. The Outer Perimeter is located five miles from the farthest edge of the Air Force Base's air operations area (AOA), which the FAA recommends for any hazardous wildlife attractant if the attractant could cause hazardous wildlife movement into or across the approach or departure airspace. The Project site is located outside the Bird Strike Hazard Zone but within the newly created Waterfowl Hazard Zone C/Outer Perimeter. A bird hazard assessment (see Appendix D) has been prepared to address the concerns of the ALUC and the Base and to evaluate the potential increase in use of the proposed Project by bird species hazardous to aircraft.

The attached Bird Hazard Assessment analyzed the changes to habitat conditions and bird use within the Rush Ranch Project areas and summarized below:

- Suisun Hill Hollow (SHH): Significantly reduced bird strike hazards by converting a large, open-water seasonal pond (attractive to larger flocks of waterfowl, geese, and other water birds) to vegetated seasonal alkali scrub (attractive to small numbers of water birds and low-hazard-rating shorebird and song bird species) up to 7 acres
- Goat Island Marsh (GIM) and Lower Spring Branch Creek (LSBC): Reduced hazard through elimination of prolonged standing water/ponding (attractive to waterfowl, geese, and other water birds) and conversion to a normal tidal hydrologic regime, with larger extent of short marsh habitat; but expansion of tidal and subtidal channels a small SAV

²⁹ County of Solano, *Solano County General Plan*, November 2008, Chapter 2 Land Use, Figure LU-6 Airport Influence Areas.

pond may continue to provide some attraction to waterfowl, geese and other waterbirds) – up to 95 acres.

• Upper Spring Branch Creek (USBC): No change to slight possible increase in attractiveness of the area to certain species such as song birds, hawks and owls because of the increased area of tall riparian vegetation. This restoration work will not change/increase populations levels of birds species that are considered hazardous for aircraft strikes, but such species may spend more time on the site than under current conditions. The attractiveness of the area for higher hazard ducks and geese will be minimized through fencing of the impoundment and reducing the amount of short grazed grassland vegetation – up to 24 acres.

In summary, the habitat restoration at Rush Ranch will result in vegetation communities that favor species using riparian habitats and secretive tidal marsh species. Most significantly, it will effect a reduction in aggregations of waterfowl around ponds. Thus, habitat restoration at Rush Ranch is expected to reduce bird hazards to Travis Air Force Base aircraft. **No impact** to Travis Air Force Base operations are anticipated. No mitigation required.

- d. The Proposed Project would improve circulation at the existing ranch headquarters by adding a bus roundabout and expanding the parking area, but would not otherwise alter roads and circulation on and near the project site. The Project contains no design features such as sharp curves or dangerous intersections that would substantially increase hazards. Project construction would temporarily increase traffic in the project vicinity, but this increase would have less than significant impacts on transportation and circulation. Project operation would not involve substantially greater numbers of visitors than currently, and would not substantially increase traffic in the project vicinity. The impact of the Project on transportation hazards would be *less than significant*, and no mitigation is required.
- e. As discussed in item d, above, the Proposed Project would improve circulation at the ranch headquarters, but would not otherwise alter roads and circulation on and near the project site. Neither project construction nor project operation would create permanent barriers to access for emergency vehicles. The impact of the project on emergency access would be *less than significant*, and no mitigation is required.
- f. Project construction would temporarily generate additional vehicle traffic in the project vicinity, but would not significantly affect circulation. Project operation also would not generate substantial additional vehicles on local roads or have a significant impact on transportation. The project would not alter public roads or rights-of-way, and there is no public transit, or formal bicycle or pedestrian facilities, serving the site. Therefore, the Project would not substantially decrease the performance or safety of public transit, bicycle, or pedestrian facilities, or conflict with adopted policies, plans, or programs regarding public transit, bicycle, and pedestrian facilities. The impact of the Project on public transit, bicycle, and pedestrian facilities and plans would be *less than significant*, and no mitigation is required.

4.17 Utilities and Service Systems

Che	ecklist Items: Would the project	Significant Impact	Less Than Significant Impact With Mitigation	Less Than Significant Impact	No Impact
a.	Exceed wastewater treatment requirements of the applicable Regional Water Quality Control Board?				
b.	Require or result in the construction of new water or wastewater treatment facilities or expansion of existing facilities, the construction of which could cause significant environmental effects?				
C.	Require or result in the construction of new stormwater drainage facilities or expansion of existing facilities, the construction of which could cause significant environmental effects?				
d.	Have sufficient water supplies available to serve the project from existing entitlements and resources, or are new or expanded entitlements needed?				
e.	Result in a determination by the wastewater treatment provider which serves or may serve the project that it has adequate capacity to serve the project's projected demand in addition to the provider's existing commitments?				
f.	Be served by a landfill with sufficient permitted capacity to accommodate the project's solid waste disposal needs?				
g.	Comply with federal, state, and local statutes and regulations related to solid waste?				

4.17.1 Setting

Wastewater Treatment

The existing ranch headquarters is served by an alternative septic system, installed in 2007 concurrent with the construction of the Rush Ranch Nature Center. The design flow is 1,200 gallons per day. The system includes a 3,000-gallon concrete, watertight septic tank, and pretreatment accessories.

Water Supply

Drinking water at Rush Ranch is pumped from an on-site well by a windmill into two 8,000-gallon tanks, with 5,000 gallons held in reserve for fire and emergencies. Drinking water is purified with a multi-tiered purification process with an ozone generator, reverse osmosis through a filtration system, and ultraviolet irradiation. Current drinking water use at Rush Ranch includes a year-round residential caretaker facility (1-3 people), year-round day use by a small staff and volunteers (3-10 people), and short-term daily drop-in use by visitors.

Irrigation water at Rush Ranch is primarily used in the preserve headquarters for landscaping and occasionally for re-vegetation at habitat restoration project sites. Irrigation water is sourced from existing groundwater wells at the preserve headquarters.

Stock water at Rush Ranch is currently sourced from existing stock ponds and groundwater wells pumped by a wooden windmill in the preserve headquarters and South Pasture. Groundwater wells providing stock water are segregated from the drinking water well.

Stormwater Drainage

Existing stormwater drainage at the project site consists of a network of roadside ditches and culverts.

4.17.2 Discussion

- a. The Proposed Project includes maintenance and upgrades to the existing alternative septic system, as needed. With implementation of the project, use of the existing septic system would continue; thus, no wastewater would be conveyed to a public wastewater treatment plant. There would be *no impact* on wastewater treatment requirements for any wastewater treatment plant.
- b. The Proposed Project includes maintenance and upgrades to the existing alternative septic system, as needed. With implementation of the Project, use of the existing septic system would continue. The Project would not substantially change the existing level of visitors and usage at Rush Ranch Open Space Preserve. Thus, there would be no substantial increase in wastewater generation, and the Project would not require construction of new or expanded wastewater treatment facilities, other than the maintenance and upgrades of the existing on-site alternative septic

system would not result in significant environmental effects. The impact on wastewater treatment facilities would be *less than significant*.

The Proposed Project includes maintenance and upgrades to the existing on-site water supply system, including new groundwater wells, as needed. With implementation of the Project, use of the existing water supply system would continue. The Project would not substantially change the existing level of visitors and usage at Rush Ranch Open Space Preserve. Thus, there would no substantial increase in water demand, and the Project would not require construction of new or expanded water treatment facilities, other than the maintenance and upgrades of the existing on-site water system. The maintenance and upgrades of the existing on-site water system, including new groundwater wells, would not result in significant environmental effects. The impact on water treatment facilities would be *less than significant*.

- c. The Proposed Project includes drainage improvements at the ranch headquarters, including culverts and notches in the roadside berm north of the entrance gate on the west edge of Grizzly Island Road to re-direct stormwater flows, a rock or grass swale along the entrance road and west of the corrals to direct flow away from heavy use areas, and a vegetated buffer strip/infiltration basin to capture and filter surface water flows from the corrals with a small downslope pre-treatment wetland to filter flows. These Project features would improve drainage at the headquarters area, but would not result in the need for new stormwater drainage facilities or expansion of existing facilities. The impact on drainage facilities would be *less than significant*. (See 2.9 Hydrology and Water for further discussion of stormwater drainage.)
- d. As discussed in item b. above, the Proposed Project would not substantially change the existing level of visitors and usage at Rush Ranch Open Space Preserve, or result in a substantial increase in water demand. The existing on-site water supply system would be sufficient to serve the Project from existing entitlements and resources. No new or expanded entitlements would be needed. The impact on water supplies would be *less than significant*.
- e. As discussed in item a. above, with implementation of the Project, use of the existing septic system would continue; thus, no wastewater would be conveyed to a public wastewater treatment plant. There would be *no impact* on capacity of any public wastewater treatment plant.
- f, g. The Proposed Project would generate a minor amount of construction waste, and very minor operational solid waste, because the Project would not generate additional on-site population or substantially change the existing levels of visitors and use at the site.

The California Integrated Waste Management Act of 1989 mandates a 50 percent diversion goal. The Countywide Integrated Waste Management Plan (CIWMP) prepared by Solano County indicates that the County's diversion rate was 61 percent in 2006. Since 2006 unincorporated

Initial Study/Mitigated Negative Declaration Rush Ranch Project

Solano County has met the state's requirement of diverting 50 percent of all solid waste.³⁰ Solid waste generated by the project would be taken to the Potrero Hills Landfill, located near State Route (SR) 12 and Suisun City. The Potrero Hills Landfill will reach its near-term capacity in 2013, but may be expanded to reach its long-term capacity in 2049.³¹ In any case, the quantity of solid waste generated by the project would be very small relative to available landfill capacity, and would have a negligible effect on the Potrero Hills Landfill.

Based on the availability of adequate recycling capacity, and the project's generation of solid waste, the project is not anticipated to result in any significant impacts to landfills or laws and regulations related to solid waste. The impact is considered *less than significant* and no additional mitigation is required.

-

³⁰ Memo to the Solano County Planning Commission, July 10, 2010 from Narcisa Untal, Senior Planner, Integrated Waste Management Board, accessed 17 December 2012. Available on the internet at: http://www.co.solano.ca.us/civicax/filebank/blobdload.aspx?blobid=9196.

³¹ County of Solano, *Solano County General Plan*, November 2008, Chapter 8 Public Facilities and Services, page PF-20.

4.18 Mandatory Findings of Significance

	Checklist Items: Would the project	Significant Impact	Less Than Significant Impact With Mitigation	Less Than Significant Impact	No Impact
a.	Does the project have the potential to (1) degrade the quality of the environment, (2) substantially reduce the habitat of a fish or wildlife species, (3) cause a fish or wildlife population to drop below self-sustaining levels, (4) threaten to eliminate a plant or animal community, (5) reduce the number or restrict the range of a rare or endangered plant or animal, or (6) eliminate important examples of the major periods of California history or prehistory?				
b.	Does the project have impacts that are individually limited, but cumulatively considerable? "Cumulatively considerable" means that the incremental effects of a project are considerable when viewed in connection with the effects of past projects, the effects of other current projects, and the effects of probable future projects.				
C.	Does the project have environmental effects which will cause substantial adverse effects on human beings, either directly or indirectly?				

4.18.1 Discussion

a. The headquarters site is developed and the ground surface has already been disturbed, which reduces the potential for the Proposed Project to impact subsurface cultural resources at the headquarters area. However, given the proposed excavation elsewhere on the site, and the proposed alterations to potentially historic buildings at the site, there is a potential for disturbance of both archaeological and historic architectural resources. Based on the analysis, adequate mitigation is available to reduce impacts to cultural resources to a level of *less-than-*

significant with mitigation and is provided in the appropriate sections of this document. No further mitigation is required.

The Proposed Project could result in potentially significant impacts to special status species. However, with implementation of identified mitigation measures, the project would not substantially reduce the habitat for fish and wildlife species, would not cause a population of fish or wildlife species to drop below self-sustaining levels, would not eliminate a plant of animal community, and would not substantially reduce the number or restrict the range of a special-status plant or wildlife species. Therefore, based on the analysis, it was determined that impacts to biological resources were *less-than-significant with mitigation*. No further mitigation is required.

b. Cumulative projects in the vicinity of Rush Ranch include the Hill Slough Restoration Project, located immediately north of the Rush Ranch site; the Montezuma Wetlands Restoration Project, located approximately ten miles southeast of the Rush Ranch site; the proposed Interim Management Plan at the Potrero Hills Quarry, located approximately five miles east of the Rush Ranch Site; and expansion of the Potrero Hills Landfill, located approximately five miles east of the Rush Ranch Site. The Hill Slough Restoration Project, which is currently undergoing environmental review, would restore tidal, managed, transitional wetlands, and upland habitat to approximately 950 acres of diked seasonal and perennial wetlands along the northern margin of Suisun Marsh. The Montezuma Wetlands Restoration Project, encompassing approximately 1800 acres, would return local farmland to its original wetland state using an upland ecosystem format of high and low marsh created with sediment material from the Oakland Bay dredging project. The Interim Management Plan for the Potrero Hills Quarry would be an amendment to the approved reclamation plan for the quarry that would continue the ongoing reclamation at the site. Expansion of the Potrero Hills Landfill was approved by the County Board of Supervisors in 2005, but has not been implemented due to litigation. Based on the analysis in this Initial Study, the Proposed Project, in combination with the cumulative projects identified above, would not cause impacts that are individually limited to contribute to cumulatively considerable effects.

Some Project construction activities may overlap those of other cumulative projects, however, because of the distance of the Project from the other projects and small scale of project activities, the project's contribution to cumulative impacts, with mitigation, would be minimal. Cumulative impacts to the marsh have been analyzed and mitigated in the Suisun Marsh Plan EIR; the Proposed Project incorporates mitigation strategies from that document as applicable. Cumulative air quality impacts are addressed via compliance with the regional Air Quality Plan. Noise and traffic impacts would not overlap those of the other cumulative projects. Short-term impacts to wetlands and sensitive species are addressed in mitigation measures for each of the projects, as well as the Suisun Marsh Plan. Cumulative cultural resources impacts would be mitigated on a project-by project basis. As described in this IS, hydrologic and water quality effects of the project would be mitigated to a minimal contribution to cumulative effects on the overall Suisun Bay. Other impacts of the Project would be minimal, as described in this IS. In the long term, the project would enhance biological resources, recreation, and water quality conditions. Therefore potential cumulative effects of implementing the Proposed Project have been determined to be *less-than-significant with mitigation*.

Initial Study/Mitigated Negative Declaration Rush Ranch Project

c. The Proposed Project would provide improved recreation opportunities and enhance wildlife habitat at the site. With implementation of mitigation measures identified in the Initial Study, all impacts would be reduced to a less-than-significant level. The project does not have the potential to cause substantial adverse effects on human beings, either directly or indirectly. Therefore, the impact is *less than significant with mitigation*.

5 AGENCY COORDINATION AND PUBLIC INVOLVEMENT

5.1 Consultation and Coordination with Public Agencies

The Initial Study is being circulated for public comment and referred to the State Clearinghouse for coordinated review by state agencies. In addition, it will be sent to the State Coastal Conservancy, Department of Conservation and the Solano County Agriculture Commissioner and other local agencies for review and comment.

(See Section 5.0 Distribution List)

5.2 Public Participation Methods

The Initial Study is available at the Solano County Department of Resource Management and online at the Department's Planning Services Division website at:

http://www.solanocounty.com/depts/rm/documents/eir/default.asp

Interested parties may contact the planner assigned to this project at the contact points provided below:

NEDZLENE FERRARIO, Senior Planner / Current Planning

Planning Services Division Resource Management Department 675 Texas Street Fairfield, CA 94533

PHONE: (707) 784-6765 FAX: (707) 784-4805

EMAIL: NNFerrario@SolanoCounty.com

6 LIST OF PREPARERS

This Initial Study was prepared by the Solano County Department of Resource Management. The following staff and consultants contributed to the preparation of this Initial Study:

6.1 Other Preparers

Solano Land Trust

Nicole Byrd, Director

Ben Wallace, Project Manager

Steve Kohlmann, PhD, Stewardship Director

Grassetti Environmental Consulting

Richard Grassetti, Principal

ESA - PWA

Anne Borgonovo, P.E., Hydrology Leader

Christina Toms, Ecological Engineer

Peter Baye, Consulting Ecologist

Leonard Liu, Avian Biologist

Tierra Resource Management

Steve Kohlmann, PhD, Principal

7 DISTRIBUTION LIST

Federal Agencies

- US Army Corps of Engineers (Corps)
- US Fish And Wildlife Service (USFWS)
- National Oceanic and Atmospheric Administration (NOAA)
- US Coast Guard (USCG)
- US Bureau of Reclamation (USBR)

State Agencies

- •
- Coastal Conservancy
- California Department of Fish and Wildlife (CDFW)
- California Department of Public Health (CDPH)
- California State Lands Commission (CSLC)
- State Historical Preservation Office (SHPO)
- State Water Resources Control Board (SWRCB)

Regional Agencies

- Bay Conservation and Development Commission (BCDC)
- Regional Water Quality Control Board -- San Francisco Bay Region (SFBRWQCB)
- Bay Area Air Quality Management District (BAAQMD)

Local Agencies

- Solano County Department of Resource Management,
 - o Building and Safety Services Division
 - o Environmental Health Services Division
 - o Parks and Recreation Division
 - Planning Services Division
 - o Public Works Division
- Solano County Agricultural Commissioner
- Solano County Mosquito Abatement District (SCMAD)
- Suisun Fire Protection District
- Suisun Resource Conservation District (Suisun RCD)

8 REFERENCES

- Archaeological Resource Services (ARS) 1989. Flynn, Katherine, William Roop and Dennis Gosser. An Archaeological Evaluation of Rush Ranch, Solano County, California (ARS 88-98). February 1989. Prepared for Wetland Research Associates, Inc. under contract to the Solano County Farmlands and Open Space District (sic).
- Bay Area Air Quality Management District (BAAQMD), December 1999. BAAQMD CEQA Guidelines, Assessing the Air Quality Impacts of Projects and Plans.
- Bay Area Air Quality Management District (BAAQMD), May 2012. BAAQMD CEQA Air Quality Guidelines.
- Baye, P.R. and Grewell, B.J. 2011. Partial Flora of Estuarine Vegetation at Rush Ranch, Suisun Marsh, Solano Co., California. San Francisco Estuary and Watershed Science, 9(3)
- California Air Pollution Control Officers Association (CAPCOA), 2008. CEQA and Climate Change: Evaluating and Addressing Greenhouse Gas Emissions from Projects Subject to the California Environmental Quality Act.
- California Air Resources Board (CARB), 2008c, Climate Change Scoping Plan.
- California Air Resources Board, June 2008a. Climate Change Draft Scoping Plan, A Framework for Change.
- California Air Resources Board, October 2008b. Climate Change Draft Scoping Plan, A Framework for Change.
- California Air Resources Board. ADAM Air Quality Data Statistics (http://www.arb.ca.gov/adam/welcome.html), accessed January 12, 2013.
- California Department of Fish and Wildlife. 2009. California Clapper Rail, California Black Rail, Suisun Marsh Survey 2008. Report to: California Department of Water Resources, Contract # 4600008033. March 9, 2009.
- Caltrans, 2004.Transportation- and Construction-Induced Vibration Guidance Manual, Prepared by Jones & Stokes.
- Caltrans1998. Technical Noise Supplement.
- Cunniff, Patrick, 1977. Environmental Noise Pollution.
- Ferner, M.C., editor. 2011. A profile of the San Francisco Bay National Estuarine Research Reserve. San Francisco Bay National Estuarine Research Reserve. San Francisco, CA. 345 p. plus appendix.
- Goals Project. 2000. Baylands Ecosystem Species and Community Profiles: Life histories and environmental requirements of key plants, fish and wildlife. Prepared by the San Francisco Bay Area Wetlands Ecosystem Goals Project. P.R. Olofson, editor. San Francisco Bay Regional Water Quality Control Board, Oakland, Ca.

- Grewell, B.J. 2005. Population census and status of the endangered soft bird's-beak (*Cordylanthus mmollis* ssp. *mollis*) at Benicia State Recreation Area and Rush Ranch
- Grewell, B.J., M.A. DaPrato, P.R. Hyde, & E. Rejmankova. 2003. Experimental reintroduction of endangered soft bird's beak to restored habitat in Suisun Marsh. Final report submitted to CALFED Ecosystem Restoration Project 99-N05.
- KC Engineering Consultants. 2006. Geotechnical Investigation on Proposed Rush Ranch Multi-Use Structure. November 29, 2005, Revised February 8, 2006.
- Parker, A.T. and R.A. Cohen. 2011. A Comparison of Water Column Nutrients and Pelagic Chlorophyll-a in Salt Marsh Sloughs and Main Channel Habitats of the Northern San Francisco Estuary. A profile of the San Francisco Bay National Estuarine Research Reserve. San Francisco, CA.
- San Francisco Bay National Estuarine Research Reserve (NERR). 2008-2012. nerrsdata.org.
 Research was conducted under an award from the Estuarine Reserves Division, Office of
 Ocean and Coastal Resource Management, National Ocean Service, National Oceanic and
 Atmospheric Administration.
- San Francisco Bay NERR. 2011. A Profile of the San Francisco Bay National Estuarine Research Reserve. December 14, 2011.
- San Francisco Bay Region Water Board Quality Control Board (RWQCB). NPDES Electronic Reporting System, Fairfield/Suisun self-monitoring report. July 12.
- San Francisco Estuary and Watershed Science (SFEWS). Volume 9, Issue 3, 2011 & Volume 10, Issue 2, 2012. Edited by SF Bay NERR Research Coordinator Matt Ferner.
- San Francisco Estuary and Watershed Science, 9(3) http://escholarship.org/uc/item/6j89531r
- Schoellhamer, D.H. 2011. Sudden clearing of estuarine waters upon crossing the threshold from transport- to supply-regulation of sediment transport as an erodible sediment pool is depleted: San Francisco Bay, 1999: Estuaries and Coasts 34(5):885-899.
- Solano County Airport Land Use Commission, Travis Air Force Base Land Use Compatibility Plan, Adopted June 13, 2002. Prepared by Shutt Moen Associates, Santa Rosa, California.
- Solano County, CCalifornia. Report prepared for Solano County Water Agency, December
- Solano County, Solano County General Plan, Public Health and Safety Chapter 5, 2008.
- U.S. Geological Survey. 1993. Revised Official Map, Fairfield South Quadrangle. 7.5 Minute Series (Topographic), January 1993
- United States Bureau of Reclamation (USBR), California Department of Fish and Wildlife (CDFW), and United States Fish and Wildlife Service (USFWS). 2011. Suisun Marsh Habitat Management, Preservation and Restoration Plan Final EIS/EIR.
- United States Environmental Protection Agency (USEPA) Division of Prevention, Pesticides, and Toxic Substances. 1993. Reregistration Eligibility Decision (RED) Facts: Glyphosate. EPA-738-F-93-011. September. Online at http://www.epa.gov/oppsrrd1/REDs/factsheets/0178fact.pdf

- United States Environmental Protection Agency (USEPA) Division of Prevention, Pesticides, and Toxic Substances. 2005. Reregistration Eligibility Decision (RED) Facts: Chlorsulfuron. EPA-738-F-05-002. May. Online at http://www.epa.gov/oppsrrd1/REDs/factsheets/chlorsulfuron_factsheet.pdf
- United States Environmental Protection Agency (USEPA) Division of Prevention, Pesticides, and Toxic Substances. 2006. Reregistration Eligibility Decision for Imazapyr. EPA-738-R-06-007. Online at http://www.epa.gov/oppsrrd1/REDs/imazapyr_red.pdf
- United States U.S. Environmental Protection Agency, Noise from Construction Equipment and Operations, Building Equipment, and Home Appliances, 1971.
- Vollmar Consulting (Vollmar). 2006. Report on Vernal Pool/Contra Costa Goldfield Surveys on
- Wetlands and Water Resources, Inc. 2010. Rush Ranch Existing Conditions Final Report. prepared by Wetlands and Water Resources, Inc. with Vollmar Natural Lands Consulting, and Association of Environmental Professionals (AEP), 2007. Alternative Approaches to Analyzing Greenhouse Gas Emissions and Global Climate Change in CEQA Documents.
- Whitcraft C., B. J. Grewell, and P. R. Baye. 2011. Estuarine Vegetation at Rush Ranch Open Space Preserve, San Franciso Bay National Estuarine Research Reserve, California
- Wiener, J.G., D.P. Krabbenhoft, G.H. Heinz, and A.M. Scheuhammer. 2003. Ecotoxicology of mercury. In: Hoffman, D.J., Rattner, B.A., Burton, G.A. Jr., and Cairns J. (eds) Handbook of Ecotoxicology, 2nd ed. CRC Press, Chapter 16.

9	APPENDIX A: SPECIAL STATUS SPECIES TABLES

Species	Status	Preferred Habitat(s)	Occurrence on Site
Fish			
	FE	Cooler (<20-22 °C), well-oxygenated, tidal freshwater	May occasionally utilize subtidal
Delta smelt		(<2 ppt) habitats in the upper SF Estuary	channel habitats in Suisun, First
(Hypomesus transpacificus)			Mallard, and Second Mallard Sloughs
	CSSC	Estuarine open waters with salinity between 15-30 ppt	May occasionally utilize subtidal
Longfin smelt (Spirinchus		(juveniles through pre-spawn adults) or <2 ppt	channel habitats in Suisun, First
thaleichthys)		(spawning adults)	Mallard, and Second Mallard Sloughs
	FT	Moderately shallow (<4 m), narrow, turbid, sloughs	Utilizes subtidal channel habitats in
Sacramento splittail (Pogonichthys		lined with tules and other emergent vegetation in the	Suisun, First Mallard, and Second
macrolepidotus)		SF Estuary	Mallard Sloughs
Chinook salmon (Oncorhynchus	See	Spawning and rearing: Cooler, well-oxygenated,	May rarely utilize subtidal channel
tshawytscha): C.V. fall and late run	ESU,	freshwater habitats throughout SF Estuary	habitats in Suisun, First Mallard, and
ESU (SSC), Sac. River winter run	left		Second Mallard Sloughs
ESU (FE), C.V. spring run ESU (FT)			
Steelhead (Oncorhynchus mykiss):	FT	Spawning and rearing: Cooler, well-oxygenated,	May rarely utilize subtidal channel
Central Valley DRS		freshwater habitats throughout SF Estuary	habitats in Suisun, First Mallard, and
Central Valley DPS			Second Mallard Sloughs
Amphibians and reptiles	FCCC	Freehousten and breekish wands warmsh and large as	Midgensed in Cuieus March, changel
Northwest pond turtle (Actinemys	FSSC, CSSC	Freshwater and brackish ponds, marsh and lagoons,	Widespread in Suisun Marsh, channel
<i>marmorata)</i> California tiger salamander		slow-moving streams	banks and channels
California tiger salamander (Ambystoma californiense)	FE, CE	Seasonal pools (breeding), grassland mammal burrows (estivation)	Not detected at Rush Ranch; potential suitable habitat present
California red-legged frog (Rana	FT, CT	Freshwater and fresh-brackish ponds and seasonal	Not detected at Rush Ranch; suitable
draytonii)	11,01	pools, marshes	habitat present
Birds			nasitat present
Direct	FE	Tidal salt and brackish marshes in SF Estuary with	Rush Ranch is regionally important
		unrestricted daily tidal flows, adequate invertebrate	habitat. Present in tidal marsh plains
California clapper rail		prey food supply, well developed tidal channel	around First and Second Mallard
(nesting/foraging) (Rallus		networks, and suitable nesting and escape cover during	Sloughs; may also utilize diked marsh
longirostris obsoletus)		extreme high tide	habitat at Goat Island Marsh
California black rail	CT,	Tidal marsh habitat in SF Estuary	Rush Ranch is regionally important

Species	Status	Preferred Habitat(s)	Occurrence on Site	
(nesting/foraging) (Laterallus	FSSC		habitat. Present in tidal marsh plains	
jamaicensis coturniculus)			around First and Second Mallard	
			Sloughs; may also utilize diked marsh	
			habitat at Goat Island Marsh	
	CSSC	Not well known; inhabits wet meadows and coastal	Rush Ranch may be regionally	
		tidal marshes in winter	important winter habitat. Known from	
Yellow rail (Coturnicops			tidal marsh SW of ranch complex near	
noveboracensis)			tidal portion of Spring Branch Creek	
Cooper's hawk (nesting)	CWL	Nests in trees, typically hunts in woodlands and forests;	May occasionally forage over the site.	
(Accipiter cooperii)		target prey is small to medium birds.		
Golden eagle (nesting/foraging)	CWL	Nests on cliffs or tall trees; hunts in open grasslands	Known from general region and likely	
(Aquila chrysaetos)	CFP	and other open habitats; target prey includes small	to forage in grasslands on site.	
		mammals and birds		
Short-eared owl (nesting)	CSSC	Nests on the ground in grasslands and other tall	Rush Ranch is regionally important	
(Asio flammeus)		herbaceous habitats; hunts in grasslands, marshlands	habitat. Nests in significant numbers	
		and other open habitats; target prey is voles but also	within the grasslands on the alluvial	
		hunts other small mammals and birds.	fans; hunts within the grassland and marsh habitats.	
Mastern hurrowing out (nesting)	CSSC	Nosts in subtarrangen sites especially California	At least one adult has been observed	
Western burrowing owl (nesting) (Athene cunicularia hypugea)	CSSC	Nests in subterranean sites, especially California ground squirrel burrows but also under rip-rap piles, in	on the site during the breeding season	
(Athene cunicularia hypugea)		culvert pipes, and other man-made features; prefers	(June) indicating the species may breed	
		open to low grassland and open shrub habitats where it	on site.	
		nests and hunts; target prey is small rodents and large	on site.	
		insects.		
Swainson's hawk	СТ	Summer nesting migrant; nests in trees; hunts in open	No documented occurrences on the	
(nesting/foraging)		grasslands and low agricultural fields (such as alfalfa);	site but common in the general region	
(Buteo swainsoni)		target prey is small mammals, birds and insects.	of eastern Solano County and likely to	
,			hunt on site, at least occasionally.	
Northern harrier (nesting)	CSSC	Nests on the ground, typically in shrubby or tall	Rush Ranch is regionally important	
(Circus cyaneus)		herbaceous vegetation at the edge of a marsh; hunts in	habitat. Commonly observed hunting	
		open grasslands and marsh habitat; target prey is small	and nesting on the site.	

Species	Status	Preferred Habitat(s)	Occurrence on Site
		mammals, birds, reptiles, and insects.	
White-tailed kite (nesting) (Elanus caeruleus)	CFP	Nests in trees; hunts in open grasslands, marshlands, low agricultural fields and other open habitats; target prey is small mammals but will also hunt small birds, reptiles and insects.	Occasionally observed on the site hunting over the grasslands and marshlands.
Loggerhead shrike (Lanius Iudovicianus)	CSSC	Nests in shrubs; hunts in grasslands, open scrub, low agricultural fields and other open habitats; target prey includes insects, reptiles, and small mammals.	Known to forage on the site.
California horned lark (Eremophila alpestris actia)	CWL	Nests on the ground in grasslands; hunts primarily in grasslands; target prey includes insects and other terrestrial invertebrates.	Forages and likely nests on the site.
Tricolored blackbird (breeding colony) (Agelaius tricolor)	CSSC	Colonial nester within tall emergent marsh and riparian scrub habitat; hunts primarily in grasslands, riparian scrub, and some annual croplands; target prey is insects and other terrestrial invertebrates.	Known from the general region with potential to nest in emergent marsh habitat within the man-made stock pond along Spring Branch Creek and perhaps within the estuarine marsh habitats.
Suisun song sparrow (nesting/foraging) (Melospiza melodia maxillaries)	FSSC	Broad range of tidal and non-tidal wetland habitats throughout Suisun, including riparian areas, permanent ponds, and ditches with ample vegetation and brackish water	Rush Ranch is regionally important habitat. Known to forage and nest on the site.
Salt marsh common yellowthroat (Geothylpis trichas sinuosa)	CSSC	Wintering: tidal marshes and other habitats (often wetland ecotones) such as riparian thickets, freshwater marshes, marshy coastal forb vegetation, and brush or scrub near wetlands; breeding: brackish marsh, salt marsh, and associated wetland habitats	Rush Ranch is regionally important habitat. Known to forage and nest on the site.
Mammals			
Salt marsh harvest mouse (Reithrodontomys raviventris)	FE	Saline or subsaline marsh habitats around the SF Estuary and mixed saline/brackish areas in Suisun	Rush Ranch is regionally important habitat. Known from both tidal marsh and diked marsh habitats on the site.
Suisun shrew (Sorex ornatus	FSSC,	Primarily known from ecotone between tidal wetlands	Rush Ranch is regionally critical

Species	Status	Preferred Ha	oitat(s)	Occurrence on Site
sinuosus)	CSSC	and grasslan	d uplands along Grizzly Island and the	habitat; known to breed and forage on
		northern extr	remes of Suisun Marsh	upland-estuarine ecotones on site.
Regionally Rare Invertebrates				
Hymenopteran bumblebee mimics	N/A	Erosional sca	rps at alluvial fan and distributary channel	Known from alkali flats, meadows,
(Anthophora stanfordia)		•	egetated, weakly cohesive vertical slopes	seasonal pools, and erosion scars in the
		in soft sandst	one or sandy subsoil	lower alluvial fans at Suisun Hill Hollow and Spring Branch Creek.
Tiger beetle family taxa	N/A	In/near fresh	sediment deposits of unconsolidated or	Known from alkali pools in the lower
(Cicindelidae), including Cicincdela		•	solidated, noncohesive silty or sandy	alluvial fans at Spring Branch Creek and
haemorrhagica, C. senilis		l	to approximately 30 cm depth, avoiding	potentially Suisun Hill Hollow.
		dense root zo		
Staphylinid and Anthribid beetles	N/A	Playa-like, alk	cali flats	Known from Spring Branch Creek
22	21/2			alluvial fan.
Mutilid wasps (Mutillidae):	N/A	Alkali ponds a	and flats	Known from Spring Branch Creek
Sphaeropthalma edwardsii,				alluvial fan.
Photomorphus spp. Coleaopterid beetles - <i>Gyascutus</i>	N/A	On Chanana	diagona on and Frankonia in alluvial flats	Known from Christ Branch Crook
spp., potentially <i>G. pacificus</i>	IN/A	and also in tie	diaceae sp. and Frankenia in alluvial flats	Known from Spring Branch Creek alluvial fan.
Camel spider/Sun-scorpion	N/A		d barren trampled trails	Known from Spring Branch Creek
(Sulifugae)	,			alluvial fan.
Aquatic Coleopteran beetles	N/A	Vernal pool flats and upla	and alkali vernal pool habitats of alluvial	Known from Spring Branch Creek and Suisun Hill Hollow alluvial fans.
(Dytiscidae and Hydrophilidae) Heterocidae (mud-loving beetles	N/A	Alkali vernal		Known from Spring Branch Creek
with scissor jaws)	IN/ A	Alkali verilar	50015	alluvial fan.
Robber-fly (<i>Wilcoxia</i> spp.)		N/A	Alkali flats and barren trampled trails	Known from Spring Branch Creek
				alluvial fan.
Plants				
Bolander's water-hemlock (Cicuta maculata		FSSC	Brackish tidal high marsh	Rare in SF Estuary and CA; Rush
L. var. bolanderi, syn. Cicuta bolande		FF 6F	Describe Challes to second and the	Landing, local
Suisun thistle (Cirsium hydrophil	um var.	FE, CE	Brackish tidal high marsh near channel	Rare, endemic to Suisun Marsh; limited

Appendix A: Special Status Species Table

Species	Status	Preferred Ha	bitat(s)	Occurrence on Site
hydrophilum)			or ditch banks	to Rush Ranch tidal marsh
Soft bird's-beak (Chloropyron molle)		FE, CE	Brackish tidal high marsh	Rare, endemic to northern San Francisco Estuary; local at Rush Ranch tidal marsh
Jepson's tule pea (Lathryrus jepson jepsonii)	ii var.	FSSC, CSSC	Brackish tidal high marsh channel banks, levees	Uncommon in eastern San Francisco Estuary and Delta; locally in Rush Ranch tidal marsh
Mason's lilaeopsis (<i>Lilaeopsis masonii</i>)		FSSC, CSSC	Brackish tidal marsh turf, eroded banks	Uncommon in eastern San Francisco Estuary, occasional at Rush Ranch tidal marsh
Lyngbye's sedge (Carex lyngbyei)		N/A	Brackish tidal low marsh, middle marsh	Rare in SF Estuary; Hill Slough, upper Suisun Slough
Suisun aster (Symphiotrichum lentum)	FSSC, CSSC	Brackish tidal high marsh	Uncommon in eastern San Francisco Estuary and Delta; locally in Rush Ranch tidal marsh

10 APPENDIX B: SMP ENVIRONMENTAL COMMITMENTS

11.	APPENDIX C: DRAFT MITIGATION MONITORING AND REPORTING
	PLAN.


SEE EXHIBIT B, ATTACHED TO THE STAFF REPORT

12 APPENDIX D: WILDLIFE HAZARD ASSESSMENT

Bird Hazard Assessment

Rush Ranch Habitat Restoration projects

Solano County, California



January 4, 2016

Steve G. Kohlmann, PhD, CWB Stewardship Director Solano Land Trust 1000 Texas Street Suite C Fairfield, CA 94534

Contents

1	Ir	ntrod	uction	3
	1.1	Purp	pose	3
	1.2	Site	description	5
	1.3	Exis	ting conditions	6
	1.4	Met	thods	6
2	В	ird H	azard Assessment	8
	2.1	Exis	ting Conditions and Bird Use	8
	2.2	Prop	posed Habitat Restoration and Projected Bird Use	. 10
	2.:	2.1	Tall marsh	. 10
	2.:	2.2	Short Marsh	. 11
	2.:	2.3	Tidal sloughs/ Subtidal Channel and Forebay	. 11
	2.:	2.4	Levees and berms	. 12
	2.:	2.5	Ponds	. 12
	2.:	2.6	Seasonal wetland	. 13
3 Summary and Conclusions			ary and Conclusions	. 14

1 Introduction

1.1 Purpose

Rush Ranch, an open space property owned by the non-profit Solano Land Trust (SLT), is a 2,070-acre site within the northern portion of Suisun Marsh, one of the largest estuarine marshes in the United States (Figure IS-1). The property includes 1,050 acres of tidal brackish wetlands, 80 acres of diked wetlands, and 940 acres of upland grasslands that include multiple seasonal streams and ponds. The site's tidal wetlands comprise the largest remaining piece of tidal marsh within Suisun Marsh.

The Rush Ranch Management Plan (SLT 2014) sets forth a suite of interrelated habitat restoration and improvement projects ("Project"), designed to restore and enhance the core conservation values and public benefits associated with Rush Ranch. The purpose of these projects is to restore connectivity across the estuarine, alluvial, and terrestrial landscape to the maximum extent feasible and to enhance the educational and recreational experience of visitors within the constraints of a working ranch. By restoring the property to a natural tidal system and enhancing connectivity via fluvial and riparian habitats, the Project will increase the habitat value for special-status species and a variety of other native species.

The four proposed sites for the Project include:

- 1. Goat Island March (GIM) restoration of tidal marsh
- 2. Suisun Hill Hollow (SHH) restoration of fluvial drainage
- 3. Lower Spring Branch Creek (LSBC) restoration of fluvial drainage and tidal marsh
- 4. Upper Spring Branch Creek (USBC) restoration of fluvial drainage

The Solano County Airport Land Use Commission (ALUC) has expressed concern that the Project may create impacts on Travis Air Force Base from waterfowl hazards (ALUCP, dated Oct. 2015). The Travis Air Force Base Land Use Compatibility Plan¹ ("Plan"), adopted by the Solano County ALUC (June 13, 2002), delineated several compatibility zones around the Base which prohibit certain land uses within their boundaries. The Plan identifies two wildlife hazard zones, the Bird Strike Hazard Zone and the Waterfowl Hazard Zone C/Outer Perimeter, which contain specific development requirements. The Bird Strike Hazard Zone is delineated by a radius 14,500 feet from the runway centerlines. The Outer Perimeter is located five miles from the farthest edge of the Air Force Base's air operations area (AOA), which the FAA recommends for any hazardous wildlife attractant if the attractant could cause hazardous wildlife movement into or across the approach or departure airspace. The Outer Perimeter is based on the fact that Travis AFB serves turbine-powered aircraft. Together, these perimeters encompass portions of all compatibility zones and present additional conditions on certain types of land uses that are known to attract wildlife that are hazardous to aircraft operations.

¹ https://admin.solanocounty.com:4433/civicax/filebank/blobdload.aspx?blobid=21438

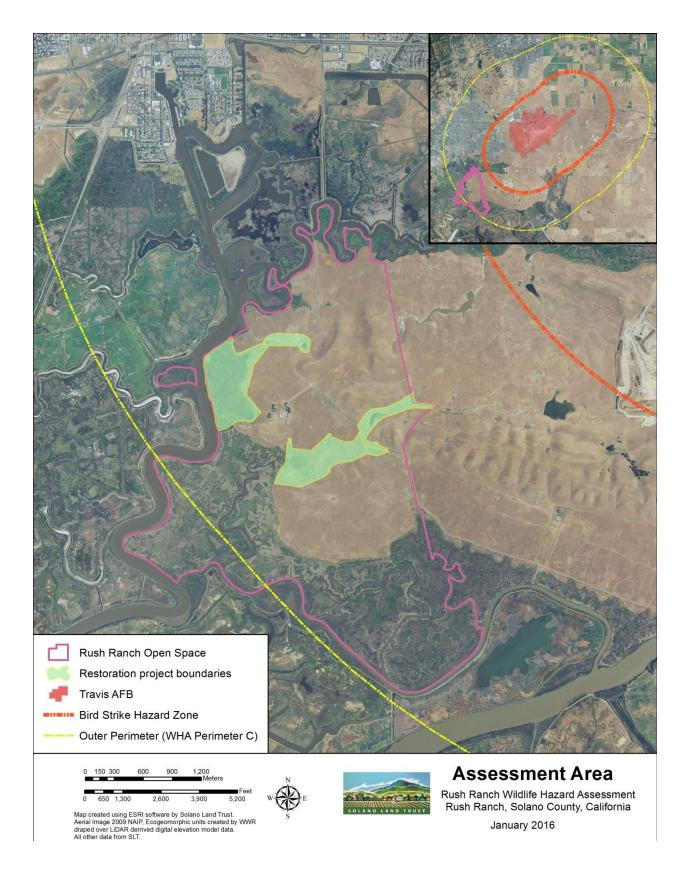


Figure 1: Wildlife Hazard Assessment Area, Rush Ranch, Solano County

The Project site is located outside the Bird Strike Hazard Zone but within the newly created Waterfowl Hazard Zone C/Outer Perimeter (Figure 1). In addition, the Federal Aviation Administration (FAA) makes recommendations pertaining to airport operations area (used by turbine powered aircraft) and any hazardous wildlife attractants (FAA Advisory Circular 150/5200-33B, 08/28/2007). This bird hazard assessment has been prepared to address the concerns of the ALUC and the Base and to evaluate the potential increase in use of the proposed Project by bird species hazardous to aircraft.

1.2 Site description

The Project is located in northwestern Suisun Marsh at Rush Ranch in Solano County, a permanently protected open space owned and operated by Solano Land Trust (SLT) and noted as a San Francisco Bay National Estuarine Research Reserve Site (SF-NERR) (see Figure IS-1. Regional Map). Suisun Marsh is a brackish marsh north of Suisun Bay, situated between the Sacramento - San Joaquin River Delta to the east and Carquinez Strait and San Pablo Bay to the west.

Abutting the upslope gradient of the Potrero Hills, Rush Ranch is the largest remnant tidal wetland in the entire Bay area and is characterized by a diversity of tidal wetland habitats ranging from reference conditions to diked, truncated channels connected to managed waterfowl ponds. Rush Ranch includes 1,050 acres of tidal brackish marsh and seasonal creeks with active alluvial fans, 80 acres of diked muted-tidal wetlands, and 940 acres of upland grasslands.

The Project sites at Rush Ranch comprise major fluvial drainages connecting uplands with the marsh. Suisun Hill Hollow originates at the base of Suisun Hill near a seasonal spring and merges into a broad fluvial depression/seasonal wetland modified by quarrying, road building and an artificial berm before entering GIM, an artificially diked seasonal wetland. Spring Branch Creek provides the upland transition to First Mallard Slough, a dendritic network of channels that retain connectivity with vegetated intertidal marsh.

The property is surrounded by sloughs to the north, west, and south, with private hunting clubs and state run wildlife reserves across the channel. The uplands are characterized by rolling hills and older alluvial terraces dominated by California annual grassland. Connectivity between slough, tidal marsh, seasonal creek, and rolling uplands, with relatively few artificial barriers, is one of the most distinguishing features of Rush Ranch. The property is bounded by private rangeland to the east. The site is within two County Zoning Districts, Limited Agriculture (AL - 160) and Marsh Preservation (MP) and includes Assessor Parcel Nos 0046-140-040, 0046-140-050, 0046-140-060, 0046-140-070, 0046-150-010, 0046-150-030, and 0046-160-080.

1.3 Existing conditions

The property supports habitat for a variety of special-status species that are dependent upon tidal marsh habitats; for these species, Rush Ranch provides the largest contiguous area of suitable habitat within all of Suisun Marsh. Rush Ranch provides a home for numerous federally and state-listed threatened and endangered species, including the last known metapopulation of the Suisun thistle (Cirsium hydrophilum var. hydrophilum). The United States Fish and Wildlife Service (USFWS) designated much of the marsh at Rush Ranch as critical habitat for Suisun thistle and soft bird's beak (Cordylanthus mollis ssp mollis), and the only known contemporary San Francisco Estuary population of Bolander's water-hemlock (Cicuta bolanderi, syn. C. maculata var. bolanderi), a globally rare plant. Target recovery species for habitat management and enhancement operations at Rush Ranch include the federally endangered California clapper rail (Rallus longirostris obsoletus), California black (Laterallus jamaicensis coturniculus; listed as "threatened" by the state of California and is a federal species of concern), yellow rail (Coturnicops noveboracensis; a California species of special concern), the Suisun song sparrow (Melospiza melodia maxillaries, a federal species of concern), Salt marsh common yellowthroat (Geothylpis trichas sinuosa, a state species of special concern), the federally endangered Salt marsh harvest mouse (Reithrodontomys raviventris), Suisun shrew (Sorex ornatus sinuosus, a federal and state species of concern), the tricolored blackbird (Agelaius tricolor, a State endangered species) and the federally threatened California tiger salamander(Ambystoma californiense). Rush Ranch's regionally unique morphology therefore makes it particularly well-suited to supporting fish species. The Spring Branch Creek corridor in particular harbors a high diversity and abundance of fishes (J. Durand, pers. comm. 2010), including the federally endangered Delta smelt (Hypomesus transpacificus), Longfin smelt (Spirinchus thaleichthys, a state species of special concern), the federally threatened Sacramento splittail (Pogonichthys macrolepidotus) Chinook salmon (Oncorhynchus tshawytscha) and Steelhead (Oncorhynchus mykiss).

1.4 Methods

Solano Land Trust (SLT) wildlife biologist and Stewardship Director Steve Kohlmann PhD, CWB analyzed wildlife data for this report using the following methodology:

Rush Ranch is a popular birding and nature observation location, visited by up to 20,000 people each year. A popular bird observation database (ebird²) was queried, using all available data collected for Rush Ranch for the past 15 years. Species observations by hazard score (Cleary and Dolbeer 2005³) were combined. The relative hazard score is based on the sum of percent of strikes by bird species (or groups of species) causing damage or effect-on flight, scaled

http://ebird.org/ebird/GuideMe?cmd=decisionPage&getLocations=hotspots&hotspots=L469673&bYear=1900&eYear=2015&bMonth=1&eMonth=12&reportType=location&

²

³ Cleary, E. C., and R. A. Dolbeer. 2005. Wildlife hazard management at airports, a manual for airport personnel (2nd edition). U.S. Department of Transportation, Federal Aviation Administration, Office of Airport Safety and Standards, Washington, DC USA. 348 pages (http://wildlife-mitigation.tc.faa.gov/).

downward from 100 (with 100 being the score for the species, or group of species, with the maximum summed values). For each group of species with a common hazard score, the relative percentage of observers that report a species within the specified date range for Rush Ranch were calculated. This provides a good indicator of the relative occurrence of birds occupying the site.

A comparison of existing and proposed acreage of habitat type for the Project and availability of individual habitat types for each group of birds in order to assess increase of habitat type (and thus may support more individuals) or decrease (and thus would potentially support fewer individuals than present) with Project implementation. A final conclusion is developed from the overall assessment and net change in the hazard score for aircraft within the Project area.

2 Bird Hazard Assessment

2.1 Existing Conditions and Bird Use

A total of 174 species of birds have been observed at Rush Ranch during the past 15 years. The most frequently observed bird groups are blackbirds/starlings, hawks, owls, herons and sparrows. A summary of actual occurrence records of bird species groups that are of potential hazards to aircraft is provided in Table 1.

Table 1: Relative frequency of observation of different bird species groups, Rush Ranch, Solano County (2000-2015)

Group	Relative Hazard Score	Relative
		Frequency
		Indicator
Swallows	2	5%
Sparrows	4	9%
Blackbirds-starlings	9	18%
Crows-ravens	12	4%
Shorebirds	12	7%
Kestrel	14	4%
Owls	16	8%
Doves	17	5%
Gulls	22	3%
Herons	22	8%
Rock dove	24	1%
Hawks	25	12%
Eagles	31	2%
Ducks	37	6%
Pelicans	44	2%
Crane	48	0%
Osprey	50	0%
Geese	52	2%
Vultures	63	4%

The observed bird groups are associated or attracted to the Project areas in various ways (Table 2). For the purposes of the bird hazard assessment, habitats are identified as general categories defined by the overall structure of the vegetation or landscape as it relates to bird use. The vegetation structure, bird use, and potential bird hazards are discussed for each bird habitat in Section 2.2.

Table 2: Bird groups and their primary habitat features and attractants; Rush Ranch, Solano County.

Group	Principal habitat features within the Project Area
	Other than a potential source of carrion (road kill on Grizzly Island Road) the Project
Vultures	area has no special features such as roosts or nesting sites that would attract turkey
	vultures.
	Open grassy areas for foraging during winter and spring when protein rich green grass
Geese	is present. Geese primarily use open grasslands near water during spring and early
	summer.
	No particular attractants, the open waters of Suisun Slough are generally turbid and
Osprey	do not provide optimal foraging habitat for this visual fish predator. No fish are
	present in ponds.
Crano	Cranes are primarily attracted to agricultural fields and flooded grasslands which do
Crane	not exist at Rush Ranch.
	No particular attractants exist at Rush Ranch; white pelicans are occasionally
Pelicans	observed on the open waters of Suisun Slough, but generally prefer larger bodies of
	water such as bays or lakes.
	The sloughs and ponds provide some loafing habitat. The tall marsh and dense grassy
Ducks	areas may provide some nesting habitat. Depending on the amount of surface water
	present, seasonal pools may attract pairs or small groups for foraging and/or loafing.
Fagles	Golden eagle: open grassy areas for foraging (California ground squirrels); bald eagles
Eagles	are rarely observed, primarily along sloughs.
Hawks	Open grassy areas and short marsh for foraging. Dry marsh areas and upland grassy
Пашкъ	communities for nesting northern harriers. Small mammal populations as a prey base.
Rock dove	No particular attractants for rock pigeons, but flocks could occasionally forage in the
ROCK dove	Project area near the barn and headquarters area.
Gulls	No particular attractants for gulls, but flocks could be attracted to full ponds, pools or
Guiis	flooded grassland after heavy rains.
Horons	Tidal sloughs and freshwater marsh supporting populations of fish and/or frogs; also
Herons	grasslands with small mammal population in winter and spring.
Doves	Open areas for foraging and resting, but outside the headquarters area no particular
Doves	attractants within the Project area compared to surrounding landscape.
	Open grasslands provide potential roosting, foraging, nesting habitat, and wintering
Owls	habitat burrowing owls near the Suisun Hill Hollow site. Great horned owls and barn
OWIS	owls roost, nest and forage at or near the headquarters area and used tall trees and
	buildings as roost and perch sites.
Kestrel	Open grasslands as foraging habitat for small mammals and invertebrates, fences and
Kestrei	utility poles as perch sites.
	Other than a potential source of carrion and the presence of tall trees (perch and nest
Crows -ravens	sites of ravens) the Project area has no special features that would attract common
	ravens or American crows.
	Edges of tidal sloughs, mud flats, flooded fields, degraded vernal pools and seasonal
Shorebirds	wetlands for foraging and loafing. Grazed grasslands with short grass for foraging and
	open barren areas as nesting habitat.
	Grazed grassland during winter and spring for foraging, tall emergent vegetation in
Blackbirds-	freshwater ponds for nesting during spring and summer (red-winged and tricolor
starling	blackbirds). Starlings roost at the headquarters area and forage in open, grazed
	grasslands.
Sparrows	Grasslands, marshes, and weedy areas for foraging, wintering, and/or nesting.
Swallows	Open areas, marshes, water bodies for aerial foraging.

2.2 Proposed Habitat Restoration and Projected Bird Use

Estimates of likely habitat change at the four restoration sites are described in the ISMND in Table BIO-1. The GIM and LSBC projects involve tidal marsh habitat restoration, while the Suisun Hill Hollow and Upper Spring Branch Creek projects involve restoration of fluvial drainages and seasonal wetlands.

2.2.1 Tall marsh

At Goat Island Marsh (GIM) and Lower Spring Branch Creek (LSBC) approximately 86 acres of diked muted marsh would be converted to tidal marsh and subtidal (channel/forebay) habitats. The predominant current vegetation community in diked marsh ecosystem is the Tall Marsh. This vegetation community includes vegetation that tend to occur in relatively uniform stands and reach heights ranging from 1.5 to 3 meters. Tall marsh vegetation occurs extensively within the GIM and LSB sites now where surface water is present most of the year or the ground remains saturated, including hardstem bulrush (Schoenoplectus acutus), invasive Phragmites and other tall marsh plants. Tidal marsh has higher ecological value than diked marsh for the target species for habitat enhancement (e.g. California clapper rail, estuarine fish, etc.), but none of these species pose a significant threat to aircraft. Other water bird species that could occur in tall marsh at Rush Ranch are American bittern (Botaurus lentiginosus), sora (Porzana carolina) and Virginia rail (Rallus limicola). None of these species occurs in large aggregations or would increase as a result of establishing tidal flows to the tall marsh.

Tall marsh is an attractant to two groups of birds potentially hazardous to aircraft: ducks and blackbirds. Local water bird species that use tall marsh and could occur in the project sites include gadwall (Anas strepera), mallard (A. platyrhynchos), cinnamon teal (A. cyanoptera), ruddy duck (Oxyura jamaicensis), pied-billed grebe (Podilymbus podiceps), common moorhen (Gallinula chloropus), and American coot (Fulica americana). Cinnamon teal and American coot are the species most likely to nest in tall marsh if adjacent to open water is. These water birds construct their nests within dense stands of cattails and/or bulrushes. Mallards are the most common nesting duck in Solano County, but within the Project site they would most likely nest in grassy or weedy areas on levees or in grassland adjacent to tall marsh, in the diked, short marsh areas, and move their young to areas of open water in the tall marsh after hatching. As nesting species, these water birds would likely occur in relatively low densities. Songbirds typical of tall marsh include marsh wren (Cistothorus palustris), common yellowthroat (Geothlypis trichas), song sparrow (Melospiza melodia), red-winged blackbird (Agelaius phoeniceus), and tricolored blackbird (A. tricolor). The red-winged and tricolored blackbirds are colonial nesters that form large nesting colonies with hundreds of nesting pairs at the USBC stockpondand are occasionally observed in tall marsh vegetation elsewhere at Rush Ranch. Both these blackbird species form large mixed species flocks in winter that typically forage in open grazed areas and farmlands. However, there will be no impact on the amount of suitable nesting habitat for these blackbirds and population levels are not expected to change as a result of the project.

After levee breeches, a conversion to shorter tidal marsh vegetation structure should take place and tall species such as *Typha* will likely decline as a result of increasing salinity and periodic inundation. This conversion is likely to reduce the risk associated with "high strike risk" species that prefer the taller vegetation communities. After restoration, tall marsh will continue to provide habitat for flocks of blackbirds and some species of nesting waterfowl, but due to its expected smaller area of coverage would be less likely to attract large numbers of birds. Overall, tall marsh within the project area does not have any features that would make it any more attractive to any of the hazardous bird groups than the much more extensive areas of this habitat located elsewhere at Rush Ranch and at the adjacent Joyce Island and Hill Slough Wildlife Area, or the surrounding duck clubs.

2.2.2 Short Marsh

The primary goal for restoration is to increase the extent of pickleweed and other short marsh vegetation, the primary habitat of the California black rail, California clapper rail, salt-marsh harvest mouse, and other special-status marsh species. Restoration of tidal action also reduces the inundation period which allows the target species populations to establish and persist throughout the year. Short marsh vegetation is characterized by Baltic rush marsh and pickleweed mats which tend to be relatively low in stature (less than one meter in height) and frequently contain patches of perennial pepperweed (Lepidium latifolium), a non-native invasive species.

Dense stands of pickleweed in tidal areas provides habitat for the California black rail, a State listed threatened species and the California clapper rail and federal and State listed endangered species. Black and clapper rails are very secretive and seldom fly. These species are rarely seen unless high tides force birds into open habitat on higher ground. Short marsh provides habitat for a relatively small assemblage of bird species including some of the species that occur in tall marsh such as mallard, marsh wren, and song sparrow The Suisun song sparrow also occurs in short marsh habitat and is expected to nest in taller stands along tidal sloughs. The northern harrier (*Circus cyaneus*) could nest in drier areas of short marsh, but would most likely use this habitat for hunting voles and other small mammals.

Short marsh within the restoration project site is not expected to be a major attractant to hazardous birds or bird groups. As with tall marsh there are not any features of the short marsh that would make it any more attractive to birds than the extensive areas of existing short marsh habitat at Rush Ranch.

2.2.3 Tidal sloughs/Subtidal Channel and Forebay

Restoration activities at GIM and LSB are expected to increase the natural development of dendritic channels and sloughs, characterized by open water and mud banks vegetated with tall and/or short marsh. During low tides the exposed mud banks are fairly steep and narrow and do not provide ideal shorebird foraging habitat. The large flocks of shorebirds associated with the extensive mudflats typical of shallow bays and estuaries would not be expected to occur

within the tidal restoration areas of Rush Ranch. However, small numbers of some species such as least sandpiper (*Calidris minutilla*) and greater yellowlegs may forage in the limited mudflat habitat within the tidal restoration areas. These shorebirds would most likely occur during spring and fall migration periods. The open water of the sloughs and channels provides foraging and loafing habitat for some species of water birds such as mallard, gadwall, and pied-billed grebe. The small area of open water and narrow channels of the slough within project area will not likely attract large flocks of migrating ducks and/or wintering concentrations of water birds. The mudflat at low tide would most likely be used by individual shorebirds and/or small flocks. In addition, there will be a large reduction in areas of open water during winter and spring due to a breaching of the levees and restoration of tidal flow. In comparison to the vast marsh complex that already exists at Rush Ranch, the small area of slough/mud flat habitat within the Project area represents an insignificant area of concern in regards to bird hazards to aircraft.

2.2.4 Levees and berms

Restoration of tidal action to GIM and LSB will include the removal of levees and other upland features within the marsh ecosystem. Levees typically provide high-elevation ruderal or grassland habitats within the tall or short marsh vegetation matrix. Where they abut open water they may provide habitat for shorebirds and loafing/resting habitat for waterfowl. Grassy levee surfaces may attract foraging geese. At Rush Ranch, levees within the tidal ecosystem are fringed with thick stands of invasive pepperweed and invasive blackberries, which prevent access to open water for waterfowl. Consequently, levees at GIM and LSB are rarely used by geese or waterfowl; their removal will reduce the overall foraging bird habitat for geese by eliminating grassy surfaces within close proximity to open water. In addition, a 200 ft berm will be removed at SHH to restore the alkali seasonal wetland and remove barriers to nutrient transport and sea-level rise. The berm of this impoundment is unvegetated due to heavy use by cattle, but may serve as a loafing and resting area for ducks and geese. Removing the berm and the impoundment will reduce the area's potential to support aggregations of ducks and geese.

2.2.5 **Ponds**

The Project sites at USBC and SHH contain two deep ponds impounded by steep berms (dams) for use as cattle watering ponds. The ponds feature persistent standing water or mud in summer and are usually heavily trampled, with disturbed silt and clay. Typical plant species include freshwater marsh species such as cattail (*Typha spp.*), water-plantain (*Ranunculus alismifolius*), and pondweed (*Potamogeton spp.*). Ponds provide foraging areas for some shorebirds such as black-necked stilt (*Himantopus mexicanus*) and American avocet (*Recurvirostra americana*). The various duck species and American coots can occasionally occur in larger aggregations during winter on open water habitats such as ponds, lakes, bays, and diked wetlands flooded during the winter. When ponds fall dry in the summer, bird use is likely to be minimal, but small numbers of killdeer (*Charadrius vociferus*) may nest or use the area for foraging.

Tricolored blackbird, a special-status species, and red-winged blackbirds are known to consistently nest in the cattail stands at USBC stockpond. This impoundment area will not be altered by the restoration activities. The site will continue to provide cattail stands as nesting area for blackbirds, but it will be fenced to exclude cattle from the pond. This will reduce the amount of mud/unvegetated shoreline and may reduce the site's attractiveness to killdeer and other shorebirds. Although the amount of open water surface may decline after cattle are exclude from the pond, the use of the open water area by ducks and other waterfowl will be unaffected by the restoration activities.

At SHH, a 1-2 acre seasonal artificial impoundment would be converted to stabilized fluvial drainage/seasonal wetland. The removal of the impoundment would reduce the site's potential to support aggregations of waterfowl and shorebirds that may use the area for foraging, resting and loafing. The restoration of the impoundment to stabilized younger alluvial fan habitat will primarily benefit non-avian species (e.g. seasonal wetland plants, rare invertebrates). However, seasonal use of the site by shorebirds and other wetland affiliated wading birds may continue, albeit at a much reduced frequency due to the lack of impounded water and saturated moist soils.

Enlarging the Submerged Aquatic Vegetation pond and channel surfaces within GIM may increase the temporary use by ducks for foraging and loafing, but the overall increase in habitat would be negligible (< 1 acre). At LSBC, a one-acre of tall-marsh impoundment is proposed to be converted to fluvial drainage / short marsh habitat.

Overall, the restoration project will reduce the amount of open water/pond habitat significantly and thereby reduce the risk of bird hazards from these areas to aircraft.

2.2.6 Seasonal wetland

Seasonal wetlands at Rush Ranch are located within primarily degraded younger alluvial fans, characterized by invasive species (e.g., Harding grass, *Phalaris aquatica*), with an understory often including a mix of soft chess, ripgut (*Bromus diandrus*) and medusahead (*Taeniatherum caput-medusae*). Saltgrass is often present and creeping wildrye sometimes intermixed along the lowest edge of the fan near the marsh-terrestrial ecotone. The younger alluvial fans include subhabitats that support an exceptional insect fauna.

At SHH, the seasonal wetlands occupy currently less than 5 acres. Proposed enhancements include planting of riparian scrub species (e.g., *Baccaris, Elymus triticoides, Sambucus mexicanus*) and fencing the site to remove cattle impacts. This will reduce the amount of unvegetated alkali flat habitat and replace it with an alkali-scrub riparian habitat, which will be unsuitable for waterfowl or wading birds.

USBC seasonal wetlands are currently degraded seasonal streams with eroding banks and low vegetation cover due to grazing. The restoration project entails the revegetation of up to 24 acres with riparian willow scrub, native grasses, and some cottonwood trees (*Populus*

fremontia). The riparian vegetation, once mature will increase the amount of habitat for song birds and raptors. Once cottonwood trees have achieved a sufficient height, they may be used by raptors and owls as nesting or perching substrate. However, due to the territoriality of these species, no accumulation of hawks, owls or other bird species are expected.

Overall, enhancement of the seasonal wetlands at Rush Ranch will reduce the amount of bare ground and thus make these habitats less suitable for wading birds or waterfowl. A modest increase of riparian species (primarily song birds, hawks and owls) may be expected.

3 Summary and Conclusions

Typically, conversion of diked, managed marshes to tidal influence is a positive action for reducing bird strikes as tidal restoration tends to favor or promote a shift away from ducks, geese, and large-flocking shorebirds that prefer the more barren or open water typical of diked marshes to smaller birds that pose considerably less hazard risk. The above site-specific analysis makes similar findings and suggests that while there will be changes to habitat conditions and bird use within the Rush Ranch Restoration Project areas, the proposed restoration program will not result in an increase in bird hazards to Travis Air Force Base and should result in a reduction of bird hazards.

These changes by areas or management units within the bank are summarized below:

- Suisun Hill Hollow (SHH): Significantly reduced bird strike hazards by converting a large, open-water seasonal pond (attractive to larger flocks of waterfowl, geese, and other water birds) to vegetated seasonal alkali scrub (attractive to small numbers of water birds and low-hazard-rating shorebird and song bird species) up to 7 acres
- Goat Island Marsh (GIM) and Lower Spring Branch Creek (LSBC): Reduced hazard through elimination of prolonged standing water/ponding (attractive to waterfowl, geese, and other water birds) and conversion to a normal tidal hydrologic regime, with larger extent of short marsh habitat; but expansion of tidal and subtidal channels a small SAV pond may continue to provide some attraction to waterfowl, geese and other waterbirds) – up to 95 acres.
- Upper Spring Branch Creek (USBC): No change to slight possible increase in attractiveness of the area to certain species such as song birds, hawks and owls because of the increased area of tall riparian vegetation. This restoration work will not change/increase populations levels of birds species that are considered hazardous for aircraft strikes, but such species may spend more time on the site than under current conditions. The attractiveness of the area for higher hazard ducks and geese will be minimized through fencing of the impoundment and reducing the amount of short grazed grassland vegetation up to 24 acres.

The proposed restoration activities at Rush Ranch are within the area considered by the 2010 Suisun Marsh Habitat Management, Preservation, and Restoration Plan (SMP) EIS/EIR prepared by the Bureau of Reclamation, California Department of Fish and Game (CDFG), and U.S. Fish

and Wildlife Service (USFWS). The SMP is a comprehensive plan designed to address the various conflicts regarding use of Marsh resources, with the focus on achieving an acceptable multistakeholder approach to the restoration of tidal wetlands and the management of managed wetlands and their functions. The SMP EIR/EIS evaluated several alternatives ranging from a low of 700 acres of tidal marsh restoration to over 9,000 acres of restoration. The preferred alternative identified in the EIR/EIS is 5,000 to 7,000 acres of tidal marsh and protection and enhancement of 40,000 to 50,000 acres of managed wetlands.

The site-specific hazard analysis results presented here are also in agreement with the conclusions of the SMP and the proposed restoration projects and activities were considered under the SMP. The SMP EIR/EIS concluded that tidal marsh restoration under all the alternatives would not significantly impact/increase bird-aircraft strike hazards/air traffic at Travis Air Force Base or any other airport within the County (CDFG et al. 2010).

In summary, habitat restoration at Rush Ranch will result in vegetation communities that favor species using riparian habitats and secretive tidal marsh species. Most significantly, it will effect a reduction in aggregations of waterfowl around ponds. Thus, habitat restoration at Rush Ranch is expected to reduce bird hazards to Travis Air Force Base aircraft.

APPENDIX C: DRAFT MITIGATION MONITORING AND REPORTING PROGRAM

INTRODUCTION

This section provides the Mitigation Monitoring Program (MMRP) Rush Ranch Habitat Restoration, Facility Improvements, and Site Utilization Project for U-90-29 & MD-90-05 Minor Revision No. 2 pursuant to Section 21081.6 of the California Public Resources Code, which requires public agencies to "adopt a reporting and monitoring program for the changes made to the project or conditions of project approval, adopted in order to mitigate or avoid significant effects on the environment." An MMRP is required for the proposed project because the Mitigated Negative Declaration (MND) identified significant adverse impacts, and mitigation measures have been identified to reduce those impacts to less-than-significant levels, where feasible.

The numbering of the mitigation measure follows the numbering sequence found in the Mitigated Negative Declaration (MND). All revisions to mitigation measures that were identified in responses to comments have been incorporated into this MMRP.

Adoption of the MMRP shall occur prior to, or concurrently with, adoption of the proposed project for which the program has been developed.

PURPOSE OF THE MITIGATION MONITORING PROGRAM

The purpose of the MMRP is to:

- ensure that mitigation measures are implemented;
- provide feedback to agency staff and decision makers about the effectiveness of mitigation measures;
- provide learning opportunities for improving mitigation measures on future projects; and
- identify the need for enforcement action before irreversible environmental damage occurs.

The components of the MMRP are addressed briefly below.

Mitigation Measures: The mitigation measures are taken verbatim from the Mitigated Negative Declaration (MND), in the same order that they appear in the Mitigated Negative Declaration (MND).

Monitoring and Enforcement Actions: For every mitigation measure, one or more actions are described. These are the heart of the MMRP, as they delineate the means for implementing the mitigation measures and, in many cases, the criteria for determining whether the measure has been implemented.

Responsible Entity: This column identifies the entity that will undertake the required action. Generally, the contractor is named for actions occurring during grading or construction. On-site inspections will be done by County staff.

Timing/Milestone: Each action must take place during or prior to some part of project development or approval. The timing of actions generally falls into one of the categories shown in the table below.

Monitoring and Enforcement Responsibility: Solano County will have ultimate and legal responsibility for implementation of all mitigation measures. This column indicates which department within the County will conduct the actual monitoring and reporting, as well as take corrective actions when a measure has not been properly implemented.

Mitigation Measures	Responsible Entity	Timing/ Milestone	Monitoring and Enforcement Responsibility
2.1: AESTHETICS:			
Mitigation Measures 2.1: None			
2.2: AGRICULTURAL RESOURCES:			
Mitigation Measures 2.2: AG-1: Prior to construction of habitat restoration projects at Suisun Hill Hollow and Upper Spring Branch Creek, stock water improvements shall be installed and tested for reliability to provide for livestock grazing in the surrounding upland pastures. Stock water improvements shall be kept in a functional condition throughout the life of the project as needed for maintenance of a viable grazing operation. Source water for the stock water improvements may be obtained from within the project sites. At Suisun Hill Hollow, stock water improvements shall be implemented in accordance with Mitigation Measure Bio-3.	SLT	Prior & on-going	Department of Resource Management
Lower Spring Branch Creek is currently fenced and livestock grazing is generally excluded. The proposed habitat restoration project at Lower Spring Branch Creek calls for the removal of a berm and unpaved ranch road currently used for transporting cattle between upland pastures. The conceptual design for the habitat restoration project includes features for transporting cattle across the restored project site. Livestock use of these upland pastures would require ongoing maintenance of livestock corridors throughout the life of the project. Mitigation Measure AG-2 would prevent the loss of livestock transport across the project site and resulting conversion of existing grazing land to nonagricultural use. With this mitigation measure in place, the impact to agricultural land would be <i>less than significant with mitigation incorporated</i> .			

Mitigation Measures	Responsible Entity	Timing/ Milestone	Monitoring and Enforcement Responsibility
AG-2: Habitat restoration at Lower Spring Branch Creek shall include a safe and reliable corridor for the efficient transport of livestock across the project site that is compatible with the proposed restoration goals, which shall be maintained throughout the life of the project.	SLT	On-going	Department of Resource Management
2.3: AIR QUALITY			
 Mitigation Measures 2.3: AQ-1: The Applicant shall require its construction contractor to implement a dust control plan that shall include the following Basic Construction Mitigation Measures as recommended by the BAAQMD: All exposed surfaces (e.g., parking areas, staging areas, soil piles, graded areas, and unpaved access roads) shall be watered two times per day. All haul trucks transporting soil, sand, or other loose material offsite shall be covered. All visible mud or dirt track-out onto adjacent public roads shall be removed using wet power vacuum street sweepers at least once per day. The use of dry power sweeping is prohibited. All vehicle speeds on unpaved roads shall be limited to 15 mph. All roadways, driveways, and sidewalks to be paved shall be completed as soon as possible. Building pads shall be laid as soon as possible after grading unless seeding or soil binders are used. Idling times shall be minimized either by shutting equipment off when not in use or reducing the maximum idling time to 5 minutes (as required by the California airborne toxics control measure Title 13, Section 2485 of California Code of Regulations [CCR]). Clear signage shall be provided for construction workers at all access points. All construction equipment shall be maintained and properly 	SLT	Submit plan prior to start of grading; implementation during construction period	Department of Resource Management

tuned in accordance with manufacturer's specifications. All equipment shall be checked by a certified visible emissions evaluator.	
 A sign with the telephone number and person to contact at the lead agency regarding dust complaints shall be posted in a publically visible location. This person shall respond and take corrective action within 48 hours. The BAAQMD's phone number shall also be visible to ensure compliance with applicable regulations. 	

Mitigation Measures	Responsible Entity	Timing/ Milestone	Monitoring and Enforcement Responsibility
2.4: BIOLOGICAL RESOURCES			
Mitigation Measures 2.4:			
BIO-2: Prior to issuance of a grading permit, a qualified biologist shall inspect all proposed construction areas and access routes and shall flag all suitable SMHM habitat areas for avoidance. The Biologist shall prepare a report and submit the findings to the County. If these areas cannot be avoided, the following measures shall be performed under the supervision of the biologist: • The biologist shall be on-site during all construction activities occurring within wetland areas • In excavation/construction areas, all wetland vegetation shall be removed with hand tools or, (if the area is large enough) scraped with an excavator. The upper six inches of excavated soil shall be stockpiled separately and replaced on top of backfilled material. • In vegetation disturbance areas (i.e., access and staging areas), all vegetation must be cleared to bare ground or stubble < one inch. • To prevent SMHM from moving through construction areas, temporary exclusion fencing shall be installed around the defined work area before construction activities start and immediately after vegetation removal. Prior to the start of daily construction activities during initial ground disturbance, the biologist shall inspect the fencing to ensure there are no holes or other openings and that no mice are trapped within. • If a SMHM is discovered in the construction area, work activities shall cease in the immediate vicinity until the individual has left the work area.	SLT	Inspection prior to issuance of a grading permit; monitoring during habitat-restoration construction period	Department of Resource Management

BIO-3: Short-term construction impacts to western pond turtles at Goat	SLT	Prior	to	Department of Resource Management
Island Marsh shall be minimized by (a) conducting pre-construction		construction		
surveys for western pond turtles in areas designated for fill, dredging, or				
excavation; (b) providing an on-site wildlife biologist supervisor working				
with construction equipment operators to detect western pond turtles				
and prevent direct impacts; (c) hazing (flushing) or trapping and removal				
of western pond turtles from excavation/dredge and grading areas prior				
to earthmoving, with permission from CDFW; and (d) constructing all				
breaches outside of the breeding season (April - July). The biologist shall				
provide a pre-construction survey report to CDFW and County upon				
request and shall maintain records of all western pond turtle detections,				
hazing and removal activities. The biologist shall provide a pre-				
construction survey report to CDFW and County upon request and shall				
maintain records of all western pond turtle detections, hazing and				
removal activities.				

BIO-4: A peninsula of existing marsh shall be retained during the expansion of the existing Goat Island Marsh pond shown on Figure IS-8 in the southern portion of Goat Island Marsh just west of the headquarters. This peninsula will be located just north of the existing pond shall be of sufficient width and length to screen a substantial (>40%) portion of the expanded pond from marsh trails. The exact location and shape shall be determined after surveying topography and finalizing the wetland design for the project. Additionally, a pond of equivalent size (approximately ½-acre) to the Goat Island Marsh pond shall be constructed in the northwest portion of the restoration that is currently infested with invasive Phragmites, as shown on Figure IS-8 just west of Suisun Hill Hollow. The exact size, shape, and location of this pond shall be determined by an expert in wetland design. These actions would provide a net benefit from the creation of additional habitat for waterfowl and wading birds. Prior to the issuance of a grading permit, submit a site plan, identifying specific location, size and dimension of the peninsula to be retained and the pond.	SLT	Existing marsh peninsula to be preserved shall be on final construction maps submitted to the County	Department of Resource Management
BIO-5: During the Goat Island Marsh construction period, provide brush and large woody debris cover structures at intervals along Goat Island Marsh edges within the upper marsh and upland transition zone to provide alternate cover for coyotes with access to brackish marsh. Monitor coyote activity and coyote sign around the marsh prior to and immediately following completion of Goat Island Marsh construction activities.	SLT	During the Goat Island Marsh construction period	Department of Resource Management
BIO-6: Cattle water supplies from groundwater associated with the spring in Suisun Hill Hollow shall be provided such that the spring-head vegetation is not adversely affected. This shall be done in one of the following approaches: 1. If feasible, install a well for cattle watering trough above the existing spring-head slope marsh. The well would supply a trough to be located in an upland slope outside of the spring-head area. If trough location slopes are over 5%, the area immediately around the trough should be armored	SLT	Cattle-water supply approach shall be identified prior to issuance of grading permit	Department of Resource Management Page 8

to minimize soil trampling and erosion. The well shall provide water to the off-site trough either via gravity or via a solar-powered pump. The spring-head slope marsh shall be protected from cattle activity by cattle exclusion fencing. Well drilling or excavation activities shall include temporary slope stabilization measures (set-backs, geotextile fence) to ensure that slip-outs of excavated soil or slope failure do not fill slope marsh. Well pumping rates shall be adjusted to minimize rare dewatering and desiccation events (threshold for perennial marsh dieback) of the springhead marsh below during drought years.			
2. If the off-wetland well approach is determined not to be feasible by SLT and/or the rancher leasing the property, install an in-spring well or spring box at the spring diverting some of the spring flow via a pipe to a separate trough outside of the spring marsh area. The spring-head slope marsh shall be protected from cattle activity by cattle exclusion fencing. The area immediately around the trough should be armored to minimize soil trampling and erosion. Diversion rates shall be adjusted to prevent dewatering and desiccation events (threshold for perennial marsh dieback) of the springhead marsh during drought years.			
BIO-7: During the wet season prior to construction on the Suisun Hill Hollow Restoration Project, delineate and flag (or otherwise mark for practical visibility to construction crews) all vernal pool depressions and swales with indicator vegetation, saturated soils, standing water, or surface sheetflow connected to vernal pools. Construction vehicle and equipment access shall be aligned to avoid vernal pool drainages, and fill placement in vernal pools, swales, and seasonally saturated flats supporting native seasonal wetland (alkali grassland/vernal pool) vegetation shall be prohibited. A qualified field botanist shall supervise vernal pool habitat and hydrology delineation (not federal Section 404 Clean Water Act wetland jurisdictional delineation) for impact avoidance.	SLT s	During the wet season prior to construction on the Suisun Hill Hollow Restoration Project,	Department of Resource Management
BIO-8: To conserve potential effective refugia for undetected larval or resting-stage populations of uncommon, rare, or endemic invertebrates			

of Suisun Hill Hollow in the absence of comprehensive multi-year surveys (which may be infeasible or impractical due to constraints in available invertebrate taxonomic expertise and survey time available), approximately 20 patches of designated grading refuges, each 3 meters in diameter, shall be distributed over the lower Suisun Hill Hollow flats, using either stratified random or selective dispersion patterns to minimize sampling error or bias that may under-represent topographic or hydrologic environmental variability.	SLT	Grading refuges shall be shown on grading plan for Suisun Hill Hollow prior to approval of grading permit for that project.	Department of Resource Management
BIO-9: Prior to initiation of construction, a qualified wildlife biologist shall inspect the proposed work areas for any habitat that could potentially support SMHM, Suisun shrew and CTS. Potential SMHM/shrew habitat shall be flagged so that it can be avoided during construction. Avoidance measures identified for SMHM and Suisun shrew in BIO-2 would be implemented as necessary.	SLT	Prior to initiation of construction	Department of Resource Management
BIO-10: Excavation of the cross-levee and L-shaped berm shall be initiated from upland areas, and avoid areas of mixed halophytes that could potentially support SMHM and Suisun shrew. In addition, actions to address the common weed (e.g., phragmites, lepidium) infestations, channel /pond construction and other work in the wetlands will be conducted prior to breaching the exterior levee.	SLT	During construction of Goat Island Marsh	Department of Resource Management
BIO-11: A qualified biologist or botanist shall develop an invasive species management plan to prevent the introduction or facilitation of invasive species establishment. This plan must ensure that invasive plant species and populations are kept below the preconstruction abundance and distribution levels.	SLT	Prior to initiation of construction	Department of Resource Management

Mitigation Measures	Responsible Entity	Timing/ Milestone	Monitoring and Enforcement Responsibility
2.5: CULTURAL RESOURCES			
Mitigation Measures 2.5:	SLT	During construction	Department of Resource Management
CR-1: For each component of the project that would involve earth disturbance to previously undisturbed areas, the project proponent shall conduct a pre-excavation archaeological testing program as described in this paragraph, and shall provide access to the project site to a Yocha Dehe Tribal Monitor during excavation activities as described in the following paragraph. All pre-excavation testing shall be performed by a qualified archaeological consultant, and shall meet the Secretary of the Interior Standards. The proponent shall submit a copy of the pre-excavation report to the County and Yocha Dehe Tribal monitor			
For all components of the project that have not been the subject of a pre- excavation testing program, a Yocha Dehe Tribal Monitor shall be provided access to the project site during excavation activity. If any subsurface resources are uncovered, work in the immediate vicinity shall be stopped and the County's Resource Management Department notified.			
In the case of both pre-excavation archaeological studies and on-site monitoring during construction, the project proponent shall seek to avoid damaging effects on the resource. Preservation in place to maintain the relationship between the artifact(s) and the archaeological context is the preferred manner of mitigating impacts on an archaeological site, if feasible. However, if in-place mitigation or avoidance of the resource is determined by the County to be infeasible, a data recovery plan, which makes provisions for adequate recovery of culturally or historically consequential information about the site, shall be prepared and adopted prior to any additional excavation being undertaken. Such studies shall be submitted to the California Historical Records Information System			
(CHRIS). If Native American artifacts are indicated, the studies shall also			Page 11

CR-2: If subsurface paleontological resources are encountered during project excavation, excavation shall halt in the vicinity of the resources and the County Department of Resource Management contacted. Workers shall avoid altering the artifacts in their context. A paleontologist shall be contacted to evaluate the resource and its stratigraphic context if deemed nacessary by the county. If potentially significant paleontological resources are found, "standard" samples shall be collected and processed by a qualified paleontologist to recover micro vertebrate fossils. If significant fossils are found and collected, they shall be prepared to a reasonable point of identification. Any significant fossils collected, along with an itemized inventory of these specimens, shall be deposited in a museum repository for permanent curation and storage. A report documenting the results of the monitoring and salvage activities, and the significance of the fossils, if any, shall be prepared. The report and inventory, when submitted to the lead agency, shall signify the completion of the program to mitigate impacts on paleontological resources. Title to all abandoned archaeological sites and historic or cultural resources on submerged lands of California is vested in the State and under the jurisdiction of the CSLC/CSLC (Public Resources Code section 6316).section6316). Therefore, the Project Manager shall inform the County promptly should any cultural resources does escion 6316).section6316). Therefore, the Project Manager shall inform the County promptly should any cultural resources does escion 6316).section6316). Therefore, the Project Manager shall inform the County promptly should any cultural resources of section 6316).section6316). Therefore, the Project Manager shall inform the County promptly should any cultural resources be discovered on State lands, and the County shall inform the State Lands Commission.				
project excavation, excavation shall halt in the vicinity of the resources and the County Department of Resource Management contacted. Workers shall avoid altering the artifacts in their context. A paleontologist shall be contacted to evaluate the resource and its stratigraphic context if deemed necessary by the county. If potentially significant paleontological resources are found, "standard" samples shall be collected and processed by a qualified paleontologist to recover micro vertebrate fossils. If significant fossils are found and collected, they shall be prepared to a reasonable point of identification. Any significant fossils collected, along with an itemized inventory of these specimens, shall be deposited in a museum repository for permanent curation and storage. A report documenting the results of the monitoring and salvage activities, and the significance of the fossils, if any, shall be prepared. The report and inventory, when submitted to the lead agency, shall signify the completion of the program to mitigate impacts on paleontological resources. Title to all abandoned archaeological sites and historic or cultural resources on submerged lands of California is vested in the State and under the jurisdiction of the CSLCZCSLC (Public Resources Code section 6316), section6316). Therefore, the Project Manager shall inform the County promptly should any cultural resources be discovered on State lands, and the County shall inform the State Lands Commission. 2.6: GEOLOGY & SOILS: Mittigation Measures 2.6: None 2.7: GREENHOUSE GAS EMISSIONS:	be submitted to the Native American Heritage Commission.			
and the County Department of Resource Management contacted. Workers shall avoid altering the artifacts in their context. A paleontologist shall be contacted to evaluate the resource and its stratigraphic context if deemed necessary by the county. If potentially significant paleontological resources are found, "standard" samples shall be collected and processed by a qualified paleontologist to recover micro vertebrate fossils. If significant fossils are found and collected, they shall be prepared to a reasonable point of identification. Any significant fossils collected, along with an itemized inventory of these specimens, shall be deposited in a museum repository for permanent curation and storage. A report documenting the results of the monitoring and salvage activities, and the significance of the fossils, if any, shall be prepared. The report and inventory, when submitted to the lead agency, shall signify the completion of the program to mitigate impacts on paleontological resources. Title to all abandoned archaeological sites and historic or cultural resources on submerged lands of California is vested in the State and under the jurisdiction of the CSLCZCSLC (Public Resources Code section 6316).section6316). Therefore, the Project Manager shall inform the County promptly should any cultural resources be discovered on State lands, and the County shall inform the State Lands Commission. 2.6: GEOLOGY & SOILS: Mitigation Measures 2.6: None 2.7: GREENHOUSE GAS EMISSIONS:	CR-2: If subsurface paleontological resources are encountered during	SLT	During	Department of Resource Management
Workers shall avoid altering the artifacts in their context. A paleontologist shall be contacted to evaluate the resource and its stratigraphic context if deemed necessary by the county. If potentially significant paleontological resources are found, "standard" samples shall be collected and processed by a qualified paleontologist to recover micro vertebrate fossils. If significant fossils are found and collected, they shall be prepared to a reasonable point of identification. Any significant fossils collected, along with an itemized inventory of these specimens, shall be deposited in a museum repository for permanent curation and storage. A report documenting the results of the monitoring and salvage activities, and the significance of the fossils, if any, shall be prepared. The report and inventory, when submitted to the lead agency, shall signify the completion of the program to mitigate impacts on paleontological resources. Title to all abandoned archaeological sites and historic or cultural resources on submerged lands of California is vested in the State and under the jurisdiction of the CSLCZCSLC (Public Resources Code section 6316).section6316). Therefore, the Project Manager shall inform the County promptly should any cultural resources be discovered on State lands, and the County shall inform the State Lands Commission. 2.6: GEOLOGY & SOILS: Mitigation Measures 2.6: None 2.7: GREENHOUSE GAS EMISSIONS:	project excavation, excavation shall halt in the vicinity of the resources		construction	
paleontologist shall be contacted to evaluate the resource and its stratigraphic context if deemed necessary by the county. If potentially significant paleontological resources are found, "standard" samples shall be collected and processed by a qualified paleontologist to recover micro vertebrate fossils. If significant fossils are found and collected, they shall be prepared to a reasonable point of identification. Any significant fossils collected, along with an itemized inventory of these specimens, shall be deposited in a museum repository for permanent curation and storage. A report documenting the results of the monitoring and salvage activities, and the significance of the fossils, if any, shall be prepared. The report and inventory, when submitted to the lead agency, shall signify the completion of the program to mitigate impacts on paleontological resources. Title to all abandoned archaeological sites and historic or cultural resources on submerged lands of California is vested in the State and under the jurisdiction of the CSLCZCSLC (Public Resources Code section 6316). Therefore, the Project Manager shall inform the County promptly should any cultural resources be discovered on State lands, and the County shall inform the State Lands Commission. 2.6: GEOLOGY & SOILS: Mitigation Measures 2.6: None 2.7: GREENHOUSE GAS EMISSIONS:	and the County Department of Resource Management contacted.			
stratigraphic context if deemed necessary by the county. If potentially significant paleontological resources are found, "standard" samples shall be collected and processed by a qualified paleontologist to recover micro vertebrate fossils. If significant fossils are found and collected, they shall be prepared to a reasonable point of identification. Any significant fossils collected, along with an itemized inventory of these specimens, shall be deposited in a museum repository for permanent curation and storage. A report documenting the results of the monitoring and salvage activities, and the significance of the fossils, if any, shall be prepared. The report and inventory, when submitted to the lead agency, shall signify the completion of the program to mitigate impacts on paleontological resources. Title to all abandoned archaeological sites and historic or cultural resources on submerged lands of California is vested in the State and under the jurisdiction of the CSLCZSLC (Public Resources Code section 6316).section6316). Therefore, the Project Manager shall inform the County promptly should any cultural resources be discovered on State lands, and the County shall inform the State Lands Commission. 2.6: GEOLOGY & SOILS: Mitigation Measures 2.6: None 2.7: GREENHOUSE GAS EMISSIONS:	Workers shall avoid altering the artifacts in their context. A			
significant paleontological resources are found, "standard" samples shall be collected and processed by a qualified paleontologist to recover micro vertebrate fossils. If significant fossils are found and collected, they shall be prepared to a reasonable point of identification. Any significant fossils collected, along with an itemized inventory of these specimens, shall be deposited in a museum repository for permanent curation and storage. A report documenting the results of the monitoring and salvage activities, and the significance of the fossils, if any, shall be prepared. The report and inventory, when submitted to the lead agency, shall signify the completion of the program to mitigate impacts on paleontological resources. Title to all abandoned archaeological sites and historic or cultural resources on submerged lands of California is vested in the State and under the jurisdiction of the CSLCZCSLC (Public Resources Code section 6316). Section6316). Therefore, the Project Manager shall inform the County promptly should any cultural resources be discovered on State lands, and the County shall inform the State Lands Commission. 2.6: GEOLOGY & SOILS: Mitigation Measures 2.6: None 2.7: GREENHOUSE GAS EMISSIONS:	paleontologist shall be contacted to evaluate the resource and its			
be collected and processed by a qualified paleontologist to recover micro vertebrate fossils. If significant fossils are found and collected, they shall be prepared to a reasonable point of identification. Any significant fossils collected, along with an itemized inventory of these specimens, shall be deposited in a museum repository for permanent curation and storage. A report documenting the results of the monitoring and salvage activities, and the significance of the fossils, if any, shall be prepared. The report and inventory, when submitted to the lead agency, shall signify the completion of the program to mitigate impacts on paleontological resources. Title to all abandoned archaeological sites and historic or cultural resources on submerged lands of California is vested in the State and under the jurisdiction of the CSLCZCSLC (Public Resources Code section 6316).section6316). Therefore, the Project Manager shall inform the County promptly should any cultural resources be discovered on State lands, and the County shall inform the State Lands Commission. 2.6: GEOLOGY & SOILS: Mitigation Measures 2.6: None 2.7: GREENHOUSE GAS EMISSIONS:	stratigraphic context if deemed necessary by the county. If potentially			
vertebrate fossils. If significant fossils are found and collected, they shall be prepared to a reasonable point of identification. Any significant fossils collected, along with an itemized inventory of these specimens, shall be deposited in a museum repository for permanent curation and storage. A report documenting the results of the monitoring and salvage activities, and the significance of the fossils, if any, shall be prepared. The report and inventory, when submitted to the lead agency, shall signify the completion of the program to mitigate impacts on paleontological resources. Title to all abandoned archaeological sites and historic or cultural resources on submerged lands of California is vested in the State and under the jurisdiction of the CSLCZCSLC (Public Resources Code section 6316). Section6316). Therefore, the Project Manager shall inform the County promptly should any cultural resources be discovered on State lands, and the County shall inform the State Lands Commission. 2.6: GEOLOGY & SOILS: Mitigation Measures 2.6: None 2.7: GREENHOUSE GAS EMISSIONS:	significant paleontological resources are found, "standard" samples shall			!
be prepared to a reasonable point of identification. Any significant fossils collected, along with an itemized inventory of these specimens, shall be deposited in a museum repository for permanent curation and storage. A report documenting the results of the monitoring and salvage activities, and the significance of the fossils, if any, shall be prepared. The report and inventory, when submitted to the lead agency, shall signify the completion of the program to mitigate impacts on paleontological resources. Title to all abandoned archaeological sites and historic or cultural resources on submerged lands of California is vested in the State and under the jurisdiction of the CSLCZCSLC (Public Resources Code section 6316). Section6316). Therefore, the Project Manager shall inform the County promptly should any cultural resources be discovered on State lands, and the County shall inform the State Lands Commission. 2.6: GEOLOGY & SOILS: Mitigation Measures 2.6: None 2.7: GREENHOUSE GAS EMISSIONS:				
collected, along with an itemized inventory of these specimens, shall be deposited in a museum repository for permanent curation and storage. A report documenting the results of the monitoring and salvage activities, and the significance of the fossils, if any, shall be prepared. The report and inventory, when submitted to the lead agency, shall signify the completion of the program to mitigate impacts on paleontological resources. Title to all abandoned archaeological sites and historic or cultural resources on submerged lands of California is vested in the State and under the jurisdiction of the CSLCZCSLC (Public Resources Code section 6316). Section6316). Therefore, the Project Manager shall inform the County promptly should any cultural resources be discovered on State lands, and the County shall inform the State Lands Commission. 2.6: GEOLOGY & SOILS: Mitigation Measures 2.6: None 2.7: GREENHOUSE GAS EMISSIONS:	, ,			
deposited in a museum repository for permanent curation and storage. A report documenting the results of the monitoring and salvage activities, and the significance of the fossils, if any, shall be prepared. The report and inventory, when submitted to the lead agency, shall signify the completion of the program to mitigate impacts on paleontological resources. Title to all abandoned archaeological sites and historic or cultural resources on submerged lands of California is vested in the State and under the jurisdiction of the CSLCZCSLC (Public Resources Code section 6316). Fherefore, the Project Manager shall inform the County promptly should any cultural resources be discovered on State lands, and the County shall inform the State Lands Commission. 2.6: GEOLOGY & SOILS: Mitigation Measures 2.6: None 2.7: GREENHOUSE GAS EMISSIONS:	1			
report documenting the results of the monitoring and salvage activities, and the significance of the fossils, if any, shall be prepared. The report and inventory, when submitted to the lead agency, shall signify the completion of the program to mitigate impacts on paleontological resources. Title to all abandoned archaeological sites and historic or cultural resources on submerged lands of California is vested in the State and under the jurisdiction of the CSLCZCSLC (Public Resources Code section 6316).section6316). Therefore, the Project Manager shall inform the County promptly should any cultural resources be discovered on State lands, and the County shall inform the State Lands Commission. 2.6: GEOLOGY & SOILS: Mitigation Measures 2.6: None 2.7: GREENHOUSE GAS EMISSIONS:				
and the significance of the fossils, if any, shall be prepared. The report and inventory, when submitted to the lead agency, shall signify the completion of the program to mitigate impacts on paleontological resources. Title to all abandoned archaeological sites and historic or cultural resources on submerged lands of California is vested in the State and under the jurisdiction of the CSLCZCSLC (Public Resources Code section 6316).section6316). Therefore, the Project Manager shall inform the County promptly should any cultural resources be discovered on State lands, and the County shall inform the State Lands Commission. 2.6: GEOLOGY & SOILS: Mitigation Measures 2.6: None 2.7: GREENHOUSE GAS EMISSIONS:	1			
and inventory, when submitted to the lead agency, shall signify the completion of the program to mitigate impacts on paleontological resources. Title to all abandoned archaeological sites and historic or cultural resources on submerged lands of California is vested in the State and under the jurisdiction of the CSLCZCSLC (Public Resources Code section 6316).section6316). Therefore, the Project Manager shall inform the County promptly should any cultural resources be discovered on State lands, and the County shall inform the State Lands Commission. 2.6: GEOLOGY & SOILS: Mitigation Measures 2.6: None 2.7: GREENHOUSE GAS EMISSIONS:				
completion of the program to mitigate impacts on paleontological resources. Title to all abandoned archaeological sites and historic or cultural resources on submerged lands of California is vested in the State and under the jurisdiction of the CSLCZCSLC (Public Resources Code section 6316).section6316). Therefore, the Project Manager shall inform the County promptly should any cultural resources be discovered on State lands, and the County shall inform the State Lands Commission. 2.6: GEOLOGY & SOILS: Mitigation Measures 2.6: None 2.7: GREENHOUSE GAS EMISSIONS:				
resources. Title to all abandoned archaeological sites and historic or cultural resources on submerged lands of California is vested in the State and under the jurisdiction of the CSLCZCSLC (Public Resources Code section 6316). Section6316). Therefore, the Project Manager shall inform the County promptly should any cultural resources be discovered on State lands, and the County shall inform the State Lands Commission. 2.6: GEOLOGY & SOILS: Mitigation Measures 2.6: None 2.7: GREENHOUSE GAS EMISSIONS:				
Title to all abandoned archaeological sites and historic or cultural resources on submerged lands of California is vested in the State and under the jurisdiction of the CSLCZCSLC (Public Resources Code section 6316).section6316). Therefore, the Project Manager shall inform the County promptly should any cultural resources be discovered on State lands, and the County shall inform the State Lands Commission. 2.6: GEOLOGY & SOILS: Mitigation Measures 2.6: None 2.7: GREENHOUSE GAS EMISSIONS:				
resources on submerged lands of California is vested in the State and under the jurisdiction of the CSLCZCSLC (Public Resources Code section 6316).section6316). Therefore, the Project Manager shall inform the County promptly should any cultural resources be discovered on State lands, and the County shall inform the State Lands Commission. 2.6: GEOLOGY & SOILS: Mitigation Measures 2.6: None 2.7: GREENHOUSE GAS EMISSIONS:	resources.			
resources on submerged lands of California is vested in the State and under the jurisdiction of the CSLCZCSLC (Public Resources Code section 6316).section6316). Therefore, the Project Manager shall inform the County promptly should any cultural resources be discovered on State lands, and the County shall inform the State Lands Commission. 2.6: GEOLOGY & SOILS: Mitigation Measures 2.6: None 2.7: GREENHOUSE GAS EMISSIONS:	Title to all abandoned archaeological sites and historic or cultural			
under the jurisdiction of the CSLCZCSLC (Public Resources Code section 6316).section6316). Therefore, the Project Manager shall inform the County promptly should any cultural resources be discovered on State lands, and the County shall inform the State Lands Commission. 2.6: GEOLOGY & SOILS: Mitigation Measures 2.6: None 2.7: GREENHOUSE GAS EMISSIONS:	_			
6316).section6316). Therefore, the Project Manager shall inform the County promptly should any cultural resources be discovered on State lands, and the County shall inform the State Lands Commission. 2.6: GEOLOGY & SOILS: Mitigation Measures 2.6: None 2.7: GREENHOUSE GAS EMISSIONS:				
County promptly should any cultural resources be discovered on State lands, and the County shall inform the State Lands Commission. 2.6: GEOLOGY & SOILS: Mitigation Measures 2.6: None 2.7: GREENHOUSE GAS EMISSIONS:	,			
2.6: GEOLOGY & SOILS : Mitigation Measures 2.6: None 2.7: GREENHOUSE GAS EMISSIONS:	<u> </u>			
Mitigation Measures 2.6: None 2.7: GREENHOUSE GAS EMISSIONS:	lands, and the County shall inform the State Lands Commission.			
Mitigation Measures 2.6: None 2.7: GREENHOUSE GAS EMISSIONS:				
2.7: GREENHOUSE GAS EMISSIONS:	2.6: GEOLOGY & SOILS:			
	Mitigation Measures 2.6: None			
Mitigation Measures 2.7: None	2.7: GREENHOUSE GAS EMISSIONS:			
	Mitigation Measures 2.7: None			

Mitigation Measures	Responsible Entity	Timing/ Milestone	Monitoring and Enforcement Responsibility
2.8 HAZARDS AND HAZARDOUS MATERIALS			
Mitigation Measures 2.7:			
HAZ-1: For projects in potentially contaminated areas of the ranch headquarters, or projects requiring import or export of fill from the project site, prior to grading permit issuance, soil and groundwater samples shall be obtained by the project applicant or the applicant's consultant in the ranch headquarters area, and analyzed for volatile and extractable hydrocarbons, volatile and extractable organics, pesticides, herbicides, and CAM 17 metals. If soil samples indicate contamination, the contaminated areas shall be remediated in coordination with the Yolo County Environmental Health Services prior to issuance of a grading permit for the contaminated site.	SLT	Prior to issuance of grading permit	Department of Resource Management
If contaminated soil and/or groundwater are encountered or suspected contamination is encountered during project construction, work shall be stopped in the suspected area of contamination, and the type and extent of the contamination be identified by the project applicant or the applicant's consultant. If necessary, a remediation plan shall be implemented in conjunction with continued project construction. A contingency plan shall be developed and implemented to dispose of any contaminated soil or groundwater. In addition, if groundwater is encountered and any dewatering is to occur at this location, the RWQCB would need to be consulted for any special requirements such as containing the water until it can be sampled and analyzed to ensure that no contaminants are in the groundwater.			
HAZ-2: Prior to off-site disposal of excavated site soils or fill, site screening, field evaluation, and chemical testing where appropriate and in accordance with Regional Water Quality Control Board (RWQCB) guidelines and permit conditions shall be performed on representative samples of excavated material to determine suitability for re-use or	SLT	During construction	Department of Resource Management
disposal in appropriate landfill facilities. The project sponsor shall comply			Page 13

with all permit conditions regarding disposal or placement of soil and fill		
excavated from the project site, as well as any additional requirements		
that are imposed by the County's Resource Management Department.		

Mitigation Measures	Responsible Entity	Timing/ Milestone	Monitoring and Enforcement Responsibility
2.9: HYDROLOGY & WATER QUALITY:			
Mitigation Measures 2.9:			
HYDRO -1: Prior to issuance of a grading permit, a stormwater pollution prevention plan (SWPPP) shall be developed by a qualified civil engineer or a California Qualified SWPPP Developer or QSD and implemented prior to construction. The objectives of the SWPPP shall be to (1) identify pollutant sources associated with construction activity and project operations that may affect the quality of stormwater and (2) identify, construct, and implement stormwater pollution prevention measures to reduce pollutants in stormwater discharges during and after construction. The Solano Land Trust and/or their contractor(s) shall develop and implement a spill prevention and control plan as part of the SWPPP to minimize effects from spills of hazardous, toxic, or petroleum substances during construction of the project. Implementation of this measure would comply with state and federal water quality regulations. The SWPPP shall be kept on site during construction activity and during operation of the project and would be made available upon request to representatives of the RWQCB and the CSLC. The SWPPP would include but is not limited to: • A description of potential pollutants to stormwater from erosion, • Management of dredged sediments and hazardous materials present on site during construction (including vehicle and equipment fuels), • Details of how the sediment and erosion control practices comply with state and federal water quality regulations, and • A description of potential pollutants to stormwater resulting from operation of the project.	SLT	Prior to issuance of grading permit	Department of Resource Management
			Page 15

HYDRO 2: The applicant shall establish staging areas for equipment storage and maintenance, construction materials, fuels, lubricants, solvents, and other possible contaminants in coordination with resource agencies. Practices and procedures for construction activities along city and county streets shall be consistent with the policies of the affected local jurisdiction. Where possible, staging of equipment, fuels and other potentially hazardous materials shall be located at the ranch headquarters within existing parking areas. All other potential staging areas for equipment or construction materials shall have a stabilized entrance and exit and would be located at least 100 feet from bodies of water unless site-specific circumstances do not allow such a setback, in which case the maximum setback possible shall be used. If an off-road site is chosen, qualified biological and cultural resources personnel shall survey the selected site to verify that no sensitive resources would be disturbed by staging activities. If sensitive resources are found, an appropriate buffer zone shall be staked and flagged to avoid impacts. If impacts on sensitive resources cannot be avoided, the site shall not be used and staging will be located at the headquarters area within existing parking areas. Where possible, no equipment refueling or fuel storage shall take place within 100 feet of a body of water. Vehicle traffic shall be confined to existing roads and the proposed access route. Ingress and egress points shall be clearly identified in the field using orange construction fence. Work shall not be conducted outside the designated work area.	SLT	Prior construction	to	Department of Resource Management
Mitigation Measures 2.10: None				
2.11: MINERAL RESOURCES: Mitigation Measures 2.11: None				

Mitigation Measures	Responsible Entity	Timing/ Milestone	Monitoring and Enforcement Responsibility
2.12: NOISE Mitigation Measures 2.12:			
Noise 1: Outdoor construction activities using heavy equipment and pile driving shall be limited to daytime hours between 7 a.m. and 7 p.m.	SLT	On-going	Department of Resource Management
NOISE-2: Any noise-generating activities such as amplified music and use of public address systems shall cease by 10 pm.	SLT	On-going	Department of Resource Management
2.13 POPULATION AND HOUSING Mitigation Measures 2.13: None			
2.14 PUBLIC SERVICES Mitigation Measures 2.14: None			
2.15 RECREATION Mitigation Measures 2.15: None			
2.16 TRANSPORTATION AND TRAFFIC: Mitigation Measures 2.16: None			
2.17 UTILITIES AND SERVICE SYSTEMS: Mitigation Measures 2.17: None			



Nedzlene Ferrario, Senior Planner

Planning Services Division

Board Members Solano County Resource Management Department

Officers 675 Texas Street, Suite 5500

Fairfield, CA 94533 NNFerrario@SolanoCounty.com

Carole Paterson Vice President

Linda Seifert President

Steve Pressley RE: Rush Ranch ISMND - Response to Comments Treasurer

Ian Anderson Dear Nedzlene, Immediate Past President

Directors
Jim Campbell
David Eimerl

Mike Fortney Elizabeth Fry

Albert Lavezzo
Paul Lum

Gale D. Spears

Ron Lanza

Sue Frost Secretary

Below please find the comments made during the public comment period on the Initial Study and Mitigated Negative Declaration (ISMND) for the Rush Ranch Restoration, Facility Improvements, and Site Utilization Project.

We have received two letters, one from the California State Lands Commission (CSLC) and one from the Delta Stewardship Council. The table below shows each individual comment and our response to it, including the page where it was addressed in the revised document that was submitted to you yesterday. Please let me know if you have any questions!

Sincerely,

Steve G. Kohlmann, PhD, CWB

Stewardship Director

Solano Land Trust Direct: 707-709-9028 Office: 707-432-0150 Mobile: 510-566-1384

Steve@solanolandtrust.org



Agency	Comment	Response	Page
	CSLC Jurisdiction	Added California State Lands Commission on page 3	3, 37
California State lands Commission	CSLC staff has determined that the project appears to take place landward of the ordinary high water mark of Suisun Slough. [] if at any time the project extends waterward of the ordinary high water mark onto sovereign lands of Suisun slough a lease will be required from CSLC.	Insert on page 37 after "within the Primary management Zone": "The Goat Island restoration project is located landward of the ordinary high water mark of Suisun Slough. If any project activities extend waterward of the ordinary high water mark onto sovereign lands of Suisun slough a lease will be required from California State lands Commission."	
California St.	Water Quality The Goat Island Marsh Tidal Restoration project includes excavating two breaches in the levee to construct a tidal channel and remove a water control structure (see Figure IS-8). Although these actions may not extend into Suisun slough, there is a potential for localized increases in suspended sediment concentration to occur within the jurisdiction of the CSLC.	Added "and the CSLC" under Mitigation measure HYDRO-1	100

	Cultural Resources		78
	Title to all abandoned archaeological sites and historic or cultural resources on submerged lands of California is vested in the State and under the jurisdiction of the CSLC (Pub. Resources Code 6316). CSCL staff requests that the County consult with Assistant Chief Pan Griggs should any cultural resources be discovered on State lands.	Added P 78, Mitigation Measure CR-2: Title to all abandoned archaeological sites and historic or cultural resources on submerged lands of California is vested in the State and under the jurisdiction of the ZCSLC (Pub. Resources Code 6316). Therefore, the Project Manager shall inform the County promptly should any cultural resources be discovered on State lands.	
DSC	Best Available Science and Adaptive Management Delta Plan Policy G P1 (23 CCR Section 5002) states that covered actions must document the use of best available science. Best available science should be consistent with the criteria listed in the table in Appendix 1A of the Delta Plan regulations (http://deltacouncil.ca.gov/docs/appe ndix-1 a), including relevance, inclusiveness, objectivity, transparency and openness, timeliness and peer review. This policy also calls for ecosystem restoration projects to include adequate provisions for continued implementation of adaptive management , appropriate to the scope of the action. Habitat Restoration	We added a section on the Delta Plan and how the ISMND complies with provisions of the Delta Plan. Best available Science is addressed on page 119-120 "Policy G P1 (23 CCR Section 5002)- Best Available Science and Adaptive Management: This policy states that covered actions must document the use of best available science	119
	Delta Plan Policy ER P2 (23 CCR Section 5006) states that habitat restoration must occur at appropriate elevations,	Plan and how the ISMND complies with provisions of the Delta Plan. Added on page 120:	

using Appendix 4 of the Delta Plan as a guide, and be consistent with Appendix 3 of the Delta Plan regulations, which is an excerpt from the 2011 Draft **Ecosystem Restoration Program** Conservation Strategy. The ISMND describes multiple efforts to improve habitat conditions on Rush Ranch, including restoration of tidal flows to Goat Island; creation and enhancement of wetland complexes along Suisun Hill Hollow and Spring Branch Creek; and re-establishing habitat connectivity and more natural flow patterns along Suisun Hill Hollow and Spring Branch Creek through removal of impoundment berms. The project appears to be consistent with Appendix 3, which outlines a vision to protect and restore functional habitat types in the Delta.

"Policy ER P2 (23 CCR Section 5006) - Habitat Restoration: This policy states that habitat restoration must occur at appropriate elevations, must use Appendix 4 of the Delta Plan as a guide, and be consistent with Appendix 3 of the Delta Plan regulations, which is an excerpt from the 2011 Draft Ecosystem Restoration Program Conservation Strategy....."

Invasive Species

Nonnative species are a major obstacle to successful restoration because they affect the survival, health, and distribution of native wildlife and plant species. Although there is little chance of eradicating most established nonnative species, management can be designed to reduce their abundance. Delta Plan Policy ER P5 (23 CCR Section 5009) states, 'The potential for new introductions of or improved habitat conditions for nonnative invasive species, striped bass, or bass must be fully considered and avoided or mitigated in a way that appropriately protects the ecosystem. According to the ISMND, Goat Island is already infested with invasive common reed (Phragmites australis), and the

Added under **Mitigation measure Bio 10**:

"channel /pond construction and other work in the wetlands will be conducted prior to breaching the exterior levee."

Also added **Mitigation Measure Bio-11**

"A qualified biologist or botanist shall develop an invasive species management plan to prevent the introduction or facilitation of invasive species establishment. This plan must ensure that invasive plant species and populations are kept below the preconstruction abundance and distribution levels. The plan should be based on best available

71

area along the lower Spring Branch Creek has patches of nonnative perennial pepperweed (Lepidium latifolium). We recommend that actions to address the common reed invasion on Goat Island occur prior to breaching the exterior levee, because once full tidal action is restored to Goat Island, it will be extremely challenging to later control the patches of common reed. To the maximum extent practicable, the restoration activities at Rush Ranch should avoid or minimize effects that would lead to improved conditions for nonnative invasive species populations on site before relying upon mitigation measures. In the event mitigation is necessary, we recommend following the mitigation measures provided in the Delta Plan Program EIR (see below for more details).

science and be developed in consultation with CDFW and local experts (e.g., UC Davis, California Invasive Plan Council). This mitigation requirement also calls for the plan to include:

- Nonnative species eradication methods (if eradication is feasible)
- Nonnative species management methods
- Early detection methods
- Notification requirements
- Best management practices for preconstruction, construction and postconstruction periods
- Monitoring, remedial actions and reporting requirements
- Provisions for updating the target species list over the lifetime of the project and new species become potential threats to the integrity of the local ecosystems."

Respect Local Land Uses

Delta Plan Policy DP P2 (23 CCR Section 5011) calls for habitat restoration projects to avoid or reduce conflicts with existing land uses and to consider comments from local agencies and the Delta Protection Commission. The ISMND addresses several issues regarding protecting existing land uses, including the assessment of the regional impacts on salinity in the Suisun Marsh from re-establishment of tidal flows to Goat Island, constructing livestock watering infrastructure to help maintain the use of Rush Ranch as

Added:

Plan Policy DP P2 (23 CCR Section 5011) - Respect Local Land Uses: This policy Plan Policy DP P2 (23 CCR Section 5011) calls for habitat restoration projects to avoid or reduce conflicts with existing land uses and to consider comments from local agencies and the Delta Protection Commission. Relevant issues regarding protecting existing land uses include the assessment of the regional impacts on salinity in the Suisun Marsh from re-establishment of tidal flows, constructing livestock

grazing pasture, and maintaining public access to the Goat Island marsh. Analyses from the ISMND may be used to demonstrate consistency of the project with DP P2.

watering infrastructure, and maintaining public access. **Project Compliance**: This policy is addressed through the projects' goal to protect existing land uses, including the assessment of the regional impacts on salinity in the Suisun Marsh from reestablishment of tidal flows to Goat Island, constructing livestock watering infrastructure to help maintain the use of Rush Ranch as grazing pasture, and maintaining public access to the Goat Island marsh.

Mitigation Measures

Delta Plan Policy G P1 (23 CCR Section 5002) requires that actions not exempt from CEQA and subject to Delta Plan regulations must include applicable feasible mitigation measures consistent with or more effective than those identified in the Delta Plan EIR (These mitigation measures can be found in the Delta Plan Mitigation and Monitoring Reporting Program (MMRP) document available at http://de ltacouncil.ca.gov/sites/default/fil es/documents/files/Agenda%201tem%206a attach%20 2.pdD.

One mitigation measure we recommend you include in the ISMND's MMRP is the Delta Plan Program EIR's Biological Resources Mitigation Measure 4-1, which calls for an invasive species management plan to be developed and implemented for any projects that could lead to introduction or facilitation of invasive

Added:

Policy G P1 (23 CCR Section 5002)

- Mitigation Measures: This policy Delta Plan Policy G P1 (23 CCR Section 5002) requires that actions not exempt from CEQA and subject to Delta Plan regulations must include applicable feasible mitigation measures consistent with or more effective than those identified in the Delta Plan EIR.

Project Compliance: This Initial Study included mitigation measures that have been reviewed for consistency with those in the Suisun Marsh Plan EIR, which are consistent with, and enhance, mitigation measures in the Delta Plan EIR. The project would be designed and developed consistent with the requirements of these mitigation measures. In summary, the impacts associated with the proposed Project would

species establishment. The plan must ensure that invasive plant species and populations are kept below preconstruction abundance and distribution levels and be based on best available science and developed in consultation with Department of Fish and Wildlife and local experts (e.g., UC Davis, California Invasive Plant Council). This mitigation requirement also calls for the plan to include the following elements:

be less than significant with mitigation incorporated. (Mitigation measures are identified for specific resource topics elsewhere in this document)

- Nonnative species eradication methods (if eradication is feasible)
- Nonnative species management methods
- Early detection methods
- Notification requirements
- Best management practices for preconstruction, construction, and post construction periods
- Monitoring, remedial actions and reporting requirements
- Provisions for updating the target species list over the lifetime of the project as new invasive species become potential threats to the integrity of the local ecosystems

Delta Plan Recreation Mitigation Measure 18-2

which states the following:

- If substantial temporary or permanent impairment, degradation, or elimination of recreational facilities causes users to be directed towards other existing facilities, lead agencies shall coordinate with impacted public and private recreation providers to direct displaced users to under-utilized recreational facilities
- Lead agencies shall provide

Added:

Recommendation DP R11 –
Recreation Opportunities: This
Recommendation calls for
providing new and protecting
existing recreational opportunities
in the Delta and Suisun Marsh.
Project Compliance: Although the
project would result in permanent
loss of a portion of the Marsh Trail
that goes along the perimeter of
Goat Island, the project's current
design includes constructing a

additional operations and maintenance of existing facilities in order to prevent deterioration of these facilities

- If possible, lead agencies shall provide temporary replacement facilities
- If the increase in use is temporary, once use is decreased back to existing conditions, degraded facilities shall be rehabilitated or restored.
- Where impacts to existing facilities are unavoidable, compensate for impacts through mitigation, restoration, or preservation off-site or creation of additional permanent new replacement facilities.

boardwalk and viewing platform into the restored tidal marsh habitat as well as installation of new interpretive signs. Thus, the project will would maintain and improve public access to restoration areas and other natural lands within Rush Ranch. The proposed re-routing of trails and recreational facilities (interpretive sites, boardwalks etc.)) are developed in direct compensation for impacts to existing facilities and are compliant with the Delta Plan Mitigation Measure 18-2.

Prioritize and Implement Projects that Restore Delta Habitat

Delta Plan Recommendation FR R2 calls for habitat-restoration projects to be prioritized and implemented in the six areas designated by the Delta Plan as priority habitat restoration areas (PHRAs). One of these areas is the Suisun Marsh, where Rush Ranch is located, and a region where ER R2 calls for significant restoration of brackish marsh to support native species. We believe that Solano Land Trust's effort to restore tidal marsh to Goat Island helps support implementation of ER R2, and will help to benefit multiple native species, including salmonids and smelt.

Addressed under revised text:

Policy ER P2 (23 CCR Section

5006) - Habitat Restoration: This policy states that habitat restoration must occur at appropriate elevations, must use Appendix 4 of the Delta Plan as a guide, and be consistent with Appendix 3 of the Delta Plan regulations, which is an excerpt from the 2011 Draft Ecosystem **Restoration Program** Conservation Strategy..... Project Compliance: The proposed restoration of tidal flows (Goat Island levee breach; creation and enhancement of wetland complexes along Suisun Hill Hollow and Spring Branch Creek; and re-establishing habitat connectivity and more natural flow patterns along Suisun Hill Hollow and Spring Branch Creek) are consistent with goals of

Appendix 3 of the Delta Plan by restoring properly functioning tidal marsh habitats, including subtidal channels that link to lower-order intertidal channels which dissect the marsh plain. Delta Plan Recommendation ER R2 calls for habitat-restoration projects to be prioritized and implemented in the six areas designated by the Delta Plan as priority habitat restoration areas (PHRAs). One of these areas is the Suisun Marsh, where Rush Ranch is located, and a region where ER R2 calls for significant restoration of brackish marsh to support native species. The proposed effort to restore tidal marsh to Goat Island helps support implementation of ER R2, and would help to benefit multiple native species, including salmonids and smelt. Addressed in revised text under P12 Recommendation DP R11 -1-122 Recreation Opportunities:

Provide New and Protect Existing Recreation Opportunities

The Council recommends protecting and improving existing recreation opportunities while seeking ways of providing new and better coordinated opportunities. Delta Plan Recommendation DP R11 calls for providing new and protecting existing recreational opportunities in the Delta and Suisun Marsh. Although the project will result in permanent loss of a portion of the Marsh Trail that goes along the perimeter of Goat Island, the ISMND states that the project's current design includes constructing a boardwalk and viewing platform into the restored tidal marsh habitat as well

as installation of new interpretive signs. We appreciate Solano Land		
Trust's effort to maintain and improve		
public access to restoration areas and		
other natural lands within its Rush		
Ranch property. Comments on the ISMND	We did not find any	
Comments on the Island	inconsistencies with the Delta	
The ISMND should discuss any	Plan.	
inconsistencies between the proposed		
plan and the Delta Plan, as required by	The Delta Plan's relevance is	
15125(d) of the CEQA Guidelines.	described on page 106: Section	
Please note that the CEQA guidelines'	15125(d) of the CEQA Guidelines	106
Appendix G states that a project that is	requires that the proposed	
inconsistent with any applicable land	project must be consistent with	
use plan, policy, or regulations may result in a finding of significant impact	the Delta Plan and its regulatory policies. The Delta Plan is a	
on biological resources. The ISMND	comprehensive, long-term	
currently contains an assessment of	management plan for the Delta.	
alignment between the San Francisco	Required by the 2009 Delta	
Bay Plan and the Suisun Marsh Local	Reform Act, it creates new rules	
Protection Plan with the proposed	and recommendations to further	
project. The draft ISMND though	the state's coequal goals for the	
currently does not mention the Delta	Delta: Improve statewide water	
Plan and the need for the project to be	supply reliability, and protect and	
consistent with its regulatory policies;	restore a vibrant and healthy	
we suggest this issue be addressed in the revised ISMND. In addition, as	Delta ecosystem, all in a manner that preserves, protects and	
discussed above, we recommend that	enhances the unique agricultural,	
Solano County incorporate relevant	cultural, and recreational	
mitigation measures from the Delta	characteristics of the Delta. Rush	
Plan's MMRP into the final ISMND .	Ranch is located within Suisun	
	Marsh under the jurisdiction of	
	the Delta Plan. The project site is	
	also identified as a habitat	
	restoration priority in the Delta	
	Plan.	
	Delta Plan Compliance is also	119-
	identified on pages 119-123.	123
		-

CALIFORNIA STATE LANDS COMMISSION

100 Howe Avenue, Suite 100-South Sacramento, CA 95825-8202



Established in 1938

JENNIFER LUCCHESI, Executive Officer (916) 574-1800 Fax (916) 574-1810 California Relay Service TDD Phone 1-800-735-2929 from Voice Phone 1-800-735-2922

> Contact Phone: (916) 574-1890 Contact FAX: (916) 574-1885

September 29, 2015

File Ref: SCH #2015082073

Ms. Nedziene Ferrario Solano County Department of Resource Management 675 Texas Street, Ste. 5500 Fairfield, CA 94533

Subject: Mitigated Negative Declaration (MND) for Rush Ranch Habitat

Restoration, Facility Improvements, and Site Utilization Project, Solano

County

Dear Ms. Ferrario:

The California State Lands Commission (CSLC) staff has reviewed the subject MND for the Rush Ranch Habitat Restoration, Facility Improvements, and Site Utilization Project (Project), which is being prepared by Solano County (County). The County, who will be required to approve and issue a Use Permit and Marsh Development Permit amendment for Project-related construction, is the lead agency under the California Environmental Quality Act (CEQA) (Pub. Resources Code, § 21000 et seq.). The CSLC is a trustee agency for projects that could directly or indirectly affect sovereign lands and their accompanying Public Trust resources or uses. Additionally, if the Project involves work on sovereign lands, the CSLC will act as a responsible agency.

CSLC Jurisdiction and Public Trust Lands

The CSLC has jurisdiction and management authority over all ungranted tidelands, submerged lands, and the beds of navigable lakes and waterways. The CSLC also has certain residual and review authority for tidelands and submerged lands legislatively granted in trust to local jurisdictions (Pub. Resources Code, §§ 6301, 6306). All tidelands and submerged lands, granted or ungranted, as well as navigable lakes and waterways, are subject to the protections of the Common Law Public Trust.

As general background, the State of California acquired sovereign ownership of all tidelands and submerged lands and beds of navigable lakes and waterways upon its admission to the United States in 1850. The State holds these lands for the benefit of all people of the State for statewide Public Trust purposes, which include but are not limited to waterborne commerce, navigation, fisheries, water-related recreation, habitat preservation, and open space. On navigable non-tidal waterways, including lakes, the

State holds fee ownership of the bed of the waterway landward to the ordinary low water mark and a Public Trust easement landward to the ordinary high water mark, except where the boundary has been fixed by agreement or a court. Such boundaries may not be readily apparent from present day site inspections.

After reviewing the information contained in the Project's MND, CSLC staff has determined that the Project appears to take place landward of the ordinary high water mark of Suisun Slough. Suisun Slough waterward of the ordinary high water mark is State-owned sovereign land under the jurisdiction of the CSLC. If at any time the Project extends waterward of the ordinary high water mark onto the sovereign lands of Suisun Slough, a lease will be required from the CSLC. Please contact George Asimakopoulos, Public Land Management Specialist (see contact information below) for further information about the CSLC leasing process. This conclusion is without prejudice to any future assertion of State ownership or public rights, should circumstances change, or should additional information come to our attention. This letter is not intended, nor should it be construed as, a waiver or limitation of any right, title, or interest of the State of California in any lands under its jurisdiction.

Project Description

Rush Ranch Open Space Preserve is a 2,070-acre property in the Suisun Marsh, in Solano County, in northern California. The Project would restore native habitats, improve public access facilities and enhance the visitor experience at Rush Ranch. The Project would include:

- New Infrastructure and Facility Improvements: New storm water management system; public access and safety improvements; new roads, trails, and circulation infrastructure; and scientific equipment installation.
- <u>Changes to Site Uses</u>: Establish visitor use targets and new management procedures for routine, medium, and infrequent large events).
- Habitat Restoration and Enhancement Projects: Four habitat enhancement/ wetland restoration projects are intended to restore natural fluvial and tidal processes within the two primary watersheds at Rush Ranch:
 - o Goat Island Marsh Tidal Restoration Project,
 - o Suisun Hill Hollow Enhancement Project,
 - Lower Spring Branch Creek Tidal Marsh and Seasonal Wetland Enhancement Project, and
 - o Upper Spring Branch Creek Seasonal Wetland Enhancement Project.

Environmental Review

CSLC staff requests that the County consider the following comments on the Project's MND.

Water Quality

1. The Goat Island Marsh Tidal Restoration Project includes excavating two breaches in the levee adjacent to Suisun Slough to construct a tidal channel and remove a water control structure (see Figure IS-8). Although these actions may not extend

into Suisun Slough, there is the potential for localized increases in suspended sediment concentrations to occur within the jurisdiction of the CSLC. The MND (p. 100) states that the Goat Island Marsh project would incorporate an erosion and sediment control plan. CSLC staff requests that an electronic copy of the plan be provided to staff prior to implementation of work adjacent to Suisun Slough.

Cultural Resources

1. Title to Resources: The MND should indicate that the title to all abandoned archaeological sites and historic or cultural resources on submerged lands of California is vested in the State and under the jurisdiction of the CSLC (Pub. Resources Code, § 6313). CSLC staff requests that the County consult with Assistant Chief Counsel Pam Griggs (see contact information below) should anv cultural resources on State lands be discovered during construction of the proposed Project within Suisun Slough.

Thank you for the opportunity to comment on the MND for the Project. As a trustee and potentially responsible agency, the CSLC may need to rely on the Final MND for the issuance of any lease as specified above and, therefore, we request that you consider our comments prior to adoption of the MND.

If a lease is determined to be required from the CSLC, please send copies of Projectrelated documents, including electronic copies of the Final MND, Mitigation Monitoring and Reporting Program (MMRP), and Notice of Determination (NOD), when they become available, and refer questions concerning environmental review to Cvnthia Herzog, Senior Environmental Scientist, at (916) 574-1310 or via e-mail at Cynthia.Herzog@slc.ca.gov. For questions concerning archaeological or historic resources under CSLC jurisdiction, please contact Assistant Chief Counsel Pam Grigos at (916) 574-1854 or via email at Pamela. Griggs@slc.ca.gov. For questions concerning CSLC leasing jurisdiction, please contact George Asimakopoulos at (916) 574-0990 or by e-mail at George Asimakopoulos@slc.ca.gov.

Cy R. Ogglos, Chief

Division of Environmental Planning and Management

cc: Office of Planning and Research

G. Asimakopoulos, CSLC

C. Herzog, CSLC

P. Griggs, CSLC

S. Blackmon

.



980 NINTH STREET, SUITE 1500 SACRAMENTO, CALIFORNIA 95814 HTTP://DELTACOUNCIL.CA.GOV (916) 445-5511

September 29, 2015

Chair Randy Fiorini

Members
Aja Brown
Frank C. Damrell, Jr.
Phil Isenberg
Patrick Johnston
Mary Piepho
Susan Tatayon

Executive Officer Jessica R. Pearson

Nedzlene Ferrario, Senior Planner
Planning Services Division
Solano County Resource Management Department
675 Texas Street, Suite 5500
Fairfield, CA 94533
NNFerrario@SolanoCounty.com

RE: Rush Ranch Habitat Restoration, Facility Improvements, and Site Utilization Project, Draft Initial Study and Mitigated Negative Declaration, SCH# 2015082073

Dear Ms. Ferrario:

Thank you for the opportunity to comment on the Initial Study and Mitigated Negative Declaration (ISMND) for the Rush Ranch Restoration, Facility Improvements, and Site Utilization Project (hereafter referred to as the "Rush Ranch Restoration Project"). As you know, the Delta Stewardship Council (Council) through the Delta Reform Act was granted specific regulatory and appellate authority over certain actions that take place in whole or in part in the Delta and Suisun Marsh; the Council exercises this authority through the development and implementation of the Delta Plan.

We appreciated the opportunity to meet with you in May 2015, along with Steve Kohlmann (Solano Land Trust) and Stuart Siegel (consultant for Solano Land Trust). During this meeting, we talked about the scope of the Rush Ranch Restoration Project and discussed relevant Delta Plan regulatory policies, as well as the process of filing a certification of consistency with the Delta Plan, if Solano County determines that the project is a "covered action" subject to Delta Plan regulations (Water Code Section 85225). Below we have summarized Delta Plan regulations that are most applicable to this project, as well as noting relevant Delta Plan recommendations and providing comments on the ISMND.

1. Delta Plan Regulations

Best Available Science and Adaptive Management

Delta Plan Policy **G P1** (23 CCR Section 5002) states that covered actions must document the use of best available science. Best available science should be consistent with the criteria listed in the table in Appendix 1A of the Delta Plan regulations (http://deltacouncil.ca.gov/docs/appendix-1a), including relevance, inclusiveness, objectivity, transparency and openness, timeliness and peer review. This policy also calls for ecosystem restoration projects to include adequate provisions for continued implementation of adaptive management, appropriate to the scope of the action. This requirement can be satisfied through the development of an adaptive management plan that is consistent with the framework described in Appendix 1B of the Delta Plan (http://deltacouncil.ca.gov/docs/appendix-1b), along with documentation of adequate resources to implement the proposed adaptive management process. Council staff from the Delta Science Program can provide consultation regarding documentation of use of best available science and preparation of an adaptive management plan.

Habitat Restoration

Delta Plan Policy **ER P2** (23 CCR Section 5006) states that habitat restoration must occur at appropriate elevations, using Appendix 4 of the Delta Plan as a guide, and be consistent with Appendix 3 of the Delta Plan regulations, which is an excerpt from the 2011 Draft Ecosystem Restoration Program Conservation Strategy. The ISMND describes multiple efforts to improve habitat conditions on Rush Ranch, including restoration of tidal flows to Goat Island; creation and enhancement of wetland complexes along Suisun Hill Hollow and Spring Branch Creek; and re-establishing habitat connectivity and more natural flow patterns along Suisun Hill Hollow and Spring Branch Creek through removal of impoundment berms. The project appears to be consistent with Appendix 3, which outlines a vision to protect and restore functional habitat types in the Delta. For example, Appendix 3 describes the need to protect valuable habitats through the establishment of a corridor of protected agricultural and natural lands, and for properly functioning tidal marsh habitats to have subtidal channels that link to lower-order intertidal channels which dissect the marsh plain.

Invasive Species

Nonnative species are a major obstacle to successful restoration because they affect the survival, health, and distribution of native wildlife and plant species. Although there is little chance of eradicating most established nonnative species, management can be designed to reduce their abundance. Delta Plan Policy **ER P5** (23 CCR Section 5009) states, "The potential for new introductions of or improved habitat conditions for nonnative invasive species, striped bass, or bass must be fully considered and avoided or mitigated in a way that appropriately protects the ecosystem."

According to the ISMND, Goat Island is already infested with invasive common reed (*Phragmites australis*), and the area along the lower Spring Branch Creek has patches of nonnative perennial pepperweed (*Lepidium latifolium*). We recommend that actions to address the common reed invasion on Goat Island occur prior to breaching the exterior levee, because

once full tidal action is restored to Goat Island, it will be extremely challenging to later control the patches of common reed. To the maximum extent practicable, the restoration activities at Rush Ranch should avoid or minimize effects that would lead to improved conditions for nonnative invasive species populations on site before relying upon mitigation measures. In the event mitigation is necessary, we recommend following the mitigation measures provided in the Delta Plan Program EIR (see below for more details).

Respect Local Land Uses

Delta Plan Policy **DP P2** (23 CCR Section 5011) calls for habitat restoration projects to avoid or reduce conflicts with existing land uses and to consider comments from local agencies and the Delta Protection Commission. The ISMND addresses several issues regarding protecting existing land uses, including the assessment of the regional impacts on salinity in the Suisun Marsh from re-establishment of tidal flows to Goat Island, constructing livestock watering infrastructure to help maintain the use of Rush Ranch as grazing pasture, and maintaining public access to the Goat Island marsh. Analyses from the ISMND may be used to demonstrate consistency of the project with DP P2.

Mitigation Measures

Delta Plan Policy **G P1** (23 CCR Section 5002) requires that actions not exempt from CEQA and subject to Delta Plan regulations must include applicable feasible mitigation measures consistent with or more effective than those identified in the Delta Plan EIR (These mitigation measures can be found in the Delta Plan Mitigation and Monitoring Reporting Program (MMRP) document available at

http://deltacouncil.ca.gov/sites/default/files/documents/files/Agenda%20Item%206a attach%20 2.pdf).

One mitigation measure we recommend you include in the ISMND's MMRP is the Delta Plan Program EIR's **Biological Resources Mitigation Measure 4-1**, which calls for an invasive species management plan to be developed and implemented for any projects that could lead to introduction or facilitation of invasive species establishment. The plan must ensure that invasive plant species and populations are kept below preconstruction abundance and distribution levels and be based on best available science and developed in consultation with Department of Fish and Wildlife and local experts (e.g., UC Davis, California Invasive Plant Council). This mitigation requirement also calls for the plan to include the following elements:

- Nonnative species eradication methods (if eradication is feasible)
- Nonnative species management methods
- Early detection methods
- Notification requirements
- Best management practices for preconstruction, construction, and post construction periods
- Monitoring, remedial actions and reporting requirements

 Provisions for updating the target species list over the lifetime of the project as new invasive species become potential threats to the integrity of the local ecosystems

Additionally, we suggest you considering including Delta Plan Recreation Mitigation Measure 18-2, which states the following:

- If substantial temporary or permanent impairment, degradation, or elimination of recreational facilities causes users to be directed towards other existing facilities, lead agencies shall coordinate with impacted public and private recreation providers to direct displaced users to under-utilized recreational facilities
- Lead agencies shall provide additional operations and maintenance of existing facilities in order to prevent deterioration of these facilities
- If possible, lead agencies shall provide temporary replacement facilities
- If the increase in use is temporary, once use is decreased back to existing conditions, degraded facilities shall be rehabilitated or restored.
- Where impacts to existing facilities are unavoidable, compensate for impacts through mitigation, restoration, or preservation off-site or creation of additional permanent new replacement facilities.

2. Delta Plan Recommendations

Prioritize and Implement Projects that Restore Delta Habitat

Delta Plan Recommendation **ER R2** calls for habitat restoration projects to be prioritized and implemented in the six areas designated by the Delta Plan as priority habitat restoration areas (PHRAs). One of these areas is the Suisun Marsh, where Rush Ranch is located, and a region where ER R2 calls for significant restoration of brackish marsh to support native species. We believe that Solano Land Trust's effort to restore tidal marsh to Goat Island helps support implementation of ER R2, and will help to benefit multiple native species, including salmonids and smelt.

Provide New and Protect Existing Recreation Opportunities

The Council recommends protecting and improving existing recreation opportunities while seeking ways of providing new and better coordinated opportunities. Delta Plan Recommendation **DP R11** calls for providing new and protecting existing recreational opportunities in the Delta and Suisun Marsh. Although the project will result in permanent loss of a portion of the Marsh Trail that goes along the perimeter of Goat Island, the ISMND states that the project's current design includes constructing a boardwalk and viewing platform into the restored tidal marsh habitat as well as installation of new interpretive signs. We appreciate Solano Land Trust's effort to maintain and improve public access to restoration areas and other natural lands within its Rush Ranch property.

3. Comments on the ISMND

The ISMND should discuss any inconsistencies between the proposed plan and the Delta Plan, as required by 15125(d) of the CEQA Guidelines. Please note that the CEQA guidelines' Appendix G states that a project that is inconsistent with any applicable land use plan, policy, or regulations may result in a finding of significant impact on biological resources. The ISMND currently contains an assessment of alignment between the San Francisco Bay Plan and the Suisun Marsh Local Protection Plan with the proposed project. The draft ISMND though currently does not mention the Delta Plan and the need for the project to be consistent with its regulatory policies; we suggest this issue be addressed in the revised ISMND. In addition, as discussed above, we recommend that Solano County incorporate relevant mitigation measures from the Delta Plan's MMRP into the final ISMND.

Final Remarks

Overall, we are supportive of the plan to implement multiple habitat restoration projects across Rush Ranch, including re-establishment of full tidal action to Goat Island. We look forward to working with Solano County and the Solano Land Trust on this project. I encourage you to contact Maggie Christman at Maggie.Christman@deltacouncil.ca.gov with any questions regarding the use of best available science and adaptive management, and contact Daniel Huang at Daniel.Huang@deltacouncil.ca.gov for any other questions regarding Delta Plan consistency.

Sincerely,

Cindy Messer

Deputy Executive Officer Delta Stewardship Council

CC: Steve Kohlmann, Solano Land Trust



RECEIVED

OCT 1 3 2015

COUNTY OF SOLANO
RESOURCE MANAGEMENT

October 8th, 2015

Nedzlene Ferrario Solano County 675 Texas Street, Suite 5500 Fairfield, CA 94533-6342

RE: Rush Ranch Habitat, Facility Improvement and Site Utilization Project

Dear Mr. Ferrario:

Thank you for your project notification letter dated September 2, 2015 regarding cultural information on or near the proposed Rush Ranch Habitat, Facility Improvement and Site Utilization Project, Solano County, CA. We appreciate your effort to contact us and wish to respond.

The Cultural Resources Department has reviewed the project and concluded that it is within the aboriginal territories of the Yocha Dehe Wintun Nation. Therefore, we have a cultural interest and authority in the proposed project area. We wish to initiate consultation with Solano County.

Please provide our Cultural Resources Department with a project timeline, detailed project information and the latest cultural study for the proposed project. As the project progresses, if any new information or cultural items are found, we do have a process to protect such important and sacred artifacts. Upon such a finding, please contact the following individual:

Mr. James Sarmento Cultural Resources Manager Yocha Dehe Wintun Nation

Office: (530) 723-0452, Email: jsarmento@yochadehe-nsn.gov

Please refer to identification number YD – 09032015-01 in any correspondences concerning this project.

Thank you for providing us with project information and the opportunity to comment. Please contact Mr. Sarmento at your earliest convenience to coordinate a date and time for the consultation meeting.

Sincerely,

James Kinter Tribal Secretary

Tribal Historic Preservation Officer

SOLANO COUNTY PLANNING COMMISSION RESOLUTION NO. XX

WHEREAS, the Solano County Planning Commission has considered Minor Revision No. 2 to Use Permit No. U-90-29 & Marsh Development Permit No. MD-90-05 to allow habitat restoration and special events at Rush Ranch, owned by the **Solano Land Trust**. The property is located at 3521 Grizzly Island Road, in unincorporated Suisun City, and;

WHEREAS, the Commission has reviewed the report of the Department of Resource Management and heard testimony relative to the subject application at the duly noticed public hearing held on January 21, 2016 and;

WHEREAS, after due consideration, the Planning Commission has made the following findings in regard to said proposal:

1. The establishment, maintenance, or operation of the proposed use is in conformity with the County General Plan with regard to traffic circulations, population densities and distribution, and other aspects of the General Plan.

The proposed uses are in conformance with the Agriculture, Marsh and Resource Conservation Overlay of the Land Use Diagram.

2. Adequate utilities, access roads, drainage and other necessary facilities have been or are being provided.

The applicant has demonstrated that adequate utilities, access road, drainage and other necessary facilities have been or shall be provided.

3. The subject use will not, under the circumstances of the particular case, constitute a nuisance or be detrimental to the health, safety, peace, morals, comfort or general welfare of persons residing or working in or passing through the neighborhood of such proposed use, or be detrimental or injurious to property and improvements in the neighborhood or to the general welfare of the County.

This project as conditioned will not constitute a nuisance or be detrimental to the health, safety, peace, morals, comfort or general welfare of persons residing or working in or passing through the neighborhood of such proposed use or be detrimental or injurious to property and improvements in the neighborhood or to the general welfare of the County.

- 4. The proposed development shall be consistent with the certified Suisun Marsh Local Protection Program.
- 5. A Public Draft Mitigated Negative Declaration was prepared and recirculated for public review. Potential significant impacts relative to Agricultural Resources, Air Quality, Biological and Cultural Resources, Geology & Soil, Hazards & Hazardous Materials, Hydrology & Water Quality, Recreation, Noise and Public Service were identified; however, compliance with mitigation measures will ensure that impacts are mitigated to a less than significant level.

BE IT, THEREFORE, RESOLVED, that the Planning Commission of the County of Solano does hereby determine that the Draft Mitigated Negative Declaration is adequate and complete pursuant to the California Environmental Quality Act prepared for the project.

BE IT, FURTHER RESOLVED, that the Planning Commission of the County of Solano does hereby ADOPT the Draft Mitigated Negative Declaration and Mitigation Monitoring Plan and APPROVE Minor Revision Application No. 2 subject to the findings and the following recommended conditions of approval:

Administration:

- Approval is hereby granted to construct habitat restoration and operate special events on 2070 acres, zoned A-SM-160 and MP, consistent with the plans submitted with Use Permit and Marsh Development Permit Minor Revision No. 2 Application No. U-90-29 and MD-90-05, and approved by the Solano County Planning Commission subject to the any revisions required by the conditions of approval below.
- 2. Special event of 300 1500 persons in attendance is limited to one (1) per year. Special events of 100-300 persons are limited to twelve (12) and the number of special events of less than 300 persons are unlimited, on an annual basis.
- 3. In order to control traffic, parking attendants shall be provided as follows:

Anticipated Attendance	Minimum Number of Parking Attendants Provided
100-200	1
200-300	2
300-1000	4
1000-1500	5

- 4. Overnight stays at the caretaker's residence shall be limited to persons associated with the events occurring at Rush Ranch.
- Camping shall be limited to the picnic areas located at the headquarters and to persons associated with the events occurring at Rush Ranch. The number of ADA compliant campsites shall comply with the requirements specified in condition of approval number 37.

Environmental Mitigation Measures:

6. AG-1: Prior to construction of habitat restoration projects at Suisun Hill Hollow and Upper Spring Branch Creek, stock water improvements shall be installed and tested for reliability to provide for livestock grazing in the surrounding upland pastures. Stock water improvements shall be kept in a functional condition throughout the life of the project as

needed for maintenance of a viable grazing operation. Source water for the stock water improvements may be obtained from within the project sites. At Suisun Hill Hollow, stock water improvements shall be implemented in accordance with **Mitigation Measure Bio-3**.

- 7. AG-2: Habitat restoration at Lower Spring Branch Creek shall include a safe and reliable corridor for the efficient transport of livestock across the project site that is compatible with the proposed restoration goals, which shall be maintained throughout the life of the project.
- 8. AQ-1: The Applicant shall require its construction contractor to implement a dust control plan that shall include the following Basic Construction Mitigation Measures as recommended by the BAAQMD:
 - All exposed surfaces (e.g., parking areas, staging areas, soil piles, graded areas, and unpaved access roads) shall be watered two times per day.
 - All haul trucks transporting soil, sand, or other loose material off-site shall be covered.
 - All visible mud or dirt track-out onto adjacent public roads shall be removed using wet power vacuum street sweepers at least once per day. The use of dry power sweeping is prohibited.
 - All vehicle speeds on unpaved roads shall be limited to 15 mph.
 - All roadways, driveways, and sidewalks to be paved shall be completed as soon as possible. Building pads shall be laid as soon as possible after grading unless seeding or soil binders are used.
 - Idling times shall be minimized either by shutting equipment off when not in use or reducing the maximum idling time to 5 minutes (as required by the California airborne toxics control measure Title 13, Section 2485 of California Code of Regulations [CCR]). Clear signage shall be provided for construction workers at all access points.
 - All construction equipment shall be maintained and properly tuned in accordance with manufacturer's specifications. All equipment shall be checked by a certified visible emission evaluator.
 - A sign with a telephone number and person to contact at the lead agency regarding dust complaints shall be posted in a publically visible location. This person shall respond and take corrective action within 48 hours. The BAAQMD's phone number shall also be visible to ensure compliance with applicable regulations.
- 9. BIO-2: Prior to issuance of a grading permit, a qualified biologist shall inspect all proposed construction areas and access routes and shall flag all suitable SMHM habitat areas for avoidance. The Biologist shall prepare a report and submit the findings to the County. If these areas cannot be avoided, the following measures shall be performed under the supervision of the biologist:
 - The biologist shall be on-site during all construction activities occurring within wetland areas
 - In excavation/construction areas, all wetland vegetation shall be removed with hand tools or, (if the area is large enough) scraped with an excavator. The upper

- six inches of excavated soil shall be stockpiled separately and replaced on top of backfilled material.
- In vegetation disturbance areas (i.e., access and staging areas), all vegetation must be cleared to bare ground or stubble < one inch.
- To prevent SMHM from moving through construction areas, temporary exclusion fencing shall be installed around the defined work area before construction activities start and immediately after vegetation removal. Prior to the start of daily construction activities during initial ground disturbance, the biologist shall inspect the fencing to ensure there are no holes or other openings and that no mice are trapped within.
- If a SMHM is discovered in the construction area, work activities shall cease in the immediate vicinity until the individual has left the work area.
- 10. BIO-3: Short-term construction impacts to western pond turtles at Goat Island Marsh shall be minimized by (a) conducting pre-construction surveys for western pond turtles in areas designated for fill, dredging, or excavation; (b) providing an on-site wildlife biologist supervisor working with construction equipment operators to detect western pond turtles and prevent direct impacts; (c) hazing (flushing) or trapping and removal of western pond turtles from excavation/dredge and grading areas prior to earthmoving, with permission from CDFW; and (d) constructing all breaches outside of the breeding season (April July). The biologist shall provide a pre-construction survey report to CDFW and County upon request and shall maintain records of all western pond turtle detections, hazing and county upon request and shall maintain records of all western pond turtle detections, hazing and removal activities.
- 11. BIO-4: A peninsula of existing marsh shall be retained during the expansion of the existing Goat Island Marsh pond shown on Figure IS-8 in the southern portion of Goat Island Marsh just west of the headquarters. This peninsula will be located just north of the existing pond shall be of sufficient width and length to screen a substantial (>40%) portion of the expanded pond from marsh trails. The exact location and shape shall be determined after surveying topography and finalizing the wetland design for the project. Additionally, a pond of equivalent size (approximately ½-acre) to the Goat Island Marsh pond shall be constructed in the northwest portion of the restoration that is currently infested with invasive Phragmites, as shown on Figure IS-8 just west of Suisun Hill Hollow. The exact size, shape, and location of this pond shall be determined by an expert in wetland design. These actions would provide a net benefit from the creation of additional habitat for waterfowl and wading birds. Prior to the issuance of a grading permit, submit a site plan, identifying specific location, size and dimension of the peninsula to be retained and the pond.
- 12. BIO-5: During the Goat Island Marsh construction period, provide brush and large woody debris cover structures at intervals along Goat Island Marsh edges within the upper marsh and upland transition zone to provide alternate cover for coyotes with access to brackish marsh. Monitor coyote activity and coyote sign around the marsh prior to and immediately following completion of Goat Island Marsh construction activities.

- 13. BIO-6: Cattle water supplies from groundwater associated with the spring in Suisun Hill Hollow shall be provided such that the spring-head vegetation is not adversely affected. This shall be done in one of the following approaches:
 - 1. If feasible, install a well for cattle watering trough above the existing spring-head slope marsh. The well would supply a trough to be located in an upland slope outside of the spring-head area. If trough location slopes are over 5%, the area immediately around the trough should be armored to minimize soil trampling and erosion. The well shall provide water to the off-site trough either via gravity or via a solar-powered pump. The spring-head slope marsh shall be protected from cattle activity by cattle exclusion fencing. Well drilling or excavation activities shall include temporary slope stabilization measures (set-backs, geotextile fence) to ensure that slip-outs of excavated soil or slope failure do not fill slope marsh. Well pumping rates shall be adjusted to minimize rare dewatering and desiccation events (threshold for perennial marsh dieback) of the springhead marsh below during drought years.

Or,

- 2. If the off-wetland well approach is determined not to be feasible by SLT and/or the rancher leasing the property, install an in-spring well or spring box at the spring diverting some of the spring flow via a pipe to a separate trough outside of the spring marsh area. The spring-head slope marsh shall be protected from cattle activity by cattle exclusion fencing. The area immediately around the trough should be armored to minimize soil trampling and erosion. Diversion rates shall be adjusted to prevent dewatering and desiccation events (threshold for perennial marsh dieback) of the springhead marsh during drought years.
- 14. BIO-7: During the wet season prior to construction on the Suisun Hill Hollow Restoration Project, delineate and flag (or otherwise mark for practical visibility to construction crews) all vernal pool depressions and swales with indicator vegetation, saturated soils, standing water, or surface sheet flow connected to vernal pools. Construction vehicle and equipment access shall be aligned to avoid vernal pool drainages, and fill placement in vernal pools, swales, and seasonally saturated flats supporting native seasonal wetland (alkali grassland/vernal pool) vegetation shall be prohibited. A qualified field botanist shall supervise vernal pool habitat and hydrology delineation (not federal Section 404 Clean Water Act wetland jurisdictional delineation) for impact avoidance.
- 15. BIO-8: To conserve potential effective refugia for undetected larval or resting-stage populations of uncommon, rare, or endemic invertebrates of Suisun Hill Hollow in the absence of comprehensive multi-year surveys (which may be infeasible or impractical due to constraints in available invertebrate taxonomic expertise and survey time available), approximately 20 patches of designated grading refuges, each 3 meters in diameter, shall

be distributed over the lower Suisun Hill Hollow flats, using either stratified random or selective dispersion patterns to minimize sampling error or bias that may under-represent topographic or hydrologic environmental variability.

- 16. BIO-9: Prior to initiation of construction, a qualified wildlife biologist shall inspect the proposed work areas for any habitat that could potentially support SMHM, Suisun shrew and CTS. Potential SMHM/shrew habitat shall be flagged so that it can be avoided during construction. Avoidance measures identified for SMHM and Suisun shrew in BIO-2 would be implemented as necessary.
- 17. BIO-10: Excavation of the cross-levee and L-shaped berm shall be initiated from upland areas, and avoid areas of mixed halophytes that could potentially support SMHM and Suisun shrew. In addition, actions to address the common weed (e.g., phragmites, lepidium) infestations, channel /pond construction and other work in the wetlands will be conducted prior to breaching the exterior levee.
- 18. A qualified biologist or botanist shall develop an invasive species management plan to prevent the introduction or facilitation of invasive species establishment. This plan must ensure that invasive plant species and populations are kept below the preconstruction abundance and distribution levels. The plan should be based on best available science and be developed in consultation with CDFW and local experts (e.g. UC Davis, California Invasive Plan Council). This mitigation requirement also calls for the plan to include:
 - Nonnative species eradication methods (if eradication is feasible)
 - Nonnative species management methods
 - Early detection methods
 - Notification requirements
 - Best management practices for preconstruction, construction and post-construction periods
 - Monitoring, remedial actions and reporting requirements
 - Provisions for updating the target species list over the lifetime of the project and new species become potential threats to the integrity of the local ecosystems.
- 19. CR-1: For each component of the project that would involve earth disturbance to previously undisturbed areas, the project proponent shall conduct a pre-excavation archaeological testing program as described in this paragraph, and shall provide access to the project site to a Yocha Dehe Tribal Monitor during excavation activities as described in the following paragraph. All pre-excavation testing shall be performed by a qualified archaeological consultant, and shall meet the Secretary of the Interior Standards. The proponent shall submit a copy of the pre-excavation report to the County and Yocha Dehe Tribal monitor

For all components of the project that have not been the subject of a pre-excavation testing program, a Yocha Dehe Tribal Monitor shall be provided access to the project site

during excavation activity. If any subsurface resources are uncovered, work in the immediate vicinity shall be stopped and the County's Resource Management Department notified.

In the case of both pre-excavation archaeological studies and on-site monitoring during construction, the project proponent shall seek to avoid damaging effects on the resource. Preservation in place to maintain the relationship between the artifact(s) and the archaeological context is the preferred manner of mitigating impacts on an archaeological site, if feasible. However, if in-place mitigation or avoidance of the resource is determined by the County to be infeasible, a data recovery plan, which makes provisions for adequate recovery of culturally or historically consequential information about the site, shall be prepared and adopted prior to any additional excavation being undertaken. Such studies shall be submitted to the California Historical Records Information System (CHRIS). If Native American artifacts are indicated, the studies shall also be submitted to the Native American Heritage Commission.

20. CR-2: If subsurface paleontological resources are encountered during project excavation, excavation shall halt in the vicinity of the resources and the County Department of Resource Management contacted. Workers shall avoid altering the artifacts in their context. A paleontologist shall be contacted to evaluate the resource and its stratigraphic context if deemed necessary by the county. If potentially significant paleontological resources are found, "standard" samples shall be collected and processed by a qualified paleontologist to recover micro vertebrate fossils. If significant fossils are found and collected, they shall be prepared to a reasonable point of identification. Any significant fossils collected, along with an itemized inventory of these specimens, shall be deposited in a museum repository for permanent curation and storage. A report documenting the results of the monitoring and salvage activities, and the significance of the fossils, if any, shall be prepared. The report and inventory, when submitted to the lead agency, shall signify the completion of the program to mitigate impacts on paleontological resources.

Title to all abandoned archaeological sites and historic or cultural resources on submerged lands of California is vested in the State and under the jurisdiction of the CSLC (Public Resources Code section 6316).section6316). Therefore, the Project Manager shall inform the County promptly should any cultural resources be discovered on State lands, and the County shall inform the State Lands Commission.

21. HAZ-1: For projects in potentially contaminated areas of the ranch headquarters, or projects requiring import or export of fill from the project site, prior to grading permit issuance, soil and groundwater samples shall be obtained by the project applicant or the applicant's consultant in the ranch headquarters area, and analyzed for volatile and extractable hydrocarbons, volatile and extractable organics, pesticides, herbicides, and CAM 17 metals. If soil samples indicate contamination, the contaminated areas shall be remediated in coordination with the Yolo County Environmental Health Services prior to issuance of a grading permit for the contaminated site.

If contaminated soil and/or groundwater are encountered or suspected contamination is encountered during project construction, work shall be stopped in the suspected area of contamination, and the type and extent of the contamination be identified by the project applicant or the applicant's consultant. If necessary, a remediation plan shall be implemented in conjunction with continued project construction. A contingency plan shall be developed and implemented to dispose of any contaminated soil or groundwater. In addition, if groundwater is encountered and any dewatering is to occur at this location, the RWQCB would need to be consulted for any special requirements such as containing the water until it can be sampled and analyzed to ensure that no contaminants are in the groundwater.

- 22. HAZ-2: Prior to off-site disposal of excavated site soils or fill, site screening, field evaluation, and chemical testing where appropriate and in accordance with Regional Water Quality Control Board (RWQCB) guidelines and permit conditions shall be performed on representative samples of excavated material to determine suitability for reuse or disposal in appropriate landfill facilities. The project sponsor shall comply with all permit conditions regarding disposal or placement of soil and fill excavated from the project site, as well as any additional requirements that are imposed by the County's Resource Management Department.
- 23. HYDRO -1: Prior to issuance of a grading permit, a storm water pollution prevention plan (SWPPP) shall be developed by a qualified civil engineer or a California Qualified SWPPP Developer or QSD and implemented prior to construction. The objectives of the SWPPP shall be to (1) identify pollutant sources associated with construction activity and project operations that may affect the quality of storm water and (2) identify, construct, and implement storm water pollution prevention measures to reduce pollutants in storm water discharges during and after construction. The Solano Land Trust and/or their contractor(s) shall develop and implement a spill prevention and control plan as part of the SWPPP to minimize effects from spills of hazardous, toxic, or petroleum substances during construction of the project. Implementation of this measure would comply with state and federal water quality regulations. The SWPPP shall be kept on site during construction activity and during operation of the project and would be made available upon request to representatives of the RWQCB and the CSLC. The SWPPP would include but is not limited to:
 - A description of potential pollutants to storm water from erosion,
 - Management of dredged sediments and hazardous materials present on site during construction (including vehicle and equipment fuels),
 - Details of how the sediment and erosion control practices comply with state and federal water quality regulations, and
 - A description of potential pollutants to storm water resulting from operation of the project.
- 24. HYDRO 2: The applicant shall establish staging areas for equipment storage and maintenance, construction materials, fuels, lubricants, solvents, and other possible contaminants in coordination with resource agencies. Practices and procedures for construction activities along city and county streets shall be consistent with the policies of the affected local jurisdiction.

Where possible, staging of equipment, fuels and other potentially hazardous materials shall be located at the ranch headquarters within existing parking areas. All other potential staging areas for equipment or construction materials shall have a stabilized entrance and exit and would be located at least 100 feet from bodies of water unless site-specific circumstances do not allow such a setback, in which case the maximum setback possible shall be used. If an off-road site is chosen, qualified biological and cultural resources personnel shall survey the selected site to verify that no sensitive resources would be disturbed by staging activities. If sensitive resources are found, an appropriate buffer zone shall be staked and flagged to avoid impacts. If impacts on sensitive resources cannot be avoided, the site shall not be used and staging will be located at the headquarters area within existing parking areas.

Where possible, no equipment refueling or fuel storage shall take place within 100 feet of a body of water. Vehicle traffic shall be confined to existing roads and the proposed access route. Ingress and egress points shall be clearly identified in the field using orange construction fence. Work shall not be conducted outside the designated work area.

- 25. Noise 1: Outdoor construction activities using heavy equipment and pile driving shall be limited to daytime hours between 7 a.m. and 7 p.m.
- 26. NOISE-2: Any noise-generating activities such as amplified music and use of public address systems shall cease by 10 pm.

Environmental Health Division:

- 27. All requirements of Solano County Code, Chapter 6.4, Sewage Disposal Standards shall be met, including maximum use of 90 persons per day as the design capacity of the permitted on-site sewage disposal system. Where activities at the site increase the number of visitors and/or participants above the threshold of 90 persons per day, supplemental chemical toilets shall be provided in accordance with the Uniform Plumbing Code 2010, Table 4-1 Minimum Plumbing Fixtures.
- 28. All requirements shall be met with respect to Drinking Water Permit No 02-04-12P-4810035 as issued by the State of California Department of Public Health, Division of Drinking Water. You may contact Marco Pacheco, PE, for regulatory questions or comments regarding the Drinking Water Permit, at 510 620-3474.
- 29. All required food permits shall be obtained and regulations followed where food is provided to the public. Compliance with Cal Code sections 11438.1 and 114381.2 shall be maintained.

Public Works Division:

30. Secure major grading permit consistent with Solano County Code Chapter 31.

Building and Safety Division:

- 31. Prior to any construction or improvements taking place, a Building Permit Application shall first be submitted as per the 2010 California Building Code, or the most current edition of the code enforced at the time of building permit application. "Any owner or authorized agent who intends to construct, enlarge, alter, repair, move, demolish, or change the occupancy of a building or structure, or to erect, install, enlarge, alter, repair, remove, convert or replace any electrical, gas, mechanical or plumbing system, the installation of which is regulated by this code, or to cause any such work to be done, shall first make application to the building official and obtain the required permit."
- 32. Building Permit B2007-0004 for the installation of (2) 8,000 gallon water tanks expired on February 12, 2009. A new permit application and fees will need to be paid, a new permit issued and inspections completed prior to any other building permits being issued.
- 33. Overnight accommodations at the caretaker's unit shall trigger the existing occupancy classification of the existing single family dwelling unit to be changed from an R3/single family dwelling unit to an R2/public lodging facility. Overnight accommodations shall not occur until this building meets all accessibility requirements as stated in state and federal law for such occupancy and shall consist of an accessible path of travel from the parking lot to the building entrance, and all ground floor entrances and exits shall be on an accessible path of travel; accessible kitchen facilities; accessible bathroom facilities within the unit to include the shower and or bathtub; accessible interior paths of travel; general public common use areas shall be made accessible; and all other requirements for the change in use and occupancy as per California Building Code Chapter 11A & 11B as well as the most current regulations set forth in the Federal law under ADA.
- 34. Install all-weather surfaces for driveways and vehicle access paths and comply with a CAL Trans standard that will allow a load limit of 75,000 lbs., or compaction tests shall be provided to verify that the all-weather surfaces will allow a load limit of 75,000 lbs. for the entrance and exit of all emergency vehicles as per the most recent edition of the California Fire Code.
- 35. Comply with the County's parking and accessible parking standards.
- 36. All buildings/structures, paths of travel and nature trails shall be made accessible to the disabled. Trails, paths and nature walk areas, or portions of these, shall be constructed with gradients which will permit at least partial use by wheelchair occupants. Hard surface paths or walks, not decomposed granite, shall be provided to serve buildings and other

functional areas. Nature Trails and similar educational and informational areas shall be accessible to the blind by the provision of rope guidelines, raised Arabic numerals and symbols for identification, information signs, and related guide and assistance devices as per Section 1132B of the 2010 California Building Code or the most recent edition enforced by the State of California at the time of building permit application.

- 37. Campsites, a minimum of two for each 100 campsites provided, shall be accessible by level path or ramp and shall have travel routes with slopes not exceeding 1 vertical in 12 units horizontal (8.33% slope) to sanitary facilities. Permanent or temporary sanitary facilities serving campgrounds including RV areas, shall be accessible to wheelchair occupants as per Section 1132B of the 2010 California Building Code or the most recent edition enforced by the State of California at the time of building permit application.
- 38. Picnic areas shall be made accessible to the disabled as per Section 1132B of the 2010 California Building Code or the most recent edition enforced by the State of California at the time of building permit application.
- 39. Piers and Boardwalks shall be made accessible as per Section 1132B of the 2010 California Building Code or the most recent edition enforced by the State of California at the time of building permit application.
- 40. Any common area used for tours, classes and workshops shall be accessible to the disabled as per Chapter 11B of the 2010 California Building Code or the most recent edition enforced by the State of California at the time of building permit application.
- 41. All other local, state and federal ordinances, rules, regulations, codes and laws shall be incorporated into the design of this facility.

I hereby certify that the foregoing resolution was adopted at the regular meeting of the Solano County Planning Commission on January 21, 2016 by the following vote:

AYES: Commissioners

NOES: Commissioners

EXCUSED: Commissioners

By:

Bill Emlen, Secretary

LOCATION MAP

