

# Cache Slough Public Access Recreation Action Plan Public Workshop

May 4, 2023 2:00pm – 3:30pm





#### WELCOME



#### **AGENDA**

- **1.** Welcome, Agenda Review, and Introductions Steve Rothert, DWR; Ben Gettleman, Kearns & West (Facilitator)
- 2. Update on Action Plan Development Erin Chappell, CDFW
- 3. Evaluation of Potential Recreation Opportunities Matt Franck, Jacobs Engineering
- 4. Recommendations for Creating Opportunities Moving Forward Misty Kaltreider, Solano County
- 5. Next Steps Ben Gettleman, Kearns & West (Facilitator)

#### **GUIDELINES FOR PARTICIPATION**

- Participants will be automatically muted but can unmute
- Questions and comments welcome following presentations
- Raise hand (using Zoom) or type directly into chat
- Be respectful of one another's perspectives.
- Please be concise and share the floor.



#### Black menu bar at top or bottom of screen:



#### **INTRODUCTIONS**





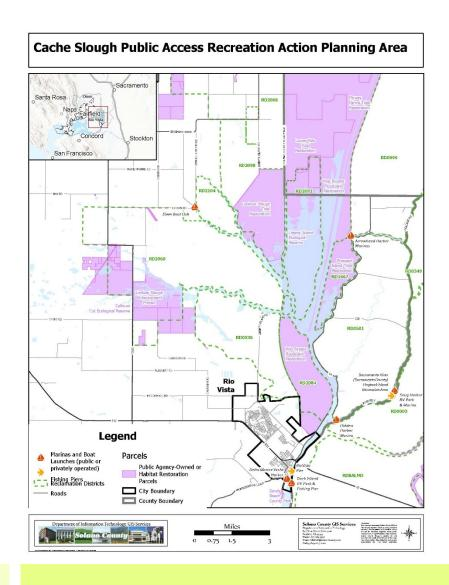




# Update on Action Plan Development



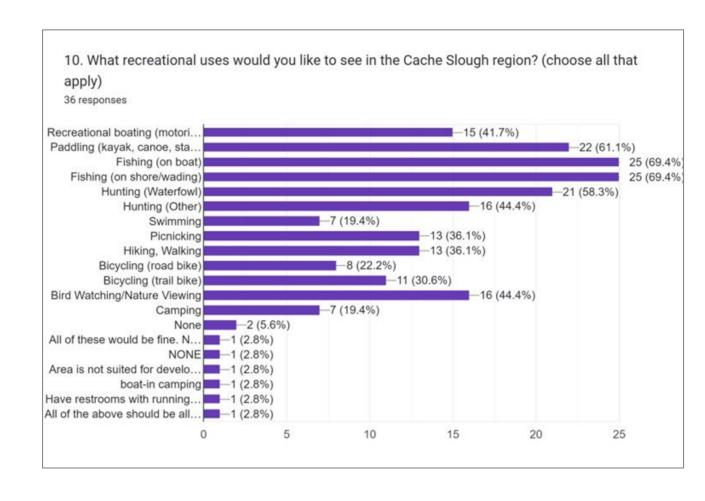
#### **ACTION PLAN BACKGROUND AND PURPOSE**



- Cache Slough Region focus
- Partnership between DWR,
   CDFW, and Solano County
- Setting common goals and priorities

#### **ENGAGEMENT EFFORTS**

- Understand uses, opportunities and concerns
- Workshop #1: Sept.14
- Online Survey
- Workshop #2: Nov.3
- Workshop #3: today
- Develop Action Plan –2023



## Cache Slough Public Access Recreation Action Plan Project Timeline



Initial Outreach
Public Kickoff Meeting





Ongoing Criteria
Development

Begin project concept
development



**Summer 2023** 



**Action Plan** 

Present to CDFW & DWR Directors, County Board of Supervisors

Ongoing Outreach
Public Meeting 2
Criteria Development

**November 2022** 



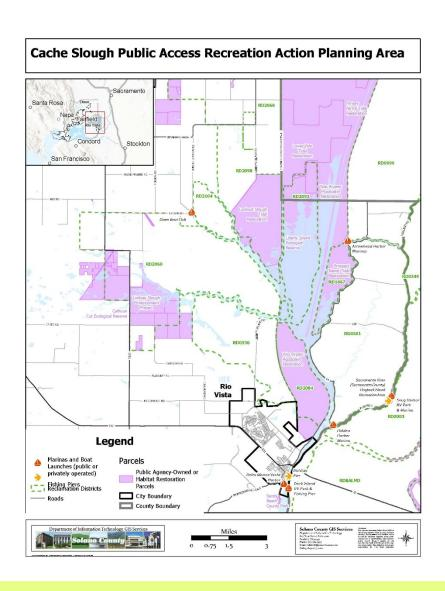
**Public Meeting 3** 

May 2023

Project development and implementation



#### RELATED RECREATION PLANNING EFFORTS






# Evaluation of Potential Recreation Opportunities



#### Brief Update: Lookout Slough

- New boat ramp near east end of Liberty Island Rd
  - Publicly accessible
  - Hand launch personal watercraft
  - Concrete block mat will accommodate a wide range of water surface elevations
- Vehicular turn-arounds with space for parking
- New waterways open to the public
  - Access to the interior for recreation
  - Wayfinding signage
- Bank fishing (sanctioned) along 500 ft of Shag Slough





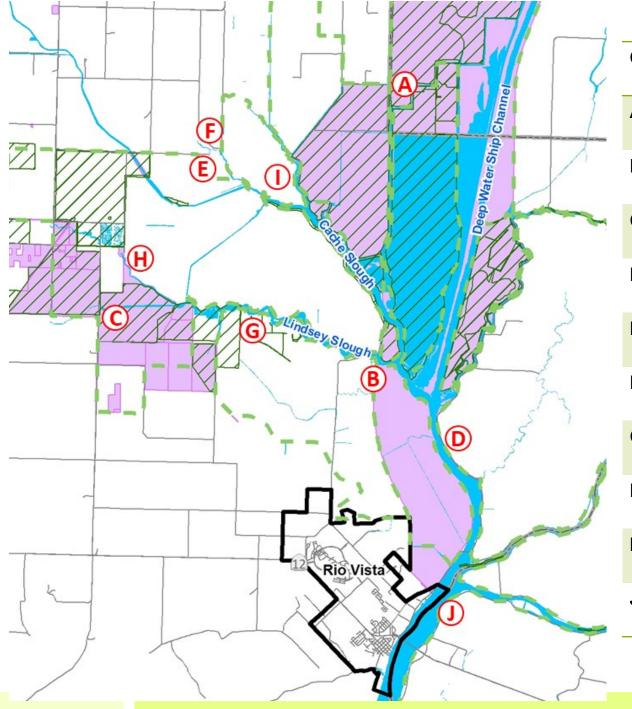
#### Potential Recreation Options Identified

- Comprehensive review of existing recreation opportunities and facilities
- Ten options identified
  - Ideas received from public outreach
  - Additional concepts developed by MOU partners



#### **EVALUATION CRITERIA**

- Clear understanding of public safety and maintenance service providers
- Accessible from existing public roads
- Uses existing public lands
- Emphasizes water access
- Provides multiple use options at a single site
- General **public support** from received feedback
- Planning-level project feasibility



Option	Name
A	Shag Slough East Access/Liberty Island Pedestrian Bridge
В	Lindsey Slough Boat Launch (on or near Little Egbert Tract)
С	Calhoun Cut Ecological Reserve Public Access
D	Levee Improvements for Recreation Access
E	Brown Rd. Boat Launch
F	Dixon Boat Club (Bartlett Rd.) Partnership
G	Lindsey Slough South Access
Н	Barker Slough
1	Lower Peters Pocket
J	Cliffhouse Fishing Access

#### RESULTS OF SCREENING PROCESS

Option Title	Maintenance and Safety	Public Access	Public Lands	Water Access	Multi-Purpose	Public Support	Feasibility
Shag Slough East Access / Liberty Island Ped Bridge	Low	Medium	Medium	Medium	Medium	Medium	Low
Lindsey SI. Boat Launch (on or near Little Egbert Tract)	Medium	Medium	Medium	High	High	High	Medium
Calhoun Cut Eco Reserve Public Access	Medium	Low	High	Medium	Medium	Medium	Low
Levee Improvements for Rec Access	Low	Medium	Medium	Medium	Low	Low	Low
Brown Rd. Boat Launch	Low	Low	Low	Medium	Medium	Low	Low
Dixon Boat Club (Bartlett Rd.) Partnership	Medium	Medium	L <b>o</b> w	Medium	Low	Low	Medium
Lindsey Slough South Access	Low	Low	Medium	High	High	Low	Low
Barker Slough	Low	Low	Medium	Medium	Medium	Unknown	Low
Lower Peters Pocket	Low	Low	Medium	Medium	Low	Unknown	Medium
Cliffhouse Fishing Access	Medium	High	High	Medium	Medium	Low	Low

#### **SCREENING TAKEAWAYS**

- None of the options score consistently high marks
- Some of the options score well but have critical weaknesses
- Lindsey Slough Boat Launch (on or near Little Egbert Tract)
   appears to stand out as potentially feasible and likely will
   have strong regional benefits
  - Favored by received public feedback
  - Timely implementation
  - Public access and ownership challenges need to be resolved
- Continued attention needed to ensure adequate maintenance and safety



# Recommendations for Creating Opportunities Moving Forward



#### MOU PARTNER DRAFT RECOMMENDATIONS

- Continue to track funding sources and look for opportunities to connect with project concepts
- Explore public/private partnerships for additional access points and opportunities (boat launches, etc.)
- Explore creative solutions for addressing long-term O&M of recreation facilities
- Incorporate recreation into future restoration projects where it's compatible

### FUTURE RECREATION PLANNING AND COORDINATION

- MOU Partners will continue to meet periodically to evaluate opportunities
- Yolo Bypass Cache Slough Partnership Master Plan, recreation focus



## Project Schedule and Next Steps



## Cache Slough Public Access Recreation Action Plan Project Timeline



Initial Outreach
Public Kickoff Meeting





February 2023

Ongoing Criteria
Development
Begin project con

Begin project concept development



**Summer 2023** 



**Action Plan** 

Present to CDFW & DWR Directors, County Board of Supervisors

Ongoing Outreach
Public Meeting 2
Criteria Development

**November 2022** 



**Public Meeting 3** 

May 2023

Project development and implementation



#### **ADJOURN**

Thank you for joining us!