

Solano County

Agenda Submittal

Agenda #:	2	Status:	PC-Regular				
Туре:	PC-Document	Department:	Planning Commission				
File #:	PC 24-014	Contact:	Abigail Pipkin				
Agenda date:	06/06/2024	Final Action:					
Title: Conduct a noticed public hearing to consider Use Permit application U-24-02 by Cen LLC to replace antennas, electrical equipment, and to reduce the monopole height from feet 11 inches to 20 feet, located at 3600 Ritchie Road, bordering the City of Fairfield Rural Residential (RR 2.5) zone, APNs 0044-050-160 & 0044-050-430. The projection exempt from the California Environmental Quality Act (CEQA) pursuant to Guidelines Sections 15301 and 15303							
Governing body:	Planning Commission						
District:							
Attachments:		- Alternative Analysis, G - F	cinity Map, <u>D - Link to Development Plans,</u> Radio Frequency Report, <u>H - Project Description</u> ,				

Public Hearing Required?	$res \underline{X}$ ino <u></u>
Public Notice Required?	Yes <u>X</u> No

DEPARTMENT RECOMMENDATION:

The Department of Resource Management recommends that the Planning Commission:

- 1. Conduct a noticed public hearing to consider Use Permit application U-24-02; and
- 2. Adopt a resolution approving Application No. U-24-02 subject to the findings and conditions of approval contained in Attachment A.

SUMMARY:

I. EXECUTIVE SUMMARY:

Centerline LLC, an agent for New Cingular Wireless, is pursuing a use permit to modify an existing unmanned telecommunications facility, including the addition, removal, and replacement of antenna and electrical equipment. Overall, the monopole is proposed to decrease in height from 20'11" to 20'0". The site is located at 3600 Ritchie Road, bordering the City of Fairfield in the Rural Residential (RR 2.5) zone.

II. BACKGROUND:

On May 20, 1999, the Planning Commission approved a use permit (U-99-07) for a wireless communication facility at this site. The approval allowed a 24-foot tall wood monopole with 9 panel antennas. A use permit extension was granted until May 20, 2009.

On September 25, 2012, the Planning Commission approved a new use permit (U-12-10) for modifications to the wireless communication facility at this location. The approval included replacement of antennas, the addition of a GPS unit, and the addition of 10 Remote Radio Units to the existing structure. A use permit extension was granted until August 16, 2022.

Renewal of use permit U-12-10 was not thereafter filed timely. The applicant now requests a number of modifications to the wireless communications facility and, due to the expired permit, must obtain a new use permit. On February 8, 2024, the applicant filed the use permit application now before the Planning Commission.

III. LOCATION:

The project is located at 3600 Ritchie Rd, Fairfield CA, 94534, atop Nelson Hill and the site borders the City of Fairfield to the southeast, just north of Highway 12 off Cordelia Rd and Ritchie Road (private). As identified by the General Plan, the property is situated within the Traditional Community - Residential district.

The subject property is zoned Rural Residential "RR-2.5" and is vacant aside from the existing tower. Existing external access to the site is via Cordelia Road with internal access via an existing driveway (Ritchie Road).

IV. PROJECT DESCRIPTION:

The applicant proposes a number of equipment changes to the facility including the replacement of antennas, and the addition of a new surge suppressor unit and cabling, and the replacement of remote radio units. A detailed list of the proposed equipment changes to the wireless communications facility is outlined in Attachment H - Project Description.

Water and sewer service is unnecessary, and the facility will be unmanned. The site is typically serviced once per month by a maintenance technician.

V. ANALYSIS:

A. General Plan Consistency:

The project is proposed on land designated Traditional Community - Residential by the Solano County General Plan Land Use Diagram. The project as designed and conditioned is consistent with General Plan goals and policies including, but not limited to, those related to public safety and emergency response, protection of scenic resources, and land use development.

B. Zoning Consistency:

The subject property is located within the Rural Residential "RR-2.5" zoning district. This district requires the issuance of a Use Permit to authorize new wireless telecommunications facilities subject to conditional approval by the Planning Commission. The proposed project complies with all applicable zoning requirements with the incorporation of conditions of approval.

C. Alternatives Analysis:

Per Section 28.81(F) of the Zoning Regulations, an alternative analysis shall be provided for any facility requiring a Use Permit before the Planning Commission. The Alternatives Analysis shall consider alternative

locations and designs for the proposed facility, including those alternative sites that would not require a Use Permit. The alternative analysis report provided by the applicant (Attachment F) states that alternative site analysis is inapplicable to the project because the equipment will be removed and replaced on an existing monopole.

D. Radio-Frequency Exposure Review:

Per Section 28.81(H) of the Zoning Regulations, a Radio Frequency "RF" Environmental Evaluation Report shall be provided which demonstrates that RF emissions from the facility in combination with existing RF emissions from nearby facilities will meet the current FCC adopted exposure standard.

The project proponent has provided a radio frequency - electromagnetic energy (RF-EME) compliance report (Attachment G) prepared by Waterford Consultants, LLC to determine RF- EME exposure levels from proposed AT&T wireless communications equipment at this site. As described in the RF report, the Federal Communications Commission (FCC) has developed Maximum Permissible Exposure (MPE) Limits for general public exposures and occupational exposures.

In summary, based on worst-case predictive modeling, there are no modeled exposures on any accessible ground level-walking/working surface related to AT&T's equipment in the area that exceed the FCC's occupational and/or general public exposure limits at this site. The proposed operation will not expose members of the General Public to hazardous levels of RF energy at ground level or in adjacent structures.

RF alerting signage at the base of the monopole and restricting access to authorized climbers that have completed RF safety training is required for Occupational Environment Compliance. The project is conditioned to provide appropriate signage.

E. Environmental Determination:

The Department of Resource Management is recommending that the project is exempt from the California Environmental Quality Act (CEQA) pursuant to CEQA Guidelines Section 15301 (Existing Facilities) and 15303 (New Construction or Conversion of Small Structures). The Existing Facilities exemption consists of the operation, repair, maintenance, permitting, leasing, licensing, or minor alteration of existing public or private structures, facilities, mechanical equipment, or topographical features, involving negligible or no expansion of existing or former use. The New Construction or Conversion of Small Structures exemption consists of the construction and location of limited numbers of new, small facilities or structures, and installation of small new equipment and facilities in small structures. The guidelines state examples including, but not limited to, utility extensions and appurtenant structures.

The project consists of replacing, removing, and adding equipment to an existing tower. There is no evidence in the record that the project would result in substantial, or potentially substantial, adverse environmental changes to any of the physical conditions within the area, including land, air, water, minerals, flora, fauna, ambient noise, or objects of historic or aesthetic significance. It has been determined that the project is not in an environmentally sensitive location, is not on a hazardous waste site, will not cause substantial change in the significance of a historical resource, and will not result in damage to scenic resources within a scenic highway. Staff therefore recommends that the project be found categorically exempt from CEQA under CEQA Guidelines Section 15301 and 15303.

F. Public Notice

Consistent with Sections 28.106 and 28.04 of the Solano County Code, a public hearing notice was published in the Daily Republic at least 15 days prior to the public hearing.

G. Agency Review

As part of the Department of Resource Management development review process, the application materials have been reviewed by the County Development Review Committee. A project notification was sent to the City of Fairfield, but no comments have been received to date.

H. County Good Neighbor Policy

On April 9, 2024, the Board of Supervisors adopted a Good Neighbor Policy that strongly recommends project proponents engage with the community to increase transparency and public dialogue prior to the formal public hearing process. Although additional outreach is not a requirement, the Planning Services Division has recommended that New Cingular Wireless reach out to property owners within $\frac{1}{2}$ mile of the property prior to the public hearing.

A letter was sent on April 11, 2024 from Planning Division staff to the applicant regarding County's Good Neighbor Policy steps for participation (Attachment I). At the time of writing this report, the applicant has not responded.

ATTACHMENTS:

- A Draft Resolution & Conditions of Approval
- **B** APN Map
- **C** Vicinity Map
- **D** Development Plans
- E Photo Simulations
- **F** Alternatives Analysis
- **G** Radio-frequency Evaluation Report
- H Project Description
- I Good Neighbor Policy Letter dated April 11, 2024
- J Public Notice

SOLANO COUNTY PLANNING COMMISSION RESOLUTION NO. 24-xx

WHEREAS, the Solano County Planning Commission has considered Use Permit Application No. U-24-02 of Centerline LLC, an agent for New Cingular Wireless, to replace antennas, electrical equipment and reduce the height of the existing monopole from 20 feet 11 inches to 20 feet. The site is located at 3600 Ritchie Road, bordering the City of Fairfield in the Rural Residential (RR 2.5) zone, APNs 0044-050-160 & 0044-050-430; and

WHEREAS, said Planning Commission has reviewed the report of the Department of Resource Management and heard testimony relative to the subject application at the duly noticed public hearing held on June 6, 2024; and

WHEREAS, after due consideration, the Planning Commission has made the following findings regarding said proposal:

1. The establishment, maintenance, or operation of the proposed use is in conformity with the County General Plan with regard to traffic circulations, population densities, and distribution, and other aspects of the General Plan considered by the Zoning Administrator or Planning Commission to be pertinent.

The replacements and additional equipment will allow continued operation and maintenance of the collocated wireless communications facility. The zoning of the property along with the existing use and proposed modifications is consistent with the goals, objectives, and policies of the Solano County General Plan concerning wireless facilities, including the Land Use, Resources, and Public Facilities and Services Chapters.

2. Adequate utilities, access roads, drainage, and other necessary facilities have been or are being provided.

Existing external access to the site is via Cordelia Road with internal access via an existing driveway (Ritchie Road). The site has existing electrical power and the building plans will be reviewed and approved by the Solano County Building and Safety Division before a building permit is issued. No additional utilities will be required for project implementation.

3. The subject use will not, under the circumstances of the particular case, constitute a nuisance or be detrimental to the health, safety, peace, morals, comfort or general welfare of persons residing or working in or passing through the neighborhood of such proposed use, or be detrimental or injurious to property and improvements in the neighborhood or to the general welfare of the County.

As conditioned, the proposed telecommunications facility will not constitute a nuisance to surrounding properties, nor will it be detrimental to the health, safety, or welfare of County residents. The Radio Frequency emissions report prepared for the project indicates that the facility will be in compliance applicable to the Federal Communications Rules and Regulations for RF emissions.

4. The facility complies with all applicable provisions of section 28.81 "Wireless Communications Facilities" of the Solano County Code.

The facility is allowed in the zoning district, it exhibits sufficient consistency with the surrounding environment and conforms to the height, screening, noise, parking, and setback requirements.

5. No alternative site or design is available that would allow for the issuance of a Use Permit before the Zoning Administrator for the facility.

The applicant has submitted an Alternatives Analysis which adequately explains why alternative locations were not considered, as the project is for the alteration of a preexisting structure.

- 6. The Radio Frequency (RF) Environmental Evaluation Report for the facility shows that the cumulative radio-frequency energy emitted by the facility and any near-by facilities will be consistent with FCC regulations.
- 7. The facility blends in with its existing environment and will not have significant visual impacts.

The wireless communications facility is located at the top of a small ridge with oak and other trees growing at varying intervals. The tower is not noticeably visible from the surrounding properties. New antennas and monopole shall blend in with the surroundings and will not cause an adverse visual impact along the Scenic Corridor.

8. The project is exempt from the California Environmental Quality Act (CEQA) pursuant to CEQA Guidelines Section 15301, Existing Facilities, and Section 15303, New Construction or Conversion of Small Structures. A Notice of Exemption shall be filed with the State Clearinghouse and Clerk of the Board.

The CEQA Guidelines Section 15301 (Class 1) exemption consists of the operation, repair, maintenance, permitting, leasing, licensing, or minor alteration of existing public or private structures, facilities, mechanical equipment, or topographical features, involving negligible or no expansion of existing or former use. The CEQA Guidelines Section 15303 (Class 3) exemption consists of construction and location of limited numbers of new small facilities, equipment, and structures, and installation of small new equipment and facilities in small structures.

The project consists of replacing, removing, and adding equipment to an existing tower. There is no evidence in the record that the project would result in substantial, or potentially substantial, adverse environmental changes to any of the physical conditions within the area, including land, air, water, minerals, flora, fauna, ambient noise, or objects of historic or aesthetic significance. It has been determined that the project is not in an environmentally sensitive location, is not on a hazardous waste site, will not cause substantial change in the significance of a historical resource, and will not result in damage to scenic resources within a scenic highway.

BE IT THEREFORE RESOLVED, that the Planning Commission has approved Use Permit Application No. U-24-02, subject to the following recommended conditions of approval: **ADMINISTRATIVE**

- 1. Land Use. Approval is hereby granted to Centerline LLC. The Solano County Planning Commission has considered Use Permit Application No. U-24-02 of Centerline LLC., an agent of New Cingular Wireless, to replace antennas, electrical equipment and reduce the height of the existing monopole from 20 feet 11 inches to 20 feet. The development is in accord with the application materials and development plans submitted with Use Permit Application U-24-02 on February 8, 2024, and as approved by the Solano County Planning Commission.
- 2. Permit Term. Pursuant to Section 28.81 (J) of the Wireless Ordinance, the subject use permit shall be granted for a fixed term of ten (10) years and shall expire June 6, 2034. Consideration of a new land use permit is required should the need for the wireless communication facility remain upon permit expiration.
- **3. Renewal.** The permit term may be renewed administratively by the Zoning Administrator upon verification of the permit holder's continued compliance with the findings and conditions of approval. A Land Use Renewal application shall be submitted to the Planning Services Division prior to the expiration of the permit term.
- 4. Revisions or Modifications in Land Use. No additional land uses, activities for new or expanded buildings shall be established beyond those identified on the approved development plan submitted on February 8, 2024 and detailed within the project description without prior approval of a revision, amendment, or a new use permit and subsequent environmental review.
- 5. Removal Upon Discontinuation of Use. All equipment associated with the wireless communications facility shall be removed within 90 days of discontinuation of the uses and the site shall be restored to its original pre-construction condition. The operators agree to such removal and allow the County access across private property to effect such removal. Written verification of the removal of the wireless communications facility shall be provided to the Planning Services Division within 90 days of discontinuation of use.
- 6. Security to Provide for Removal of Equipment. Prior to issuance of a building permit, the applicant or permittee shall provide a bond, cash, or other surety, to the satisfaction of the Department of Resource Management, for the removal of the facility in the event that the use is abandoned, or the use expires, or is revoked, or is otherwise terminated. The amount of security shall be based on a cost estimate provided by a contractor or other qualified professional to the satisfaction of the Director of Resource Management. If the permittee does not remove any obsolete or unused facilities as described above, the financial guarantee shall be used by the County to remove any obsolete or unused facilities and to return the site to its pre-development condition. A financial assurance must be irrevocable and not cancellable, except by the County. Each form of financial assurance must remain valid for the duration of the permit and for six months following termination, cancellation, or revocation. Any unused financial guarantee shall be returned to the applicant upon termination of the use and removal of the facility, or transfer of the lease accompanied by the financial guarantee by the new lessee or owner.

- 7. Indemnification. By acceptance of this permit, the permittee and its successors in interest agree that the County of Solano, its officers, and employees shall not be responsible for injuries to the property or persons arising from the issuance or exercise of this permit. The permittee shall defend, indemnify, and hold harmless the County of Solano, its officers, and employees from all claims, liabilities, losses, or legal actions arising from any such injuries. The permittee shall reimburse the County for all legal costs and attorney fees related to litigation based on the issuance and/or interpretation of this permit. This agreement is a covenant that runs with the land and shall be binding on all successors in the interest of the permittee.
- 8. Failure to Comply. Failure to comply with any of the conditions of approval or limitations set forth in this permit shall be cause for the revocation of the Use Permit and cessation of the permitted uses at the Permittee's expense.

GENERAL WIRELESS COMMUNICATIONS FACILITY STANDARDS

- **9. Design Consistency with the Surrounding Environment.** To the maximum extent feasible, the facility shall blend in with the predominant features of the existing natural and/or built environment. To this end, the facility shall be painted brown to match the existing, nearby vegetation.
- **10. Radio-frequency (RF) exposure.** Prior to operation of the facility, the permittee shall comply with all requirements of the Federal Communications Commission including RF signage. Signage shall be consistent with the recommended signage/compliance plan contained in the provided RF report.
- **11. Cabling**. All visible cabling between equipment and antennas shall be routed within the building wherever feasible. Cabling on the exterior of a building or monopole shall be located within cable trays painted to match. All cabling shall be performed in accordance with the NEC.
- **12. Painting and Lighting**. The facility shall be generally unlit except when authorized personnel are present at night. All facilities shall be painted brown consistent with #9 to minimize visual impact.
- **13. Noise**. The facility shall be designed to minimize noise and adhere to a maximum exterior noise level of 65 dB at the property lines.
- **14. Accessory Structures**. Enclosures and cabinets housing equipment shall meet setback and height restrictions. Such structures shall appear architecturally compatible with their surroundings and be designed to minimize their visual impact. To meet this requirement, underground vaults may be required.
- **15. Roads and Parking**. The facility shall be served by the minimum roads and parking areas necessary and shall use existing roads and parking areas whenever possible.
- **16. Provisions for Future Co-location**. The facility shall be encouraged to promote future facility and site sharing.

- **17. Underground utilities**. All on-site utility lines leading to and connecting the leased areas and equipment shelters shall be located underground.
- **18. Facility Maintenance.** All facility components including, but not limited to, tower, antennas, microwave dishes, remote radio units, equipment cabinets, and fencing shall be maintained in good condition, including ensuring the facilities are reasonably free of:
 - a. Rust and corrosion;
 - b. Chipped, faded, peeling and cracked paint;
 - c. Graffiti, bill, stickers, advertisements, litter and debris; and
 - d. Broken or misshapen structural parts
 - e. The permittee shall take such measures as may be necessary or as may be required by the County to prevent offensive noise, lighting, dust or other impacts which constitute a hazard or nuisance to surrounding properties.
 - f. The premises shall be maintained in a neat and orderly manner and kept free of accumulated debris and junk
- **19. Fire District**. The permittee shall comply with the Cordelia Fire Protection District requirements.

Environmental Health Division

20. Hazardous Materials Business Plan. The facility shall ensure that its Hazardous Materials Business Plan (CERS id #10479376) on the California Environmental Reporting System is accurate and that it is updated at least once every year.

Action Required	When	Verified by	Date
Submit Hazardous Materials Business Plan	Prior to construction and once a year after		

Radio Frequency(RF) Report

21. The permittee shall install signage with contact information (Caution 2B) at the base of the monopole to inform authorized climbers of potential conditions near the antennas, as recommended in Figure 2 within the Radiation Frequency (RF) report.

Action Required	When	Verified by	Date
RF alerting signage	Prior to Certification of Occupancy		

Building Division

22. Building Permit. The permittee shall obtain approval from the Building and Safety Division prior to construction, erection, enlargement, altering, repairing, moving, improving, removing, converting, demolishing any building or structure, fence or retaining wall regulated by the Solano County Building laws. Submit four (4) sets of plans to the Building and Safety Division for plan review and permits prior to beginning any improvements.

Action Required	When	Verified by	Date
File building permit application as necessary	Prior to construction		

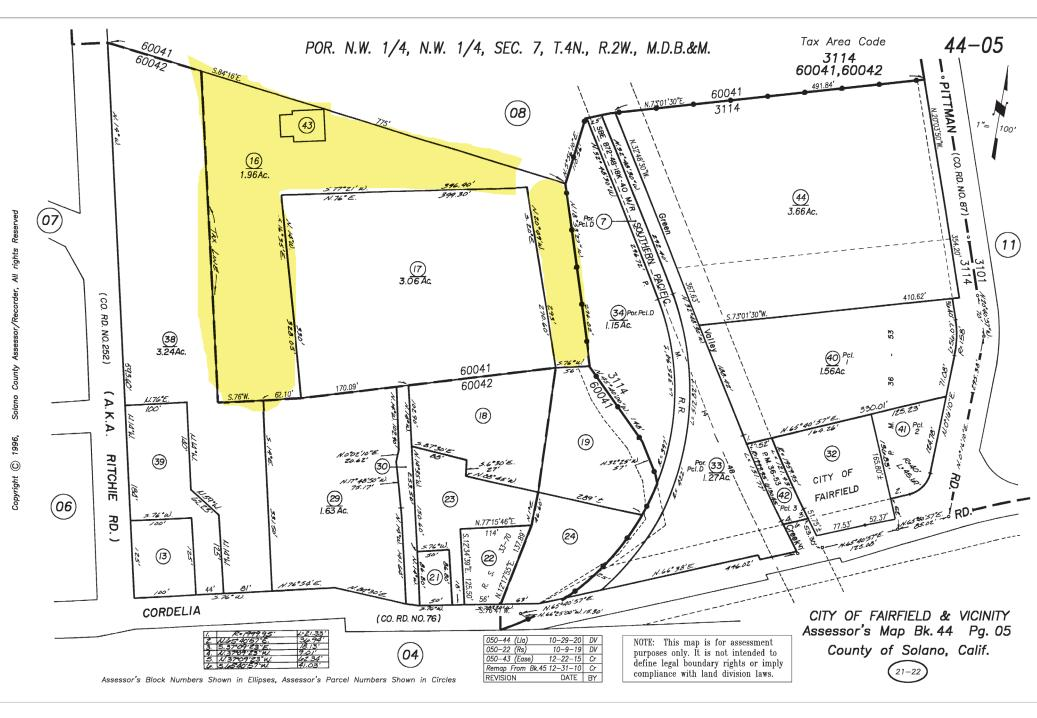
I hereby certify that the foregoing resolution was adopted at the regular meeting of the Solano County Planning Commission on June 6, 2024, by the following vote:

AYES:	Commissioners	
NOES:	Commissioners	
ABSTAIN:	Commissioners	
ABSENT:	Commissioners	

By: Paula Bauer, Chairperson Solano County Planning Commission

Attest:

By: _____ James Bezek, Secretary





U-24-02 Use Permit (APNs: 0040-050-430 &160)



340

170

City Boundary

0

This is the offical city boundary as approved by LAFCO. Project Site Parcels 40 680 1,020 Feet

Hyperlink / Web Address below to access large size ATTACHMENT file(s)

Due to file size, the following document can be accessed via the link/web address below.

D. <u>Development Plans</u>

(<u>https://solano.legistar.com/View.ashx?M=F&ID=12980993&GUID=B1A3E91C-B1F1-</u> 4951-A596-1FA73ABE30FC)




EXISTING



CCL00834 3600 Ritchie Road

> 3600 Ritchie Road Fairfield, CA 94534

> > VIEW 1



APPLICANT

AT&T Mobility 5001 Exectutive Parkway San Ramon, CA 94583

CONTACT

Centerline Communications Charles Otis 23 Mauchly, Suite 110 Irvine, CA 92618 p 805.680.5453



Completed January 30, 2024 BLUE WATER DESIGN Michelle@bluewater-design.net

Photo simulation accuracy is based on information provided to Blue Water Design by the applicant.



3600 Ritchie Road Fairfield, CA 94534

VIEW 2

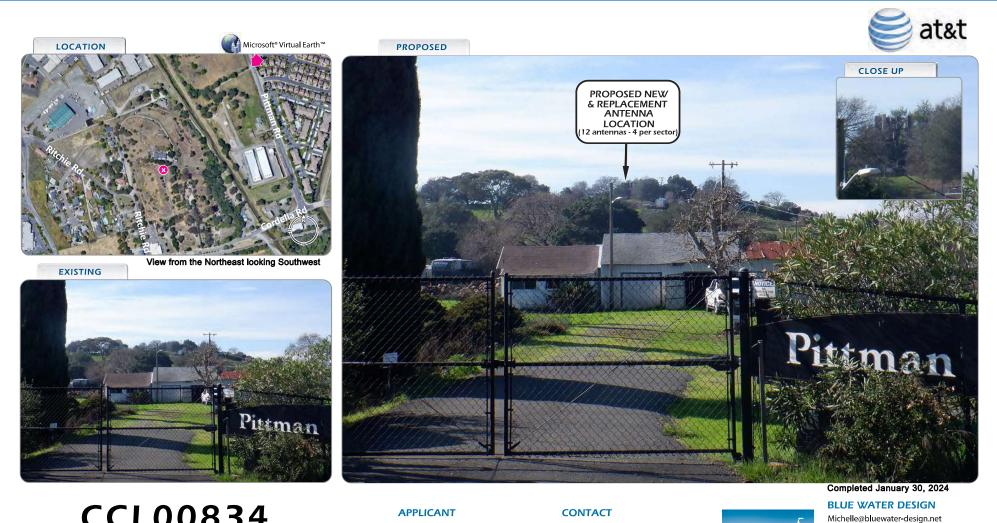
AT&T Mobility 5001 Exectutive Parkway San Ramon, CA 94583

Centerline Communications Charles Otis 23 Mauchly, Suite 110 Irvine, CA 92618 p 805.680.5453



Michelle@bluewater-design.net

Photo simulation accuracy is based on information provided to Blue Water Design by the applicant.



CCL00834 3600 Ritchie Road

3600 Ritchie Road Fairfield, CA 94534

VIEW 3

AT&T Mobility 5001 Exectutive Parkway San Ramon, CA 94583

Centerline Communications Charles Otis 23 Mauchly, Suite 110 Irvine, CA 92618 p 805.680.5453



Photo simulation accuracy is based on information provided to Blue Water Design by the applicant.



February 9, 2024

County of Solano Planning Department 675 Texas St. Ste 5500 Fairfield, CA 94533

RE: Alternative Site Analysis - AT&T Cell Site Modification - 3600 Ritchie Rd

AT&T is proposing to modify an existing telecommunication facility. Alternative site analyses are intended for use in situations where a carrier proposes to develop a new, tower-based wireless facility. In such situations it is reasonable for the County to require an applicant to justify why it is not collocating on existing monopoles or other support structure in the general vicinity. In the case at hand, AT&T is proposing to remove and replace equipment on an existing monopole. Thus, an alternative site analysis is inapplicable to current circumstances.

AT&T currently has (9) antennas installed on a 19' monopole. AT&T is proposing to remove (9) antennas and replace with (12) antennas on the existing monopole. (6) of the proposed antennas will be stacked so the antenna height will actually decrease from 20'11" to 20'. The modification to the associated will causes no visual impact and will not defeat the existing concealment.

In sum, though an alternative site analysis is inapplicable to the currently proposed project, the above demonstrates that the proposed design is not only the sole means by which AT&T can ensure the provision of state-of-the-art technology to its customers, but it is also the least intrusive alternative capable of meeting the coverage and capacity objectives.

Sincerely,

Greg Davis Zoning Specialist Centerline, LLC gdavis@clinellc.com

> 750 W Center St, Suite 301 West Bridgewater, MA 02379 781-713-4725



	Radio Frequency Er	missions Compliance	Report For
Site Name:	Cordelia	Site Structure Type:	Monopole
Address:	3600 Ritchie Road	Latitude:	38.213245
	Fairfield, CA 94534	Longitude:	-122.132779
Report Date:	November 29, 2023	Project:	Modification

Compliance Statement

Based on information provided by J5 Infrastructure Partners, LLC and predictive modeling, the Cordelia installation proposed by will be compliant with Radiofrequency Radiation Exposure Limits of 47 C.F.R. §§ 1.1307(b)(3) and 1.1310. RF alerting signage at the base of the Monopole and restricting access to authorized climbers that have completed RF safety training is required for Occupational environment compliance. The proposed operation will not expose members of the General Public to hazardous levels of RF energy at ground level or in adjacent structures.

Certification

I, David C. Cotton, Jr., am the reviewer and approver of this report and am fully aware of and familiar with the Rules and Regulations of both the Federal Communications Commissions (FCC) and the Occupational Safety and Health Administration (OSHA) with regard to Human Exposure to Radio Frequency Radiation, specifically in accordance with FCC's OET Bulletin 65. I have reviewed this Radio Frequency Exposure Assessment report and believe it to be both true and accurate to the best of my knowledge.



General Summary

The compliance framework is derived from the Federal Communications Commission (FCC) Rules and Regulations for preventing human exposure in excess of the applicable Maximum Permissible Exposure ("MPE") limits. At any location at this site, the power density resulting from each transmitter may be expressed as a percentage of the frequency-specific limits and added to determine if 100% of the exposure limit has been exceeded. The FCC Rules define two tiers of permissible exposure differentiated by the situation in which the exposure takes place and/or the status of the individuals who are subject to exposure. General Population / Uncontrolled exposure limits apply to those situations in which persons may not be aware of the presence of electromagnetic energy, where exposure is not employment-related, or where persons cannot exercise control over their exposure. Occupational / Controlled exposure limits apply to situations in which persons are exposed as a consequence of their employment, have been made fully aware of the potential for exposure, and can exercise control over their exposure. Based on the criteria for these classifications, the FCC General Population limit is considered to be a level that is safe for continuous exposure time. The FCC General Population limit is 5 times more restrictive than the Occupational limits.

In situations where the predicted MPE exceeds the General Population threshold in an accessible area as a result of emissions from multiple transmitters, FCC licensees that contribute greater than 5% of the aggregate MPE share responsibility for mitigation.

	Limits for General Populat	ion/ Uncontrolled Exposure	Limits for Occupational/ Controlled Exposure						
Frequency (MHz)	Power Density (mW/cm²)	Averaging Time (minutes)	Power Density (mW/cm ²)	Averaging Time (minutes)					
30-300	0.2	30	1	6					
300-1500	f/1500	30	f/300	6					
1500-100,000	1.0	30	5.0	6					

Table	1:	FCC	Limits
-------	----	-----	--------

f=Frequency (MHz)

Based on the computational guidelines set forth in FCC OET Bulletin 65, Waterford Consultants, LLC has developed software to predict the overall Maximum Permissible Exposure possible at any location given the spatial orientation and operating parameters of multiple RF sources. The power density in the Far Field of an RF source is specified by OET-65 Equation 5 as follows:

$$S = \frac{EIRP}{4 \cdot \pi \cdot R^2} (\text{mW/cm}^2)$$

where EIRP is the Effective Radiated Power relative to an isotropic antenna and R is the distance between the antenna and point of study. Additionally, consideration is given to the manufacturers' horizontal and vertical antenna patterns as well as radiation reflection. At any location, the predicted power density in the Far Field is the spatial average of points within a 0 to 6-foot vertical profile that a person would occupy. Near field power density is based on OET-65 Equation 20 stated as

$$S = \left(\frac{180}{\theta_{BW}}\right) \cdot \frac{100 \cdot P_{in}}{\pi \cdot R \cdot h} \text{ (mW/cm}^2)$$

where P_{in} is the power input to the antenna, θ_{BW} is the horizontal pattern beamwidth and h is the aperture length.

Some antennas employ beamforming technology where RF energy allocated to each customer device is dynamically directed toward their location. In the analysis presented herein, predicted exposure levels are based on all beams at full utilization (i.e. full power) simultaneously focused in any direction. As this condition is unlikely to occur, the actual power density levels at ground and at adjacent structures are expected to be less that the levels reported below. These theoretical results represent maximum-case predictions as all RF emitters are assumed to be operating at 100% duty cycle.

Analysis

proposes the following installation at this location:

- REMOVE (9) EXISTING PANEL ANTENNAS, TYP. 3 PER SECTOR.
- REMOVE (3) EXISTING RRUS 4478 B5, TYP. 1 PER SECTOR.
- INSTALL (12) NEW PANEL ANTENNAS, TYP. 4 PER SECTOR.
- INSTALL (3) NEW RRUS 4449 B5/B12, TYP. 1 PER SECTOR.

The antennas will be mounted on a 19-foot Monopole with centerlines 15.33, 17, and 18.66 feet above ground level. Proposed antenna operating parameters are listed in Appendix A. Other appurtenances such as GPS antennas, RRUs and hybrid cable below the antennas are not sources of RF emissions. Panel antennas have been installed at this site by other wireless operators. Operating parameters for these antennas considered in this analysis are also listed in Appendix A.




Figure 1: Antenna Locations

Power density decreases significantly with distance from any antenna. The panel-type antennas to be employed at this site are highly directional by design and the orientation in azimuth and mounting elevation, as documented, serves to reduce the potential to exceed MPE limits at any location other than directly in front of the antennas. For accessible areas at ground level, the maximum predicted power density level resulting from all operations is 94.9271% of the FCC General Population limits. There are no apparent inhabited

buildings or accessible structures in the immediate area as depicted in Figure 1.1 The proposed operation will not expose members of the General Public to hazardous levels of RF energy at ground level or in adjacent structures.

Waterford Consultants, LLC recommends posting RF alerting signage with contact information (Caution 2B) at the base of the Monopole to inform authorized climbers of potential conditions near the antennas. These recommendations are depicted in Figure 2.






Figure 2: Mitigation Recommendations

7430 New Technology Way, Suite 150 Frederick, Maryland 21703 (703) 596-1022 Phone www.waterfordconsultants.com

Page 5

.20.203
Ξ
Modification
Т
Cordelia

Rad Center	(ft):	17	17	17	18.66	15.33	17	17	17	17	17	17	17	18.66	15.33	17	17	17	17	17	17	17	18.66	15.33	17	17	17	17
EIRP	:(M)	2066	9583	4133	19686	39372	4229	4528	6279	6673	2066	9583	4133	9866	19733	4229	4528	6279	6673	2066	9583	4133	9866	19733	4229	4528	6279	6673
ERP	:(M)	1260	5841	2519	11999	23999	2578	2760	4010	4068	1260	5841	2519	6014	12028	2578	2760	4010	4068	1260	5841	2519	6014	12028	2578	2760	4010	4068
Gain	(dBd):	11.9711	15.624	11.9711	23.45	23.45	12.0716	12.3679	15.2398	16.0935	11.9711	15.624	11.9711	23.45	23.45	12.0716	12.3679	15.2398	16.0935	11.9711	15.624	11.9711	23.45	23.45	12.0716	12.3679	15.2398	16.0935
Loss	(dB):	0	0	0	0	0	0	0	0	0	0	0	0	з	З	0	0	0	0	0	0	0	з	ო	0	0	0	0
	Channels:	2	4	4	~	1	4	4	4	4	2	4	4	-	-	4	4	4	4	2	4	4	-	-	4	4	4	4
ТРО	:(M)	40	40	40	54.2	108.4	40	40	30	25	40	40	40	54.2	108.4	40	40	30	25	40	40	40	54.2	108.4	40	40	30	25
Length	(ft):	9	9	9	2.4	2.8	9	9	9	9	9	9	9	2.4	2.8	9	9	9	9	9	9	9	2.4	2.8	9	9	9	9
H BW	(deg):	99	61	99	13	11.7	20	64	65	56	99	61	99	13	11.7	20	64	65	56	66	61	99	13	11.7	20	64	65	56
Mech DT	(deg):	0	0	0	0	0	0	0	0	0	0	0	0	0	0	0	0	0	0	0	0	0	0	0	0	0	0	0
Mech Az	(deg):	30	30	30	30	30	30	30	30	30	270	270	270	270	270	270	270	270	270	170	170	170	170	170	170	170	170	170
	Band (MHz):	700	2100	700	3500	3700	700	850	1900	2300	700	2100	700	3500	3700	700	850	1900	2300	700	2100	700	3500	3700	700	850	1900	2300
	Pattern:	QD6616-7 V1 02DT	QD6616-7 V1 00DT	QD6616-7 V1 02DT	SON_AIR6419 TB 05.17.22 3500 AT&T	SON_AIR6449 NR TB 05.17.22 3700 AT&T	QD6612-3D V1 02DT	QD6612-3D V1 02DT	QD6612-3D V1 00DT	QD6612-3D V1 00DT	QD6616-7 V1 02DT	QD6616-7 V1 00DT	QD6616-7 V1 02DT	SON_AIR6419 TB 05.17.22 3500 AT&T	SON_AIR6449 NR TB 05.17.22 3700 AT&T	QD6612-3D V1 02DT	QD6612-3D V1 02DT	QD6612-3D V1 00DT	QD6612-3D V1 00DT	QD6616-7 V1 02DT	QD6616-7 V1 00DT	QD6616-7 V1 02DT	SON_AIR6419 TB 05.17.22 3500 AT&T	SON_AIR6449 NR TB 05.17.22 3700 AT&T	QD6612-3D V1 02DT	QD6612-3D V1 02DT	QD6612-3D V1 00DT	QD6612-3D V1 00DT
	Manufacturer	QUINTEL	QUINTEL	QUINTEL	Ericsson	Ericsson	QUINTEL	QUINTEL	QUINTEL	QUINTEL	QUINTEL	QUINTEL	QUINTEL	Ericsson	Ericsson	QUINTEL	QUINTEL	QUINTEL	QUINTEL	QUINTEL	QUINTEL	QUINTEL	Ericsson	Ericsson	QUINTEL	QUINTEL	QUINTEL	QUINTEL
	Carrier:	AT&T	AT&T	AT&T	AT&T	AT&T	AT&T	AT&T	AT&T	AT&T	AT&T	AT&T	AT&T	AT&T	AT&T	AT&T	AT&T	AT&T	AT&T	AT&T	AT&T	AT&T	AT&T	AT&T	AT&T	AT&T	AT&T	AT&T
	Antenna #:	-	~	-	2	3	4	4	4	4	5	5	5	9	7	ω	ω	8	ø	6	6	б	10	11	12	12	12	12

Appendix A: Operating Parameters Considered in this Analysis

Page 6



February 9, 2024

Project Description: 3600 Ritchie Rd

MODIFICATION TO AN UNMANNED TELECOMMUNICATIONS FACILITY, CONSISTING OF THE FOLLOWING:

ANTENNA LOCATION:

- REMOVE (9) EXISTING PANEL ANTENNAS, TYP. 3 PER SECTOR
- · REMOVE (6) EXISTING TMAs, TYP. 2 PER SECTOR
- REMOVE (3) EXISTING RRUS 4478 B5, TYP. 1 PER SECTOR
- · INSTALL (12) NEW PANEL ANTENNAS, TYP. 4 PER SECTOR
- · INSTALL (3) NEW RRUS 4449 B5/B12, TYP. 1 PER SECTOR
- · INSTALL (2) NEW DC9 SQUID ON MONOPOLE
- · INSTALL (5) NEW #6 AWG DC POWER TRUNK ON MONOPOLE
- · INSTALL (2) NEW FIBER TRUNK
- · INSTALL (1) WCS FILTER (WCS-IMFQ-AMT-43) FOR SECTOR C, POS.2

EQUIPMENT LOCATION:

- REMOVE (3) EXISTING RRUS 11 B12, TYP. 1 PER SECTOR
- · REMOVE (1) EXISTING UMTS CABINET NEAR DOOR
- · INSTALL (3) NEW RRUS 4449 B5/B12, TYP. 1 PER SECTOR
- · INSTALL (4) NEW RECTIFIERS IN EXISTING DC POWER PLANT
- · INSTALL (2) NEW 2P CIRCUIT BREAKERS IN EXISTING AC PANEL
- \cdot INSTALL (1) NEW RELAY RACK AND MIGRATE ALL DC12 TO IT
- · INSTALL (1) NEW DC12-RM IN NEW RELAY RACK
- · INSTALL (1) NEW 6648 BBU IN EXISTING RACK

750 W Center St, Suite 301 West Bridgewater, MA 02379 781-713-4725

Planner Project Description Summary:

REMOVE (currently existing equipment that will be removed and not replaced) 6x TMAs typ. 2 per sector 1x UMTS cabinet near the door

REPLACE 9x with 12x panel antennas, typ. 4 per sector 3x RRU's: (4478 B5, typ.1 per sector) with (4449 B5/B12, typ. 1 per sector)

ADD (equipment does not currently exist on the structure) 2x DC9 squid on monopole 5x #6 AWG DC power trunk on monopole 2x Fiber trunk 1x WCS filter (WCS-IMFQ-AMT-43)for sector C, pos. 2 4x rectifiers in existing DC power plant 2x 2p circuit breakers in AC panel 1x Relay rack and migrate all DC12 to it 1x DC12-RM in new relay rack 1x 6648 BBU in existing rack

Attachment I File #PC 24-014

JAMES BEZEK Director (707) 784-6765

ALLAN CALDER Planning Services Manager (707) 784-6765





Planning Services Division

675 Texas Street, Suite 5500 Fairfield, CA 94533-6342 (707) 784-6765 Fax (707) 784-4805

Planning@solanocounty.com

www.solanocounty.com

April 11th, 2024

Mr. Greg Davis 23 Mauchly Ste 110 Irvine, CA 92618

Via email: gdavis@clinellc.com

RE: Application No. U-24-02, to modify a previously permitted (U-12-10) unmanned telecommunications facility (APN: 0044-050-160 & 430).

Dear Mr. Davis,

On February 8th, 2024, this department received the Use Permit application (U-24-02) to modify a previously permitted (U-12-10) unmanned telecommunications facility. The parcel is located at 3600 Ritchie Road within the Rural Residential 2.5-acre minimum zoning district (RR-2.5).

The application was reviewed by the Development Review Committee on March 13th, 2024 and based on comments received from Planning Division staff and other applicable agencies, your application is considered complete in accordance with Section 65943 of the Government Code.

The project is subject to the California Environmental Quality Act and qualifies for a class two Categorical Exemption 15302: Replacement or Reconstruction; therefore, no further environmental review is required.

The next step will be preparing the conditions of approval, staff report, and public hearing notice for the Planning Commission to take action. I am working towards scheduling the application for a Planning Commission hearing, which will tentatively take place on June 6, 2024.

On April 9, 2024, the Board of Supervisors, adopted a Good Neighbor Policy that *strongly recommends* project proponents engage with the community to increase transparency and public dialogue prior to the formal public hearing process. Although additional outreach is not a requirement, the Planning Services Division *strongly recommends* that New Cingular Wireless reach out to property owners within ½ mile of the property.

Outreach methods may include community meetings, a project website, flyers or fact sheets. If you choose to develop a public website, it should be done in conjunction with other direct outreach methods to ensure public awareness. Outreach materials shall describe the proposed project, location, development plans, timeline of the project, and applicant contact information. It is the applicant's responsibility to bear the costs of the additional outreach, and the applicant shall not NI ALLAN CALDER EDMOND STRICKLAND SARAH PAPPAKOSTAS MATT TUGGLE MATTHEW HARDY CHRIS DRAKE MIS

SAEED IRAVANI Building Official Building & Safety
 ALLAN CALDER
 EDMOND STRICKLAND

 Program Manager
 Manager

 Planning Services
 Environmental Health

SARAH PAPPAKOSTAS Administrative Services Manager Administrative Services MATT TUGGLE Engineering Manager Public Works Engineering MATTHEW HARDY Operations Manager Public Works Operations

Parks Services

Manager

Parks

MISTY KALTREIDER Water & Natural Resources Program Manager include the County logo or County point of contact on any outreach materials. Following outreach efforts, applicants are encouraged to submit a Good Neighbor Report which contains information about the property owners contacted, a summary of issues raised, and responses to any public concerns. A list of property owners, a map and their contact information within ½ mile of the site, consistent with the adopted Good Neighbor Policy, are attached for your convenience.

If you choose to conduct additional outreach pursuant to the Good Neighbor Policy, please inform me as soon as possible so Planning staff is aware and to avoid delays in processing. Planning staff requests the opportunity to review of the draft flyer or other outreach materials at least three (3) business days prior to mail out. In addition, Planning staff requests that the Good Neighbor Report be provided three (3) weeks prior to the public hearing for incorporation into the staff report for Planning Commission consideration.

A copy of the adopted Good Neighbor Policy is attached and please refer to the policy for further details.

I will keep you posted on the progress and if you have any questions or would like to meet and discuss this project review, please feel free to contact me at (707) 784-3112 or apipkin@solanocounty.com

Sincerely, apigel Inplan

Abigail Pipkin Assistant Planner

Attachments:

½ mile radius address list½ mile radius mapAdopted Good Neighbor Policy

RESOLUTION NO. 2024-37

RESOLUTION OF THE SOLANO COUNTY BOARD OF SUPERVISORS APPROVING A GOOD NEIGHBOR POLICY TO BE STRONGLY RECOMMENDED TO BE FOLLOWED FOR VARIOUS CATEGORIES OF LAND USE ENTITLEMENT APPLICATIONS IN THE UNINCORPORATED AREA OF SOLANO COUNTY

Whereas, on December 12, 2023, the Board of Supervisors discussed the merits of developing a "Good Neighbor Policy" and authorized a commitment of staff time to draft a policy and return to the Board of Supervisors for consideration and possible adoption; and

Whereas, the Board discussed the benefits of early community outreach relative to community education on land use proposals and increased dialogue between applicants and the community; and

Whereas, the Board also weighed the legal and procedural ramifications of such a policy and how it would be implemented; and

Whereas, the Board discussed that the potential costs of implementing the "Good Neighbor Policy", including securing meeting facilities, providing meeting notices/flyers, preparation of a website, and completing a "Good Neighbor Policy" Outreach Report will be borne by the applicant; and

Whereas, on March 26, 2024, the Board considered and discussed the proposed "Good Neighbor Policy" and provided direction to staff to return to the Board with additional modifications to the policy; and

Whereas, on April 09, 2024, the Board further considered the "Good Neighbor Policy" and determined that it is a desirable part of the planning entitlement and development process.

Resolved, that the Solano County Board of Supervisors approves the "Good Neighbor Policy", attached as Exhibit A, for use for certain development projects in the unincorporated area of Solano County.

Passed and adopted by the Solano County Board of Supervisors at its regular meeting on April 09, 2024, by the following vote:

None

None

AYES: SUPERVISORS

Hannigan, Brown, Williams, Vasquez, and Chair Mashburn

NOES: SUPERVISORS

EXCUSED: SUPERVISORS

MITCH H. MASHBURN, Chair Solano County Board of Supervisors

ATTEST: BILL EMLEN, Clerk Solano County Board of Supervisors

Bv: Alicia Draves, Chief Deputy

EXHIBIT A Good Neighbor Policy (GNP)

The Good Neighbor Policy (GNP) reflects the County of Solano's commitment to assisting applicants to move proposed land use applications through the planning entitlement process as efficiently as possible. It has been staff's experience that early community outreach conducted in the initial stages of application review, including informational meetings, distributing materials, and open dialogue with neighbors and the community at large, can provide additional clarity to community stakeholders on the scope and nature of a proposed project. It can also be informational to an applicant on possible changes that would address issues identified as a result of any outreach.

Community involvement is a priority for the Planning Commission (PC) and County Board of Supervisors (BOS). Therefore, as an application proceeds through the formal review process, staff will convey the nature of outreach conducted by the applicant pursuant to this policy.

Applicability of the GNP:

The GNP applies to any application where neighbors and the community at large will benefit from knowledge of the development project. The types of projects listed below are a representative sample of those that have historically generated the most community concern and questions, and have benefited from early public outreach:

- Wireless towers in a residential zoning district
- Major subdivision projects (5 or more lots)
- Large special event facilities
- Specific Plans, Policy Plan Overlays and Strategic Plans
- Battery Energy Storage System Facilities
- Public stables with or without horse shows
- Rezoning or General Plan Amendments of properties
- Large wineries and
- Hotels or resort hotels

The GNP also applies to amendments to previously approved projects where, based on the nature and scope of the request, neighbors and the community at large will benefit from knowledge of the amendment. It may also be utilized for other application types depending on the circumstances and staff will discuss the benefits of community outreach for every project regardless of the size or scope of proposed projects.

Who will benefit from the GNP:

- Applicants, by streamlining their planning entitlement process.
- Neighbors, who will learn of potential neighborhood projects and related potential impacts and can provide timely input to the applicant.
- Hearing bodies, who will receive reporting of outreach efforts and therefore not be a sounding board for issues that could have been resolved prior to hearing.
- Contractors doing business in the County, who will know of public outreach expectations.
- The seven incorporated Solano County cities, who will know of the County's GNP process.

How an applicant will know the GNP applies, timing, and what level of outreach is recommended:

During the initial review of a land use application and within one (1) week, the Director of Resource Management or designee will convey to the applicant the level of recommended community outreach pursuant to the GNP.

Applicants are strongly recommended to follow the GNP <u>after the application is deemed "complete"</u> by the Department of Resource Management and <u>prior to the project being brought to a public hearing</u>.¹ A "complete" application satisfies the County requirements to continue project analysis and is ready for public input. Special circumstances may need to be further defined and presented to the public – such as the scope, land use proposals of the project, and potential impacts to the environment, traffic, human health, social justice, etc. The County strongly recommends that the applicant/property owner(s) conduct at least one community meeting.

It is the applicant's responsibility to pay for the reasonable costs of conducting community meeting(s) and other outreach pursuant to the GNP, including the meeting facility, mailing notices, website and preparation of the **Good Neighbor Policy Outreach Report (GNR)**. The applicant/property owner is expected to submit a GNR after the community meeting to demonstrate the extent of outreach conducted and any changes to the project as a result of the process. Additional information on public outreach methods and recommended procedures is provided below.

Projects served by private roads:

Private roads are typically owned and maintained by adjacent property owners. If your project requires access via a shared roadway, it is <u>recommended</u> that you contact impacted property owners in advance of submitting a formal application. Planning staff encourages early contact with the involved property owners who utilize the private road for them to understand the possible implications of the project; thus, expediting the planning entitlement process. Projects depending on private road access may cause impacts to the shared road and will require the consent of all property owners to widen, improve, or continuously maintain the private road.

Good Neighbor Policy Procedures (after receiving initial plan comments from County staff):

It is <u>recommended</u> that applicants reach out to their District Supervisor's office to notify them of their project prior to public outreach. Once the Supervisor's office is briefed, the applicant can send flyers, factsheets and/or create a project website and/or host initial public meetings with neighbors. Flyers and factsheets can be sent to properties in the vicinity of a proposed project in advance of or in conjunction with a community outreach meeting. A project website may also be established by the applicant as part of the GNP but should be done in combination with other direct outreach methods. Although various methods of outreach are permissible, in-person meetings have traditionally been most successful in collecting meaningful public feedback. All outreach conducted pursuant to the GNP is expected to take place prior to bringing the project forward to any formal public hearing required for a planning entitlement.

Public meetings/open houses should be held at times of maximum participation (i.e. after work or Saturdays) and should avoid holidays/common travel periods.

Neighborhood notification in the form of flyers or fact sheets <u>should be reviewed by County Planning staff prior</u> to <u>distribution</u>. The flyer, fact sheet, or website shall not include County Logo or County staff contact information. At a minimum, the flyer, fact sheet, or website should include the following information to assist the public in understanding your project:

- For mailings: An envelope with clear markings such as "Potential Project in Your Area";
- Project site map with notice radius identified;
- Proposed development plans;
- Applicant contact information;
- Projected timeline of the project; and
- Project website, if any, and opportunity to provide feedback by email or online form to the applicant.

¹ Please note that a determination by the Department of Resource Management that an application is "complete" is neither approval nor denial of the application, nor does it imply completion of Good Neighbor Policy Outreach will result in final project approval.

The applicant will need to prepare and provide project information to nearby property owners and residents. County Planning staff may suggest engaging a larger area or specific interested parties such as the nearby Homeowners Association on a case-by-case basis depending on the planning entitlement requested. The following table summarizes recommended notice and outreach pursuant to the GNP:

Zone District	Notice Radius*	Type of Outreach Materials
 Agricultural (A) or Rural Residential (RR) zone district Major Subdivision (5 or more lots) without zone changes All other zone districts 	Notify owners within ½ mile of the property	Flyers and fact sheets complete with proposed project information and applicant contact information (prepared and distributed by the applicant). Public meeting and GNR completion are strongly recommended prior to public hearing.

* County Planning staff can provide the list of property owners from the latest assessment roll, and a map of the surrounding property owners. Please request this data early of County staff in your outreach process for timely results.

Good Neighbor Report (GNR) – Summarizing results of community involvement outreach effort:

It is recommended that the applicant/property owner submit a GNR review after the community meeting or meetings depending upon the circumstances. The GNR submitted to County staff should detail the key results of the public involvement meeting and other input that has been received. A typical GNR would include the details of the meetings, meeting agenda, photos, meeting minutes summarizing comments received, key issues, and a list of participants. Additionally, audio or video recordings could be provided (upon community participant approval to be recorded).

Example of a community outreach meeting sign-in sheet:

Name (printed)	Signature	Address	Renter or Owner	Date	Have no objections	Have objections (Please state briefly)	Have no comment
		\mathbb{N}					
		7		T			
				1	7		
			F1_				

It is recommended that the GNR include the following information and be submitted to County Planning staff prior to bringing your project to the PC or BOS hearing:

- 1. Applicant's contact information.
- Documentation of the Property Owners contacted Assessor Parcel Numbers (APN), address, and method(s) of communication such as face-to-face interviews, mailers, or both. Flyers or fact sheets mailed by the United States Postal Service using a Certificate of Mailing (Form 3788), or another form of registered mail with proof of mailing, provided to staff.
- 3. Comments or Concerns organized by Property Owners Name, APNs, address, date mailed out, date comments received, and email addresses, if any. The GNR shall clearly include and state the issues raised by the property owners and the actions taken to address the concerns.

Additional Good Neighbor recommendations during the planning application process or after submitting a land use application:

The level of outreach is dependent on the complexity of the project and may involve conducting additional community outreach meetings.

Typical timeline of action by applicant:

		Application not yet deemed "Complete" and Initial Application Comments are received from County staff	Application is "Complete" and Prior to PC or BOS hearing	Public Hearing (PC or BOS)
Applicant's typical process for Community Involvement	Applicant submits application to Planning Services Division	It is <u>recommended</u> that applicants reach out to their District Supervisor's District Representatives to notify the office of a project prior to conducting outreach. Once the Supervisor's office is briefed, applicant may send flyers, factsheets, and/or create a project website and/or host initial public meeting(s) with neighbors. Neighbors on private roads are <u>strongly recommended</u> to be contacted.	Applicant is <u>recommended</u> to host public meeting with neighbors and provide GNR to County staff prior to project being heard by hearing body.	County planning staff will bring forward staff report to hearing body formulating input of community outreach, per GNR.

For more information:

Contact County Planning Services Division staff for guidance regarding the recommended level of community engagement to be held during the planning application process. Email <u>Planning@solanocounty.com</u> or phone 707-784-6765 and request to speak to the Planner on Duty.

PARCELID usecode us assessee addr1	addr2 addr3_city	addr3_stat-addrzip
46330090 6100/MAR: DISCOVER	4061 PORT CONCORD	CA 94520
1.8E+08 4000/VAC/ STORAGE F	1615 BON/ WALNUT C	CA 94597
1.8E+08 4449/MISC MORALES /	748 HYDR# VACAVILLE	CA 95687
1.8E+08 4449/MISC DEIGHTON	550 LORI D BENICIA	CA 94510
1.8E+08 4449/MISC RODERICK	2415 SAN FSAN PABLC	CA 94805
1.8E+08 4449/MISC RODERICK	2415 SAN FSAN PABLC	CA 94805
1.8E+08 4449/MISC AMOROSO	1644 GLEN FAIRFIELD	CA 94533
1.8E+08 4449/MISC GARCIA JO	792 JACK L VALLEJO	CA 94589
1.8E+08 4449/MISC NGO THAN	837 WORLI SUISUN CI	CA 94585
1.8E+08 9100/COM BAZAR RAN	469 LOPES FAIRFIELD	CA 94534
1.8E+08 4444/WAR PALANG KI	317 ROCKL VACAVILLE	CA 95687
1.8E+08 4449/MISC KIEU TRUN	1030 TANA FAIRFIELD	CA 94533
1.8E+08 4449/MISC HOLMAN H	2180 LAVE RIO VISTA	CA 94571
1.8E+08 4449/MISC REYFF RAY	1488 ABRA SANTA ROS	CA 95401
1.8E+08 4449/MISC REYFF RAY	1488 ABRA SANTA ROS	CA 95401
1.8E+08 4449/MISC LINDSTROI	461 DEER (VACAVILLE	CA 95687
1.8E+08 9700/TAXA 1832 B LLC	540 W MOI VACAVILLE	CA 94568
46330020 6400/RAN(MILES TEG	3871 QUAF FAIRFIELD	CA 94533
46330100 6100/MAR: PAOLI RAN	2162 BRID(FAIRFIELD	CA 94534
1.8E+08 4443/LIGH KENT ANN!	3299 MUS1 FAIRFIELD	CA 94533
46330040 9800/GOVI CALIFORNI CO STATE (P O BOX 10 SACRAMEN	CA 95805
1.8E+08 9800/GOV KENT ANN	3299 MUS1FAIRFIELD	CA 94533
1.8E+08 4443/LIGH WBM HOLI	2601 LYON SAN FRAN(CA 94123
1.8E+08 4400/MAN BIOMERICS	595 S RIVE LOGAN	UT 84321
1.8E+08 4449/MISC GONZALEZ	1372 RENE FAIRFIELD	CA 94533
44022100 9700/TAXA SQUILLACI	2132 BRID(FAIRFIELD	CA 94534
44010100 6463/RAN(CABRAL FF	1710 SILVE NAPA	CA 94558
46330130 1012/RUR/ SEECON FLATTN KATH	4021 PORT CONCORD	CA 94520
44022090 1100/VAC/ YOUNG GR	2433 18TH EUREKA	CA 95501
44030030 1012/RUR/ MILES TEG	3871 QUAF FAIRFIELD	CA 94533
46330030 6100/MAR PAOLI RAN	2162 BRID(FAIRFIELD	CA 94534
44030020 6400/RAN(PAOLI RAN	216 BRIDG FAIRFIELD	CA 94534
1.8E+08 4449/MISC HANSEN P/	177 PINE H RIO VISTA	CA 94571
1.8E+08 9800/GOV MOLANO B	649 RUBIEI RIO VISTA	CA 94571
44010160 1012/RUR/ RILEY DAN	1511 SYCA HERCULES	CA 94547
1.8E+08 9800/GOVISOUTHERN	ONE MARK SAN FRAN(CA 94105
44010040 1000/SING CABALLER	3596 RITCI FAIRFIELD	CA 94534
1.8E+08 9800/GOVIWORSHAM	960 SAINT / RIO VISTA	CA 94571
44010050 1012/RUR/ HONEYCU	2104 BRID(FAIRFIELD	CA 49534
44030080 4400/MAN SHEDDEN	2744 SEMII FAIRFIELD	CA 94534
44010060 1000/SING BECHTLE K	2110 BRID(FAIRFIELD	CA 94534
44022120 1000/SING GUYAN ALE	2172 BRID(FAIRFIELD	CA 94534
44022060 1000/SING LYNSKEY A	2164 BRID(FAIRFIELD	CA 94534

44022110 9	9700/TAXA	MILES TEG		3871 QL	JAF FAIRFIELD	CA	ę	94533
44030090	1100/VAC/	GUYAN ALE		2172 BR	ID FAIRFIELD	CA	ç	94534
44010180	1000/SING	CABALLER		3596 RI1	TCH FAIRFIELD	CA	ę	94534
44010170	1011/CUS	LAZZAREVI		2116 BR	ID FAIRFIELD	CA	ę	94534
44030100 9	9700/TAXA	GUYAN ALE		2172 BR	ID FAIRFIELD	CA	ę	94534
44010190	1000/SING	NOLEN RIC		233 LAW	/REFAIRFIELD	CA	ę	94533
44022010	1000/SING	SQUILLACI		2132 BR	ID FAIRFIELD	CA	ç	94534
44022040	1100/VAC/	LORD JOHI		2168 PA	TT(NAPA	CA	ę	94559
44022020	1000/SING	HARPER AL		2138 BR	ID FAIRFIELD	CA	ę	94534
44022030	1000/SING	PINKHAM S		2146 BR	ID FAIRFIELD	CA	ę	94534
44022070	1000/SING	COLLINS C		2166 BR	ID FAIRFIELD	CA	ę	94534
44010200 9	9800/GOVI	SOUTHERN		1 MARKE	ET (SAN FRANC	CA	ç	94101
1.8E+08	1000/SING	ORNELA LL		1099 ES	SE RICHMONI	CA	ę	94801
44022080	1000/SING	GUYAN ALE		2172 BR	ID FAIRFIELD	CA	ç	94534
1.8E+08 4	4000/VAC/	JOHNSON		840-A L0	OVIVACAVILLE	CA	ç	95688
44021060	1000/SING	MENDOZA		2137 BR	ID FAIRFIELD	CA	9453	84-1625
1.8E+08	1000/SING	LARSON C		3998 BU	ILL FAIRFIELD	CA	ę	94533
1.8E+08 4	4400/MAN	HAHN INVE		1537 AT	LA: NAPA	CA	ę	94558
44022130 9	9700/TAXA	GUYAN ALE		2172 BR	ID FAIRFIELD	CA	ę	94534
44021070	1000/SING	URRUTIA JE		2145 BR	ID FAIRFIELD	CA	ę	94534
44021020	1000/SING	STACY MIC		2151 BR	ID FAIRFIELD	CA	ę	94534
44021030	1000/SING	LINDSAY M		2159 BR	ID FAIRFIELD	CA	ę	94534
44021040	1000/SING	GARTLEY R	C/O DEBR/	2165 BR	ID FAIRFIELD	CA	ę	94534
1.8E+08 4	4000/VAC/	HAHN INVE		1537 AT	LA: NAPA	CA	ę	94558
1.8E+08 §	9800/GOVI	FEATHERS ⁻		2224 SA	NT FAIRFIELD	CA	ę	94533
44021050 9	9800/GOVI	SOLANO C	CO GENER	675 TEX	AS FAIRFIELD	CA	ę	94533
44060260	1116/VAC/	OBRIEN BC		5090 CE	INT FAIRFIELD	CA	ę	94534
44060120	1100/VAC/	2097 & 212	CO JOE DE	4384 ED	INFAIRFIELD	CA	9453	84-9454
44060110	1116/VAC/	2097 & 212	CO JOE DE	4384 ED	INFAIRFIELD	CA	9453	84-9454
44021080 9	9800/GOVI	UNION PAC	PROPERTY	1400 DC	OU(OMAHA	NE	6817	'9-1640
44060100	1000/SING	ARGUETA F		2101 CC	DRI FAIRFIELD	CA	ę	94534
44060180	1000/SING	2097 & 212	CO JOE DE	4384 ED	INFAIRFIELD	CA	9453	84-9454
46330060 (6100/MAR	ANDERSON		111 JEN	NIF ALAMO	CA	ę	94507
44040100 0	6100/MAR	GUYAN ALE		2172 BR	ID FAIRFIELD	CA	ę	94534
44060050	1100/VAC/	NICHOLSO		3599 RI1	ICH FAIRFIELD	CA	ç	94534
44060080	1100/VAC/	2097 & 212	CO JOE DE	4384 ED	INFAIRFIELD	CA	9453	84-9454
44060040 3	3000/VAC/	THOMPSOI	CO JOE DE	4384 ED	INFAIRFIELD	CA	ç	94534
44060030 3	3590/MISC	THOMPSOI	CO JOE DE	4384 ED	INFAIRFIELD	CA	ç	94534
44040120 9	9800/GOVI	UNION PAC	PROPERTY	1400 DC	DU(OMAHA	NE	6817	'9-1640
44060070 2	2000/VAC/	2097 & 212	CO JOE DE	4384 ED	INFAIRFIELD	CA	9453	84-9454
44050130 9	9800/GOVI	CORDELIA		2155 CC	DRI FAIRFIELD	CA	ç	94534
1.8E+08 4	4444/WAR	PHILLIPS C		167 WH	ITE VACAVILLE	CA	ç	95687
1.8E+08 4	4400/MAN	KRUG DYL/		557 EPIC	C S VACAVILLE	CA	ç	95688
44050210	6464/RAN(MA/KUNG I		1222 LA	ND VALLEJO	CA	ę	94591

44040140 4000/VAC/ SHEDDEN **1 WETLANI FAIRFIELD CA** 94534 44060020 1100/VAC/ 2097 & 212 CO JOE DE 4384 EDIN FAIRFIELD CA 94534-9454 44060060 1100/VAC/ 2097 & 212 CO JOE DE 4384 EDINI FAIRFIELD CA 94534-9454 44040110 4000/VAC/ GUYAN ALE 2172 BRID(FAIRFIELD CA 94534 1.8E+08 4000/VAC/ MYERS DIA 173 CURR/ VACAVILLE CA 95687 44040130 9800/GOVISOUTHERN **ONE MARK SAN FRAN(CA** 94101 44040040 9700/TAXA GUYAN ALE 2172 BRID(FAIRFIELD CA 94534 44050220 1100/VAC/ DIAZ EDUA 2761 KAAN FAIRFIELD CA 94534 44060010 1000/SING ELLSWORT 104 COMB: VALLEJO CA 94590 44050240 6400/RAN(MILLHOLLI 4160 SUISI FAIRFIELD CA 94534 44071200 1000/SING BAZ RAUL & 3583 THON FAIRFIELD CA 94534 44071190 1000/SING GUESS HEI 3585 THON FAIRFIELD CA 94534 44040150 4000/VAC/ HUDSON S C/O HOME 4325 CORI FAIRFIELD CA 94534 44050230 1000/SING MILLHOLLI 4160 SUISI FAIRFIELD CA 94534 44050390 9800/GOVI CORDELIA 2155 CORLFAIRFIELD CA 94534 44071210 1000/SING AHMAD JAV 949 RIO GF VACAVILLE CA 95687 1.8E+08 4000/VAC/ FEATHERS 2224 SANT FAIRFIELD CA 94533 5255 PENN FAIRFIELD CA 1.8E+08 4400/MAN HERNDON 94533 44071090 1013/MAN ABREU KAT 3605 RITCH FAIRFIELD CA 94534 44050290 1117/VAC/ PIENOVI R(3602 RITCH FAIRFIELD CA 94534 44050300 9700/TAXA LOCKEFEE 2177 CORL FAIRFIELD CA 94534 44040020 8100/RELI(HUDSON S C/O HOME 4325 CORI FAIRFIELD CA 94534 3587 THON FAIRFIELD CA 44071180 1000/SING STOVER JO 94534 44050420 9800/GOVI FAIRFIELD-1010 CHAEFAIRFIELD CA 94534 1.8E+08 4000/VAC/ CARBAUGH 149 MIDVA VACAVILLE CA 95687 44050180 1000/SING LOCKEFEE 2177 CORL FAIRFIELD CA 94534 44040090 4000/VAC/ GUYAN ALE 2172 BRID(FAIRFIELD CA 94534 44071320 3520/GENI OBRIEN BC 5090 CENT FAIRFIELD CA 94534 44071220 1000/SING LAREN STE 3588 THON FAIRFIELD CA 94534 1.8E+08 4400/MAN TRUDEAU / 140 VINE P VACAVILLE CA 95688 1.8E+08 4000/VAC/ MANALANS 742 HYDR/ VACAVILLE CA 95687 1.8E+08 4400/MAN HAUGE ILE 967 MIMOS VACAVILLE CA 95687 44050190 9700/TAXA LOCKEFEE 2177 CORLFAIRFIELD CA 94534 44050320 9800/GOV| FAIRFIELD-1010 CHAEFAIRFIELD CA 94533 46340100 9800/GOVISOUTHERN **ONE MARK SAN FRAN(CA** 94101 44071170 1000/SING RAWLINGS 3591 THON FAIRFIELD CA 94534 44071030 1012/RUR/ WEBER AD. 3589 RITCH FAIRFIELD CA 94534 44071230 1000/SING GODE ZOL 3592 THON FAIRFIELD CA 94534 44050410 9800/GOV| FAIRFIELD-1010 CHAEFAIRFIELD CA 94585 5241 TAPE: FAIRFIELD CA 46340030 4400/MAN FOLK WOL 94534 44071160 1000/SING BURTON D 3597 THON FAIRFIELD CA 94534

 1.8E+08
 9800/GOVI GREIG ADA
 191 W WAL DIXON
 CA

 44071240
 1000/SING BOUDREAL
 3600 THON FAIRFIELD
 CA

 44071330
 1100/VAC/ PICKER FAI CO AMOS F 150 SOBRA FREMONT
 CA

95620

94534

94536

46340120 4000/VAC/ INTERNATI	4369 CORI FAIRFIELD CA	94534
44071020 1000/SING NICHOLSO	3599 RITCI FAIRFIELD CA	94534
44050400 9800/GOVI FAIRFIELD- CO CITY OF	1000 WEBS FAIRFIELD CA	94533
44071010 1013/MAN LANG HELE	3603 RITCI FAIRFIELD CA	94534
44050170 1012/RUR/LOCKEFEE	2177 CORI FAIRFIELD CA	94534
1.8E+08 3560/GENI STORE SPE C/O STONE	1 ASHLEY VARCADIA WI	54612
1.8E+08 3400/SERVTAKHAR GL	755 HYDRA VACAVILLE CA	95687
44071310 1000/SING BAKER WH	3605 THON FAIRFIELD CA	94534
44071290 1000/SING PAOLI WILI	3607 RITCH FAIRFIELD CA	94534
46340130 3590/MISC INTERNATI	4369 CORI FAIRFIELD CA	94534
46330050 6100/MAR: ANDERSON	111 JENNIF ALAMO CA	94507
44050430 3000/VAC/ NCWPCS NCO CCATT	2000 CORF CANONSBI PA	15317
44050440 1113/RAW MEADOW (1500 WILL CONCORD CA	94520
44072020 1000/SING PIENOVI R(3602 RITCI FAIRFIELD CA	94534
44072010 1000/SING CABALLER	3596 RITCI FAIRFIELD CA	94534
44050160 1100/VAC/ PIENOVI R(3602 RITCI FAIRFIELD CA	94534
44050380 1012/RUR/ PIENOVI R(3602 RITCI FAIRFIELD CA	94534
44071300 1000/SING HOVDE TO	3609 THON FAIRFIELD CA	94534
44050340 3590/MISC GUZMAN R	2480 SALIS FAIRFIELD CA	94534
46340050 5000/AGRI JG SWISS F	240 FOSTE DIXON CA	95620
44050070 3590/MISC GUZMAN R	2480 SALIS FAIRFIELD CA	94534
44180220 1000/SING MONASTEF	560 MOUN FAIRFIELD CA	94534
44050330 3590/MISC GUZMAN R	2480 SALIS FAIRFIELD CA	94534
44080310 1000/SING GRABILL R(3617 RITCI FAIRFIELD CA	94534
44180210 1000/SING CHEEMA S	564 MOUN FAIRFIELD CA	94534
44180260 1000/SING KNR ASSO(108 STONE MARTINEZ CA	94553
44180230 1000/SING GARCIA EL	556 MOUN FAIRFIELD CA	94534
46340110 9800/GOVISOUTHERN	ONE MARK SAN FRAN(CA	94101
1.8E+08 3580/AUTC DOMINGO	730 HYDR/ VACAVILLE CA	95687
44180250 1000/SING ANDRADE	4105 SPRU FAIRFIELD CA	94533
44080320 3000/VAC/ LANE BARE	1879 ROCI FAIRFIELD CA	94534
44080330 2100/IMPR WEBER AD.	3589 RITCI FAIRFIELD CA	94534
44180240 1000/SING JAFFERY AN	552 MOUN FAIRFIELD CA	94534
44180200 1000/SING SCHANTZ [555 MOUN FAIRFIELD CA	94534
44180270 1000/SING MORENO V	4023 SKYH VACAVILLE CA	95688
44180280 1000/SING CARRASCC	4114 SPRU FAIRFIELD CA	94534
44180190 1000/SING COX PATRI	551 MOUN FAIRFIELD CA	94534
44180290 1000/SING TRAN KIMB	4110 SPRU FAIRFIELD CA	94534
44180180 1000/SING MILLARE P	4109 FALL FAIRFIELD CA	94534
44180300 1000/SING REVELO AN	4106 SPRUFAIRFIELD CA	94534
44180310 1000/SING NAMIN OLI	548 MOUN FAIRFIELD CA	94534
44180350 1000/SING ABERILLA /	4113 BOUL FAIRFIELD CA	94534
44180170 1000/SING KNR ASSO(108 STONE MARTINEZ CA	94553
44180340 1000/SING HERRERA /	4109 BOUL FAIRFIELD CA	94534

44180360	1000/SING PROVENC/	4117 BOUL FAIRFIELD	CA
44180160	9800/GOVI FAIRFIELD	1000 WEBS FAIRFIELD	CA
44180330	1000/SING YOUNKIN L	4105 BOUL FAIRFIELD	CA
44180120	1000/SING TRAN PHU(547 MOUN FAIRFIELD	CA
44180320	1000/SING KAUR AMR	544 MOUN FAIRFIELD	CA
44080060	1012/RUR/ RAMIREZ E	3594 RITCI FAIRFIELD	CA
44180130	1191/ Tran ALDAYA AA	4106 FALL FAIRFIELD	CA
44180110	1000/SING SHEPPARD	543 MOUN FAIRFIELD	CA
44180140	1000/SING OAKS GILB	4110 FALL FAIRFIELD	CA
46340060	5000/AGRI DARMAL AI	38 WINFIEI LADERA RA	CA
44180370	1000/SING MERRITT C	4114 BOUL FAIRFIELD	CA
44180100	1000/SING KHATRI SU	4105 CANY FAIRFIELD	CA
44180150	1000/SING COLE CHE	4114 FALL FAIRFIELD	CA
44180380	1000/SING ROBERTS S	4110 BOUL FAIRFIELD	CA
44180400	1000/SING MERANI M/	4102 BOUL FAIRFIELD	CA
44180090	1000/SING SUAISO RC	4109 CANY FAIRFIELD	CA
44080190	1012/RUR/ PAOLI IVAN	3590 RITCH FAIRFIELD	CA
44180390	1000/SING CARREON	4106 BOUL FAIRFIELD	CA
44180080	1000/SING NCL LLC	5055 BUSII FAIRFIELD	CA
44180410	1000/SING WILLIAMS /	540 MOUN FAIRFIELD	CA
44190140	4000/VAC/ BYRD ROD	413 DAWS FAIRFIELD	CA
44172040	1000/SING TOVES KAT	4113 MILL FAIRFIELD	CA
44190070	4000/VAC/ MA/KUNG I	1222 LAND VALLEJO	CA
44180420	1000/SING SMITH SHA	536 MOUN FAIRFIELD	CA
44180030	1000/SING SINGH LAK	4102 CANY FAIRFIELD	CA
44124120	1000/SING HARPER R/	4329 PINE FAIRFIELD	CA
44172030	1000/SING SINGH IND	4109 MILL FAIRFIELD	CA
	1000/SING MEDRANO	4333 PINE FAIRFIELD	CA
44124100	1000/SING SY JAN ANS	4337 PINE FAIRFIELD	CA
44124130	1000/SING SEDIQI MO	568 PINE C FAIRFIELD	CA
44172020	1000/SING MARTINI ST	4105 MILL FAIRFIELD	CA
44124090	1000/SING KALRA MIK	4341 PINE FAIRFIELD	CA
44180070	1000/SING GOMES LIL	4117 CANY FAIRFIELD	CA
		539 MOUN FAIRFIELD	
44110020	2100/IMPR BMEF BRID C/O ALTUS	PO BOX 92 SOUTHLAK	ТХ
44124080	1000/SING LJEPOVIC Z	4345 PINE FAIRFIELD	CA
44124070	1000/SING POBLETE R	4349 PINE FAIRFIELD	CA
44080120	1100/VAC/ HERNANDI	3624 RITCI FAIRFIELD	CA
		726-722 W MOUNTAIN	
		640 LENFE SAN JOSE	
		4353 PINE FAIRFIELD	CA
		88 MOSSBI ORINDA	CA
	9800/GOVI BISHOP DC	1269 GRO\ BENICIA	CA
44180010	1000/SING KAILIKOLE	535 MOUN FAIRFIELD	CA

44124050 1000/SING JIANG TIAN	35 GRANIT SAN CARL(CA	94070
44180060 1000/SING SAINI RITU	4116 CANY FAIRFIELD CA	94534
44124040 1000/SING VILLANUE	2155 NECT SANTA ROS CA	95404
44180050 1000/SING WONG ERI	350 LA PRE MILLBRAE CA	94030
44180040 1000/SING MORRAH C	4108 CANY FAIRFIELD CA	94534
44172050 1000/SING NGUYEN TI	4114 MILL FAIRFIELD CA	94534
44124010 1000/SING LOPEZ ALIF	4373 REDV FAIRFIELD CA	94534
44124030 1000/SING SINGH CH/	4365 REDV FAIRFIELD CA	94534
44124150 1000/SING SINGH IND	560 PINE C FAIRFIELD CA	94534
44124020 1000/SING MACK DW/	4369 REDV FAIRFIELD CA	94534
44123080 1000/SING SINGH AVT	4332 PINE FAIRFIELD CA	94534
44190150 4444/WAR MONTOUR	132 W 8TH NATIONAL CA	91950
44123090 1000/SING DOSANJH /	4336 PINE FAIRFIELD CA	94534
44172060 1000/SING BUI HOANI	4110 MILL FAIRFIELD CA	94534
44123100 1000/SING SPARKS G/	4340 PINE FAIRFIELD CA	94534
44173070 1000/SING YOUNG TIN	4101 CEDAFAIRFIELD CA	94534
44172080 1000/SING KERR SCO	4102 MILL FAIRFIELD CA	94534
44172160 1000/SING COFRESI N	4121 SHAE FAIRFIELD CA	94534
44123110 1000/SING PAGUIO FR	4344 PINE FAIRFIELD CA	94534
44124160 1000/SING BANE MEL/	556 PINE C FAIRFIELD CA	94534
44110040 9700/TAXA THE RANCI C	O THE HE 2000 CRO\ SAN RAMO CA	94583
44173060 1000/SING THOMAS B	4105 CED4 FAIRFIELD CA	94534
44123120 1000/SING G F M PROF	360 LA PRE MILLBRAE CA	94030
44172070 1000/SING TRUONG C	4106 MILL FAIRFIELD CA	94534
44173050 1000/SING PEREZ RICI	4109 CED4 FAIRFIELD CA	94534
44123070 1000/SING MEDINA R4	2267 PALM FAIRFIELD CA	94534
44123130 1000/SING VELAZQUE	4352 PINE FAIRFIELD CA	94534
44172150 1000/SING KENERY RI	4117 SHAE FAIRFIELD CA	94534
44172090 1000/SING LEE HANN/ C	/O RI SOC 23883 GRA ALDIE VA	20105
44123060 1000/SING DHALIWAL	4440 MEAL FAIRFIELD CA	94534
44173040 1000/SING ELENES CA	4113 CED/FAIRFIELD CA	94533
44123140 1000/SING GALANG R/	4356 PINE FAIRFIELD CA	94534
44124170 1000/SING ISLAS GUA	552 PINE C FAIRFIELD CA	94534
44172170 1000/SING COSSE CH	4130 SHAE FAIRFIELD CA	94534
44123050 1000/SING NICOLL DA	1826 FILBE SAN FRAN(CA	94123
44173030 1000/SING MENDEZ R	4117 CEDAFAIRFIELD CA	94534
44173020 1000/SING KAUR KAR4	4121 CEDAFAIRFIELD CA	94534
44080160 1113/RAW MEADOW (1500 WILL CONCORD CA	94520
44123040 1000/SING GONZALES	4313 TRINI FAIRFIELD CA	94534
44121160 1000/SING SHEDDEN	1 WETLANI FAIRFIELD CA	94534
44172100 1000/SING INVITATION	1717 MAIN DALLAS TX	75201-7657
44172140 1000/SING BONIFACIC	4113 SHAE FAIRFIELD CA	94534
44121130 1000/SING KENNEDY J	4362 REDV FAIRFIELD CA	94534
44121150 1000/SING WANG YUV	4370 REDV FAIRFIELD CA	94534

94534

94534

94534

94520

94534

94534

94534

94534

94534

94534

94010

94534

94533

94534

94534

94534

94534

94030

95670

92677

94534

94534

94534

94534

94534

94534

94534

94534

94534

94534

95695

92018

94534

94534

94534

94534

32927

94534

94583

95678

94534

94534

94534

94534

FL

44123030 1000/SING CASTANED 4309 TRINI FAIRFIELD CA 44080130 1012/RUR/ HERNANDI 3624 RITCH FAIRFIELD CA 44121140 1000/SING GONZALEZ 4366 REDV FAIRFIELD CA 44080170 1113/RAW MEADOW (1500 WILL(CONCORD CA 44124180 1000/SING DEOL SUKI 4422 MEAE FAIRFIELD CA 44123020 1000/SING BLANCO RI 4305 TRINI FAIRFIELD CA 44172180 1000/SING BADGER M 4126 SHAE FAIRFIELD CA 44173010 1000/SING TOTH LIND 4125 CEDA FAIRFIELD CA 44172130 1000/SING PINNOCK (4109 SHAE FAIRFIELD CA 44123010 1000/SING GAMBOA H 4301 TRINI FAIRFIELD CA 44080080 3520/GENI CALIF TEAC 1705 MUR(BURLINGA CA 44171150 1000/SING CARRINGT **527 MOUN FAIRFIELD CA** 44080180 9700/TAXA FAIRFIELD 1000 WEBS FAIRFIELD CA 4105 SHAC FAIRFIELD CA 44172120 1000/SING ROBINSON 44171160 1000/SING JOHNSTON 4102 CEDA FAIRFIELD CA 44122010 1000/SING SCHROCK 4326 TRINI FAIRFIELD CA 44121120 1000/SING MUGABO V 4459 ROLL FAIRFIELD CA 44124190 1000/SING YU CAN FE 1119 LAND MILLBRAE CA 44080390 4443/LIGH HAL CALIF(10600 WHI RANCHO C CA 44080230 4443/LIGH WILMINGT(30011 IVY (LAGUNA N CA 44172110 1000/SING HOLANDEZ **520 MOUN FAIRFIELD CA** 44171170 1000/SING LEWIS JAM 4106 CEDA FAIRFIELD CA 44121090 1000/SING RIVERA AN 4471 ROLL FAIRFIELD CA 44172190 1000/SING SIMS ALFRI 4122 SHAE FAIRFIELD CA 44122020 1000/SING TATLONGH 4322 TRINI FAIRFIELD CA 44121110 1000/SING HOBBS MIC 4463 ROLL FAIRFIELD CA 44121100 1000/SING YAP FRANC 4467 ROLL FAIRFIELD CA 44171180 1000/SING SY WILLIAM 4110 CEDA FAIRFIELD CA 44080140 4000/VAC/ JOHAL MOI 3256 SOUT FAIRFIELD CA 44122030 1000/SING FANNAN C 4318 TRINI FAIRFIELD CA 44080350 4443/LIGH FAIRFIELD 250 W MAII WOODLAN CA 1.48E+08 3570/SHOI WATT/FAIR PO BOX 84 CARLSBAD CA 44121080 1000/SING ABDELNAB 4475 ROLL FAIRFIELD CA 44134010 1000/SING JOHNSON 540 PINE CFAIRFIELD CA 44122040 1000/SING SHEPPARD 4314 TRINI FAIRFIELD CA 44171190 1000/SING DASALLA F 4114 CEDA FAIRFIELD CA 44171140 1000/SING OREJANA B 6834 SOAF COCOA 44172200 1000/SING KAUR JASP 4118 SHAE FAIRFIELD CA 44122050 1000/SING MERTES RC **5 CAROUSI SAN RAMO CA** 44171200 1000/SING THE RANCI C/O ALLIEI 990 RESER ROSEVILLE CA 44171130 1000/SING CALILAN M 4105 CEDA FAIRFIELD CA 44135070 1000/SING ADDANKI N 4323 PINE FAIRFIELD CA 44122060 1000/SING SEASTRES 4306 TRINI FAIRFIELD CA 44190020 8100/RELI(FAMILY BIB 720 LINK R FAIRFIELD CA

44171210	1000/SING HUNTER M	4120 CEDA FAIRFIELD C	A 94534
44135060	1000/SING ARNOLD M	4319 PINE FAIRFIELD C	A 94534
44122070	1000/SING PEREZ STE	4302 TRINI FAIRFIELD C	A 94534
44172210	1000/SING BISTA ALIZ/	4114 SHAE FAIRFIELD C	A 94534
44171120	1000/SING GOMEZ ELI	4109 CEDA FAIRFIELD C	A 94534
44171110	1000/SING SEEREITER	4113 CEDA FAIRFIELD C	A 94534
44135050	1000/SING TAYLOR RC	4315 PINE FAIRFIELD C	A 94534
1.48E+08	3570/SHOI LONGS DR C/O ATLUS	S PO BOX 16 COCKEYSV M	ID 21030
44171220	1000/SING SHAHIN AS	4124 CEDA FAIRFIELD C	A 94503
44080370	4443/LIGH FAIRFIELD	250 W MAII WOODLAN C	A 95695
44135040	1000/SING CAI ZHUOF	4311 PINE FAIRFIELD C	A 94534
44121070	1000/SING PAULETICH	4479 ROLL FAIRFIELD C	A 94534
44080150	4000/VAC/ JOHAL MOI	3256 SOUT FAIRFIELD C	A 94534
44172220	1000/SING CANTON B	4110 SHAE FAIRFIELD C	A 94534
44121010	1000/SING GARCIA CA	4460 ROLL FAIRFIELD C	A 94534
44135030	1000/SING WILFORD F	4307 PINE FAIRFIELD C	A 94534
44134020	1000/SING HAFFNER S	4330 PINE FAIRFIELD C	A 94534
44121020	1000/SING MEZA PATF	4464 ROLL FAIRFIELD C	A 94534
44135020	1000/SING THEPKAYS	4303 PINE FAIRFIELD C	A 94534
44172230	1000/SING VILLANUEV	4106 SHAE FAIRFIELD C	A 94534
44080200	4400/MAN FOLK DIETE	7088 PLEA: VACAVILLE C	A 95688-9010
44080360	4443/LIGH FAIRFIELD	250 W MAII WOODLAN C	A 95695
44121030	1000/SING CHU YEE TI	693 WINDS BENICIA C	A 94510
44135010	9700/TAXA THE RANCI CO WESTE	2300 CLAY CONCORD C	A 94520-2166
44080220	4443/LIGH WAGNER L	PO BOX 10 WINTERS C	A 95694
44172240	1000/SING BERARDI F	4102 SHAE FAIRFIELD C	A 94534
44171100	1000/SING ABEL ROBE	4117 CEDA FAIRFIELD C	A 94534
44121060	1000/SING BRINKMAN	4480 ROLL FAIRFIELD C	A 94534
44121040	1000/SING DOOST ABI	4472 ROLL FAIRFIELD C	A 94534
44171090	1000/SING BERG LARF	4121 CEDA FAIRFIELD C	A 94534
44121050	1000/SING WANG WEI	17130 VAN RIVERSIDE C	A 92504
44080240	4400/MAN NEW DEAL	180 GROBI FAIRFIELD C	A 94534
44131220	1000/SING LI JOSHUA	2158 CAPITSAN JOSE C	A 95132
44134030	1000/SING SINGH NIR	4326 PINE FAIRFIELD C	A 94534
44080210	4000/VAC/ FOLK DIETI	6748 HILLS VACAVILLE C	A 95688-9765
44080340	9700/TAXA FAIRFIELD	250 W MAII WOODLAN C	A 95695
44131210	1000/SING STUBBLEFI	4451 MEAE FAIRFIELD C	A 94534
44171010	1000/SING XIE LUCY	PO BOX 63 VALLEJO C	A 94591
44134040	1000/SING MITCHELL	4322 PINE FAIRFIELD C	A 94534
44131200	1000/SING JHAND SAM	4447 MEAE FAIRFIELD C	A 94534
44171020	1000/SING NIJJAR MAN	4106 CEDA FAIRFIELD C	A 94533
44134050	1000/SING DEVERA M/	4318 PINE FAIRFIELD C	A 94534
44131190	1000/SING LIAO HARR	4306 PINE FAIRFIELD C	A 94534
44171030	1000/SING BONIFACIC	4110 CEDA FAIRFIELD C	A 94533

44134060 1000/SING SINGH RAJ'	4314 PINE FAIRFIELD CA	94534
44134190 1000/SING NINO GEOI	1347 SWAI VALLEJO CA	94591
44131180 1000/SING CARRILLO	4439 MEAL FAIRFIELD CA	94534
44171040 1000/SING MERTES RC	5 CAROUSI SAN RAMO CA	94583
44134070 1000/SING SHARQAW	4310 PINE FAIRFIELD CA	94534
44131170 1000/SING SLOPER TIF	4435 MEAL FAIRFIELD CA	94534
44134080 1000/SING LIAO HARR	4306 PINE FAIRFIELD CA	94534
44131160 1000/SING HERNANDI	4431 MEAL FAIRFIELD CA	94534
44171050 1000/SING GALLEGOS	4118 CEDA FAIRFIELD CA	94534
44171080 1000/SING WARBINGT	4130 CEDAFAIRFIELD CA	94534
44134090 1000/SING GRINDLE L	4302 PINE FAIRFIELD CA	94534
44134180 1000/SING DELEON LI	4325 SPRILFAIRFIELD CA	94534
44090100 9800/GOV FAIRFIELD	1000 WEB: FAIRFIELD CA	94533
44090340 3000/VAC/ KDCM INC C/O LEWIS	128 E BEAC WATSONVI CA	95076
44080290 3560/GENI 101 GROBI	101 GROBI FAIRFIELD CA	94534
44134100 1000/SING THINDH JA	510 E MEAI FAIRFIELD CA	94534
44090110 4000/VAC/ YELTON PF	PO BOX 23 VACAVILLE CA	95696-2360
44131150 1000/SING SHANKAR {	531 MEAD(FAIRFIELD CA	94534
44134170 1000/SING SMITH SCC	4321 SPRINFAIRFIELD CA	94534
44190160 9700/TAXA RANCH OV	500 MERCI VACAVILLE CA	95688
44171060 1000/SING PIERLEONI	4122 CEDA FAIRFIELD CA	94534
44134160 1000/SING EISSA ESS/	4317 SPRILFAIRFIELD CA	94534
44090080 9700/TAXA YELTON PF	PO BOX 23 VACAVILLE CA	95696-2360
44080280 3000/VAC/ 101 GROBI	101 GROBI FAIRFIELD CA	94534
44133010 1000/SING TAN ALEX E	509 MEAD(FAIRFIELD CA	94534
44134150 1000/SING ROCHA IRE	4313 SPRINFAIRFIELD CA	94534
44090090 9800/GOV FAIRFIELD	1000 WEBS FAIRFIELD CA	94533
44134140 1000/SING KUMARI SC	4309 SPRILFAIRFIELD CA	94534
44133020 1000/SING PRASAD UI	4448 MEAL FAIRFIELD CA	94534
44131140 1000/SING WINDEMU	527 MEAD(FAIRFIELD CA	94534
44134130 1000/SING CALLOWA)	4305 SPRILFAIRFIELD CA	94534
44171070 1000/SING STONEBRA	4126 CEDA FAIRFIELD CA	94534
44133030 1000/SING THOMPSOI	4444 MEAL FAIRFIELD CA	94534
44134120 1000/SING ARIAS ELVI	4301 SPRINFAIRFIELD CA	94534-6708
44134110 1000/SING ANG EDUA	506 EAST N FAIRFIELD CA	94534
44110030 9700/TAXA THE RANCI CO THE HE	2000 CRO\ SAN RAMO CA	94583
44133040 1000/SING KHAIRA AM	4440 MEAL FAIRFIELD CA	94534
44110010 9700/TAXA THE RANCI CO WESTE	6658 OWEI PLEASANT(CA	94588
44080250 4000/VAC/ PACIFIC O(4341 PINE FAIRFIELD CA	94534
44090070 4000/VAC/ YELTON PF	PO BOX 23 VACAVILLE CA	95696-2360
44133050 1000/SING BENKO KAT	4436 MEAE FAIRFIELD CA	94534
44131130 1000/SING ESTRELLA (523 MEAD(FAIRFIELD CA	94534
44132010 1000/SING SUMMAN E	4330 SPRITFAIRFIELD CA	94534
44133120 1000/SING KAUR KULV	505 E MEAI FAIRFIELD CA	94534

44132020 1000/SING ANDRADA.	4326 SPRINFAIRFIELD CA	94534
44133060 1000/SING SHARMA M	1031 NORTANAHEIM CA	92801
44201020 1000/SING INDARA LE	496 MOUN FAIRFIELD CA	94534
44133110 1000/SING BINNING J/	4401 MEAL FAIRFIELD CA	94534
44132030 1000/SING CHANCO V	4322 SPRINFAIRFIELD CA	94534
44090060 9700/TAXA YELTON PF	PO BOX 23 VACAVILLE CA	95696-2360
44132040 1000/SING GARCIA JAI	4318 SPRINFAIRFIELD CA	94534
44133100 1000/SING RILLERA RI	4405 MEAL FAIRFIELD CA	94534
44090050 9700/TAXA YELTON PF	PO BOX 23 VACAVILLE CA	95696-2360
44131120 1000/SING ANDRADE	519 MEAD(FAIRFIELD CA	94534
44080260 4400/MAN NICHOLAS	1004 WOO LAFAYETTE CA	94549
44132050 1000/SING CHEN RUC	79 HARRIN SAN FRAN(CA	94112
44080270 4000/VAC/ CASTRO UI	2538 CART FAIRFIELD CA	94533
44090120 3000/VAC/ FCO CONC	PO BOX 52 VALLEJO CA	94591
44133090 1000/SING CAMPBELL	4409 MEAL FAIRFIELD CA	94534
44132060 1000/SING JETHI INDE	4310 SPRINFAIRFIELD CA	94534
44132070 1000/SING CAEMARE I	4306 SPRINFAIRFIELD CA	94534
44201030 1000/SING BACA SHEI	412 LIMERI PINOLE CA	94564
44133080 1000/SING RANDOLPF	4413 MEAL FAIRFIELD CA	94534
44132080 1000/SING ABELEDA P	4302 SPRINFAIRFIELD CA	94534
44131110 1000/SING RUMBAOA	515 MEAD(FAIRFIELD CA	94534
44131100 1000/SING NGUYEN A	3112 WATE FAIRFIELD CA	94534
44132090 1000/SING SINGH SUK	502 E MEAI FAIRFIELD CA	94534
44133070 1000/SING SHARMA D	PO BOX 12 AVISO CA	95002
44090040 4000/VAC/ YELTON PF	PO BOX 23 VACAVILLE CA	95696-2360
44150150 9700/TAXA FAIRFIELD CO EDE	NB 153 SECOLOS ALTOS CA	94022
44131010 1000/SING PASION NI	501 EAST N FAIRFIELD CA	94534
44201010 1000/SING JOHAL GUF	498 MOUN FAIRFIELD CA	94534-6759
44090250 4000/VAC/ JOHAL MOI	3256 SOUT FAIRFIELD CA	94534
44201040 1000/SING VAN NAM (488 MOUN FAIRFIELD CA	94534
44131020 1000/SING IBARRA LAI	4402 MEAL FAIRFIELD CA	94534
1.48E+08 3570/SHOI ACI REAL E CO ALBE	ER1250 E PARK BOISE ID	83706
44090260 4000/VAC/ JOHAL MOI	3256 SOUT FAIRFIELD CA	94534
44090270 4000/VAC/ JOHAL MOI	3256 SOUT FAIRFIELD CA	94534
44131030 1000/SING ABRERA CE	4406 MEAL FAIRFIELD CA	94534
44150140 1000/SING BAUTISTA (477 STARW FAIRFIELD CA	94534
44131040 1000/SING CHEN RUO	79 HARRIN SAN FRAN(CA	94112
44201050 1000/SING GURION-JL	484 MOUN FAIRFIELD CA	94534
1.48E+08 9800/GOVI FAIRFIELD	1000 WEB! FAIRFIELD CA	94533
44090280 4000/VAC/ JOHAL MOI	3256 SOUT FAIRFIELD CA	94534
44131090 1000/SING LOOMBA V	507 MEAD(FAIRFIELD CA	94534
44090290 4000/VAC/ JOHAL MOI	3256 SOUT FAIRFIELD CA	94534
44202200 1000/SING PERALTA M	1922 DAWI FAIRFIELD CA	94534
44131050 1000/SING DEOL HARI	4422 MEAE FAIRFIELD CA	94534

44150020 9700/TAXA FAIRFIELD	819 SECONFAIRFIELD CA	94533
44150130 1000/SING JACKSON F	481 STARW FAIRFIELD CA	94534
44150010 9700/TAXA FAIRFIELD CO EDENB	153 SECOLOS ALTOS CA	94022
44090130 4000/VAC/ BOGGSCO	3941 PARK EL DORAD(CA	95762
44131060 1000/SING WILLIAMS /	4418 MEAL FAIRFIELD CA	94534
44201080 1000/SING MANN RUS	478 MOUN FAIRFIELD CA	94534
44202190 1000/SING LOPEZ DAV	475 MOUN FAIRFIELD CA	94534
44131080 1000/SING DHALIWAL	503 MEAD(FAIRFIELD CA	94533
44201060 1000/SING GAMMAD J	482 MOUN FAIRFIELD CA	94534
44202170 1000/SING ANDERSOF	350 MITCH BOULDER (CA	95006
44131070 1000/SING DEOL SUKI	4422 MEAL FAIRFIELD CA	94534
44202160 1000/SING VELASCO I	4215 VIRGI FAIRFIELD CA	94534
44201090 1000/SING SORIANO F	474 MOUN FAIRFIELD CA	94534
44150120 1000/SING SINGH KAN	485 STARW FAIRFIELD CA	94534
44202180 1000/SING MYINT MAL	10 PETERS WALNUT C CA	94595
44140290 4400/MAN KALINK PR	6501 LIGGI OAKLAND CA	94611-3201
44140050 8100/RELI(DEANG MA	352 SKYLIN VALLEJO CA	94591
44150110 1000/SING URQUHAR ⁻	489 STARW FAIRFIELD CA	94534
-	PO BOX 54 VACAVILLE CA	95696
44201100 1000/SING ENCARNA(470 MOUN FAIRFIELD CA	94533
44150100 1000/SING REES ALAN	493 STARW FAIRFIELD CA	94534
44090240 3000/VAC/ LAM SAMM C/O SAMM	4111 ROW FAIRFIELD CA	94533
44090010 3560/GENI PEARSON I CO ROY PE	4167 OAKV FAIRFIELD CA	94534
44090230 3000/VAC/ LAM SAMM C/O SAMM	4111 ROW FAIRFIELD CA	94533
44150090 1000/SING GILL JASPR	497 STARW FAIRFIELD CA	94534
44202150 1000/SING HASBANI S	4214 VIRGI FAIRFIELD CA	94534
44150030 9700/TAXA FAIRFIELD	819 SECONFAIRFIELD CA	94533
44150080 1000/SING MORALES \	501 STARW FAIRFIELD CA	94534
44140060 8100/RELI(DEANG MA	352 SKYLIN VALLEJO CA	94591
44201110 1000/SING ZUPANCIC	466 MOUN FAIRFIELD CA	94534
44090140 3000/VAC/ DIAZ MAX & CO MAXIST	1125 MISS FAIRFIELD CA	94533
44201070 1000/SING MAGLEBY N	480 MOUN FAIRFIELD CA	94534
44150050 1000/SING BENGSTON	510 STARW FAIRFIELD CA	94534
44150070 1000/SING DEHARO LI	505 STARW FAIRFIELD CA	94534
44202140 1000/SING BELANDRE	4210 VIRGI FAIRFIELD CA	94534
44150040 9700/TAXA FAIRFIELD CO EDENB	153 SECOLOS ALTOS CA	94022
44202130 1000/SING KNIGHT RC	3256 BALM FAIRFIELD CA	94534
44202120 1000/SING WILLSON J	4202 VIRGI FAIRFIELD CA	94534
44201120 1000/SING WELLS DIA	462 MOUN FAIRFIELD CA	94534
	514 STARW FAIRFIELD CA	94534
44150060 1000/SING MANUEL JII	509 STARW FAIRFIELD CA	94534
44090220 3000/VAC/ LAM SAMM C/O SAMM	4111 ROW FAIRFIELD CA	94533
	1000 WEBS FAIRFIELD CA	94533
	6359 AUBL CITRUS HE CA	95621

44202110 1000/SING LOTT REGIN	459 MOUN FAIRFIELD	CA	94534
44160200 1000/SING SUGUITAN	513 STARW FAIRFIELD	CA	94533
44160030 1000/SING DELEON M	518 STARW FAIRFIELD	CA	94534
1.49E+08 9800/GOV FAIRFIELD	1000 WEBS FAIRFIELD	CA	94533
44160190 1000/SING CANONES	517 STARW FAIRFIELD	CA	94534
44160040 1000/SING BERTUMEN	2800 CARN SAN BRUN	CA	94066
44090200 3000/VAC/ ST TIMOTH' C/O MIKE A	4593 CENT FAIRFIELD	CA	94534
44202100 1000/SING COIT CARL	455 MOUN FAIRFIELD	CA	94534
44090150 3560/GENI VACSO DE'	50 CRESTV ORINDA	CA	94563
44160180 1000/SING WANG YICI	5023 JACK' HOUSTON	ТХ	77096
44090210 3000/VAC/ DUTRA JES	15501 SAN RICHMONE	CA	94806
44160050 1000/SING RALSTON F	526 STARW FAIRFIELD	CA	94534
44160170 1000/SING CARTER LIS	525 STARW FAIRFIELD	CA	94534
44090160 3800/HOTE CENTRAL V	2265 LOME SAN FRANC	CA	94123
44140090 3520/GENI RYPINSKI E	818 JACKS(NAPA	CA	94559
44160160 1000/SING MISAJON D	529 STARW FAIRFIELD	CA	94534
44160060 1000/SING SINGH DEE	530 STARW FAIRFIELD	CA	94534
44090170 3000/VAC/ ATT PROPE	4715 AUTU FAIRFIELD	CA	94534
44160070 1000/SING TRAN KIM &	534 STARW FAIRFIELD	CA	94534
44140100 3570/SHOI MILLER JOF CO JHL CO	194 CAMIN NAPA	CA	94558
44160080 1000/SING LYAUTEY JA	538 STARW FAIRFIELD	CA	94534
44090190 8100/RELI(ST TIMOTH' C/O MIKE A	4593 CENT FAIRFIELD	CA	94534
44090180 3000/VAC/ ST TIMOTH C/O MIKE A	4593 CENT FAIRFIELD	CA	94534
44160150 1000/SING BLAKE-HAF	533 STARW FAIRFIELD	CA	94534
44190170 9700/TAXA RANCH OV	500 MERCI VACAVILLE	CA	95688
44160090 9700/TAXA FAIRFIELD	819 SECON FAIRFIELD	CA	94533
44160140 1000/SING SIMON MEI	537 STARW FAIRFIELD	CA	94534
44160210 9700/TAXA FAIRFIELD CO EDENB	153 SECONLOS ALTOS	CA	94022
44090320 3000/VAC/ PATEL PAR	44413 SEM FREMONT	CA	94539
44140110 3800/HOTE HANSABEN	458 33RD / SAN FRANC	CA	94121
44160010 9700/TAXA FAIRFIELD	819 SECON FAIRFIELD	CA	94533
44160130 1000/SING BARN JASV	541 STARW FAIRFIELD	CA	94534
44090350 3000/VAC/ DETRICK KI C/O M LEW	128 E BEAC WATSONVI	CA	95076
44140140 3550/REST TREWN RA'	5605 GUTH DAVIS	CA	95618
44090480 3560/GENI B&L PROPE	4630 WEST FAIRFIELD	CA	94534
44090360 3000/VAC/ ELITE RE H	2190 MERI CONCORD	CA	94520
44090310 3800/HOTE PARIJAT FA	445 HOTEL SAN DIEGO	CA	92108
44090330 3000/VAC/ RANDHAW	4085 SIERF FAIRFIELD	CA	94534
1.49E+08 9800/GOV FAIRFIELD	1000 WEBS FAIRFIELD	CA	94533
44202210 9700/TAXA RANCH OV	500 MERCI VACAVILLE	CA	95688
44090370 3000/VAC/ RANDHAW	4085 SIERF FAIRFIELD	CA	94534
44090300 3560/GENI BAY VALLE' CO REAL E	1131 BELM VALLEJO	CA	94591

2000 HIGH LOUISVILLI KY

40245

40245

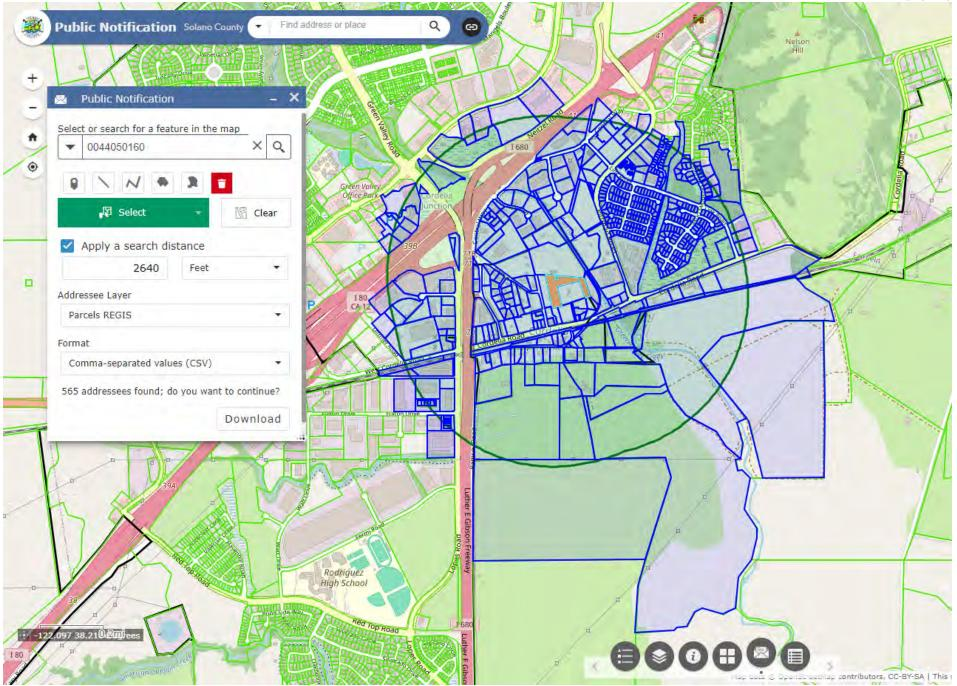
1.49E+08 3800/HOTI DRE CACO

1.49E+08 3800/HOTI DRE CACO CO SHULTI 2000 HIGH LOUISEVILI KY

44090470 3560/GENI FRASER GA	29 WILLOT FAIRFIELD CA	94534
1.49E+08 3000/VAC/ KAISER FOI ATTN TA	X A ONE KAISE OAKLAND CA	94612
1.49E+08 9800/GOV PARTNERS	4665 BUSII FAIRFIELD CA	94534
44090380 3000/VAC/ RANDHAW	4085 SIERF FAIRFIELD CA	94534
44080400 9800/GOVI PACIFIC G/ ATTN TA	X E PO BOX 70 SAN FRAN(CA	94120-7054
44080040 9700/TAXA VIJ RAKESH	5323 LAUR FAIRFIELD CA	94534
44080410 3000/VAC/ VIJ RAKESH	5323 LAUR FAIRFIELD CA	94534
44080420 3520/GENI VIJ RAKESH	5323 LAUR FAIRFIELD CA	94534
1.48E+08 3560/GENIWATT/FAIR	PO BOX 84 CARLSBAD CA	92018
1.8E+08 3580/AUTC BOSWORTI	500 CHRIS VALLEJO CA	94589
1.8E+08 9999/NEW CLARK ALE	1881 BARB FAIRFIELD CA	94534
No GIS Prin /		
No GIS Prin /		
No GIS Prin/		
No GIS Prin/		
No GIS Prin /		
No GIS Prin /		
No GIS Prin/		
No GIS Prin /		
No GIS Prin/		
44090440 3000/VAC/ CHAUHAN	10939 WIB BAKERSFIE CA	93313
44140300 3000/VAC/ MEADOW (1500 WILL(CONCORD CA	94520
No GIS Prin /		
No GIS Prin /		
No GIS Prin /		

No GIS Prin/

Attachment I File #PC 24-014



DEPARTMENT OF RESOURCE MANAGEMENT



Planning Services Division

NOTICE OF PUBLIC HEARING (Planning Commission)

NOTICE IS HEREBY GIVEN that the Solano County Planning Commission will hold a PUBLIC HEARING to consider Use Permit Application No: U-24-02 of Centerline LLC, an agent of New Cingular Wireless, to replace antennas, electrical equipment and reduce the height of an existing monopole from 20 feet 11 inches to 20 feet. The site is located at 3600 Ritchie Road, bordering the City of Fairfield in the Rural Residential (RR 2.5) zone. The project is exempt from the California Environmental Quality Act (CEQA) pursuant to CEQA Guidelines Sections 15301 and 15303. (Project Planner: Abigail Pipkin, 707-784-6765)

The hearing will be held on **Thursday, June 6, 2024, at 7:00 p.m.** in the Board of Supervisors Chambers, County Administration Center, 1st Floor, 675 Texas Street, Fairfield, California. Staff reports and associated materials will be available to the public approximately one week prior to the meeting at <u>www.solanocounty.com</u> under Departments; Resource Management; Boards, Commissions & Special Districts; Solano County Planning Commission.

The County of Solano does not discriminate against persons with disabilities. If you wish to participate in this meeting and you will require assistance in order to do so, please contact the Department of Resource Management at 707-784-6765 at least 24 hours in advance of the event to make reasonable arrangements to ensure accessibility to this meeting.

PUBLIC COMMENTS:

<u>In-Person</u>: You may attend the public hearing at the time and location listed above and provide comments during the public speaking period. <u>Phone</u>: You may provide comments verbally from your phone by dialing **1-415-655-0001** and entering **Access Code 2632 666 6680**. Once entered in the meeting, you will be able to hear the meeting and will be called upon to speak during the public speaking period. <u>Email/Mail</u>: Written comments can be emailed to <u>PlanningCommission@SolanoCounty.com</u> or mailed to Resource Management, Planning Commission, 675 Texas Street, Suite 5500, Fairfield, CA 94533 and must be received by 10:00 a.m. the day of the meeting. Copies of written comments received will be provided to the Planning Commission and will become a part of the official record but will not be read aloud at the meeting.

If you challenge the proposed consideration in court, you may be limited to raising only those issues you or someone else raised at the public hearing described in this notice, or in written correspondence delivered to the Planning Commission at, or prior to, the public hearing.

Daily Republic - legal ad/one time - Wednesday, May 22, 2024